

Situation Report

То:	State Disaster Co-ordination Centre	From: Brisbane District Disaster Co- ordination Unit
CC:		9
		<u> </u>

Date	Time	Sitrep No.
20 Jan 2011	15:00	33

	SITUATION OVERVIEW
. Weather	e e e e e e e e e e e e e e e e e e e

Forecast for the rest of Thursday

A shower or two and a possible thunderstorm. Light to moderate E to SE winds.

Precis:

A shower or two, possible storm

Forecast for Friday

A few showers. Moderate SE winds.

Precis:

A few showers

City:



Min 21

Max 28 Bayside:

Min 21

Max 27

2. Damage assessment Overview (Include brief Summary of effects)

Nil to report	beyond	previous	SITREE

3. Media Issues

(Include brief details of any media related issues)

Version – 1.01a 11/01/2011						
Nil						
•	REGION	AL REPORTS				
4. Summary Of Past 24 Hours By DDMG / LDMG / Region (Include brief details of operations; visits, etc)						
Brisbane DDC has stood	down effective 12 mid	day today				
Meat and seafood cleara Brisbane LDMG is current area. This conclusion of the and associated handeling	tly progressing the clearar his process is being delay	nce of bulk meat and seafood storages within the Rocklea red due to the quantities of spoiled material to be moved				
	ns For Next 24/48 Hou 48 hours. Anticipated res	ars source requirements, including food re-supply)				
Nil to report post p	revious SITREP					
Si SE SE SENIO						
	And the state of t					
	9					
6. Response	FACTS AN	ND STATISTICS				
SES Tasks:	Received:	Completed:				
S Numbers						
Local:	er .					
Deployed:						
Staff Deployed						
EMQ:		947				
QFRS:						
G 1884 / 240 1 3 24	QAS:					
Resources Available:	Resources Available:					
Problems Encountered:						
SOCIAL 7. Population						
Deceased:						
Injured:						
- Hard		<i>*</i>				

Version - 1.01a 11/01/2011	
Missing:	
L	
8. Evacuations	·
Evacuation Centres	
Activated:	
24 Martinana managarans	
Numbers Registered at	
Centres:	
Numbers Staying in	
Centres:	
Origin:	
9 Community Recove	ery Centres
	*
Locations:	
•	×.
	5
Opening hours:	
Numbers Utilising	
Centre:	
Issues	
	·
0. Health	
Public Health:	¥.
Mental Health:	
	, The state of the
INFRASTRUCTU	RE
25 E	
11. Transport	osed include estimated time of eneminal
(ii roads, airsirips etc ci	osed, include estimated time of opening)
Aviation:	Nil to report post previous SITREP

Version - 1.01a 11/01/2011	
Rail:	Nil to report post previous SITREP
Road:	Nil to report post previous SITREP
riodd.	INIT to report post previous STITIES
Marine:	Nil to report post previous SITREP
	a
011	
Other:	
12. Structures	
mes and Streets:	
ouncil:	
Government Offices:	
Schools:	
Hospitals:	
Dams:	·
13. Services Communications (If communications out, Telephone Network:	include estimated time of reconnection)
Mobile Telephone Network:	
adio (2-way):	
Broadcast Radio / TV:	
Power (If power out, include es	timated time of reconnection)
Mains power:	Nil to report post previous SITREP
Auxiliary power:	
Public Transport	
÷	
Water	
	,
Sewerage	

Version - 1.01a 11	1/01/201	1				·			1
ECONOMIC									
14. INDUSTRY	(R	5
Sector:				,					
Sector:				1111-					
Finance:									
ENVIRONM				æ	×		*		
Not known	yet.						WP		
LOCAL ARR	House	es still	BRIS	still H	(for Pro	emiers Re	Houses	Businesses	Towns cut
	inund	ated	inund	ated e	vacuated	evacuated	affected	affected	off (isolated)
(A)									
Please add towns as req.								-	
_	P.				not cu	mulative)	•1		
Changes to Conf	lacts:				142	Ð			
	1913				#U. II. 44. 34	-			
Author: Date: Time: A/Insp G BOSLEY 20/1/11 15:00hrs		Sign off: AC Peter Martin		Date: 20/1/11	Time: 15:00hrs				
Signature			Signat	ure			20000 200 5		
					DRAFT	ONLY			19. 1987



DDMG Recovery Situation Report

To:	State Disaster Co-ordination Centre	From:	Brisbane DDC	
CC:	• =*			
	9			

Date	Time	Sitrep No.
21/1/2011	16:00	34

SITUATION OVERVIEW

1. Damage assessment Overview

(Include brief summary of key points)

BRISBANE LDCC advises that they are yet to transition to recovery, with an estimated transition date being Tuesday 25/1/2011

Flood Information Centre (FIC) has confirmed the actual height reached at today's high tide (1.75m AHD as compared to 1.55m AHD of yesterday). Extensive patrols were conducted of FIC mapping nominated and historically listed areas subjected to flooding by king tides. FINDINGS: Minimal water entered the roadway as a result of the king tide. There was no property damage to residential, business and/or Council assets. Doorkocks of potentially affected areas carried out and staff from RBH advised to move vehicles as a precautionary measure.

2. Significant Issues Summary

(Include those significant issues of interest to the QPS, Queensland Government and/or with potential for media interest)

Clearance of meat from Rocklea Markets – Progress is continuing with the clearance of meat products from failed or inundated refrigeration units within and surrounding the Rocklea Markets. Advice from LDCC is that all removal tasks have been completed. Work is currently progressing on de-contamination of refrigeration units with subsequent structural assessments to be completed.

Sub-terrainian water supply issues — Advice has been received from the LDCC that potential issues have been identified with a sub-terrainian water main running across the Brisbane River at Jindalee. It is believed that a pipe or pipes may have shifted, necessitating inspection. Consideration is currently being given to the utilization of navy divers to assess damage.

Foreshore slippage, Amity Point – advice from Redlands LDCC is that the rate of erosion/slippage has decreased and/or ceased. Furthermore, advice is that a permanent engineering solution is not immediately evident and the long term protection of 2 threatened houses is problematic, however further consideration is currently being given to the matter.

Landslip at Radnor St Indooroopilly – Advised by LDCC that a landslip at Radnor Street Indooroopilly is currently being assessed by council officers.

- On Thursday 20 January 2011, Council identified a significant slip on the bank of Witton Creek and below the northern edge of the embankment under Radnor Street, Indooroopilly.
- The slip has resulted in a 2m high vertical drop under the armco railing along the edge of the bitumen
 on the northern side of the road.

- Traffic control and sandbags in place to ensure safety is maintained.
- Ongoing inspections of the site are being undertaken to identify any cracks in the bitumen (indicating a progressive slumping of the embankment).

DISTRICT REPORTS

Summary Of Past 24 Hours By DDMG / LDMG Include brief details of operations, visits, etc)

Brisbane DDC has Stood Down.

Brisbane LDCC is continuing to attend to jobs with a view to transitioning to recovery by Tuesday.

4. Projected Recovery activities / objectives

(Identify short term {up to 24 hours} and longer term {24 hours+} recovery activities and objectives, including anticipated re-supply requirements)

Brisbane LDCC reports that they are continuing to develop a concept and plan to support recovery operations.

- Continuing to develop the draft concept and plan to support the establishment and operations of the Lord Mayor's Recovery Task Group.
- · Continuing to cross check and verify flood event disaster data
- Continued profiling of potential risks & mitigation strategies around the Recovery Plan
- · Second status ("Status Report Flood Recovery Planning") report from all Divisions has been collated
- · Continuing to manage volunteer deployment to assist with recovery clean up efforts.
- List of locations on Council's website however list may be amended as additional sites are located.

LDCC is currently profiling potential risks and mitigation strategies surrounding recovery plan

Brisbane LDCC is still co-ordinating volunteers and offers of assistance.

FACTS AND STATISTICS

SOCIAL

5. Population

Deceased:	1	
Injured:	0	
Missing:	0	

6. Evacuations

Evacuation Centres activated (include location and commencement date):	QEII – scheduled to close today if remaining residents can be found alternate accommodation RNA - Closed
Numbers registered at Centres (include progressive total, and current registrees):	RNA – 1407 QEII – 517 QEII – Anticipated to be zero as of C.O.B today RNA – Nil today
antres (include progressive total and current number of persons previous night):	QEII – 23 RNA - Nil
Issues (include comments relating to public safety, support services and resources where applicable):	Nil .

7. Community Recovery Centres

_ocations:	See below				
Opening hours:					
Numbers utilising		Centre	Data		
∍ntre:	1	RNA Recovery Centre	86 attended		
3110 C.		RNA Recovery Centre	40 vaccinations		
		East Printage Passyon, Contra	113 attended		
	l	East Brisbane Recovery Centre	58 vaccinations		
		Fairfield/Yeronga Recovery	360 attended		
		Centre	80 vaccinations		
		Jamboree Heights Recovery Centre	734 attended		
		RNA Evacuation Centre	closed		
	1		23 overnight		
	ke.	QEII Evacuation Centre	Scheduled to close 1200hrs today, depending on rehousing of		
			evacuees.		
Issues:	Nil				

8. Health

Nil	*	
Nil		
-		

INFRASTRUCTURE

9. Transport

(If roads, airstrips etc closed, include estimated time of opening)

Aviation:	Nil
Rail:	Nii
Road:	Traffic lights outside of the Rocklea Markets are still not operational, with police officers employed via special duty arrangements and funded under NDRAA providing traffic control
Marine:	 HMAS HUON, SHEPPARTON and PALUMA completed their second and final sweep (300m wide) of the Moreton Bay Main Shipping Channels. No obstacles were identified within shipping channels and the depths remain unchanged. The Deployable Geo-spatial Survey Team (DGST) completed survey operations between South Hamilton Reach Wharfs and Humbug Reach. All contacts and data located thus far are awaiting further analysis The Clearance Diving Team Detachment – Completed diving operations on Gateway Bridge and Captain Cook Bridge with no damage found to the Gateway however an obstacle was identified on the North (2nd) Pylon of the Captain Cook Bridge.
Other:	Nil

Structures

Including:

- No. of residences with water over the floorboard (affected living areas)
- No. of residences with water under the house (not affecting living areas)
- No. of properties with water entering yards but not affecting residences
- No. of public buildings with water affecting ability to function
- No. of businesses with water affecting ability to function

		Accumulative total (where applicable):
Residences (includes individual apartments and flats):	At the peak: Total affected: 14,212 –11,776 Partially flooded: 11,726 – 9,847 Complete inundation: 2,486 – 1,929	
Properties (not including properties on which residences or businesses are affected):	Nil details to hand	
Roads, streets, highways etc:	Nil details to hand	
Businesses:	Total affected: 2,436 Partially Flooded: 1,879	

	Complete inundation: 557	
Council:	Nil details to hand	
Government Offices:	Nil details to hand	
Schools:	Nil details to hand	
Hospitals:	Nil details to hand	
Dams:	Nil details to hand	

11. Services

Communications			
(If communications out,	include estimated time of reconnection)		
Telephone Network: Telstra are not forthcoming with information, however it is believed portable repeaters are being deployed to areas suffering congestion mobile network			
bile Telephone Network:	Nil		
radio (2-way):	Nil		
Broadcast Radio / TV:	Nil		

Power

(Include number of residences, public buildings and business premises without power, and estimated time of reconnection)

Mains power:

Energex report approximately 1000 Properties as 10am were still without power.

Region	Affected residents	
Brisbane North	92	
Brisbane South	623	
Brisbane West	170	

Energex anticipate that service will be restored to all properties, other than those which have suffered inundation by late afternoon.

Energex website advises that the following suburbs have areas that are currently without power due to the flood:

- Archerfield
- Bowen Hills
- Fig Tree Pocket
- Goodna
- Kholo
- Moorooka
- Newstead
- Oxley
- Rocklea
- Sherwood
- South Brisbane
- Sumner
- Tennyson
- Willawong
- Yeerongpilly

Auxiliary power:	Nil to add over and above reporting via previous SITREPS
Public Transport	
	With the exception of the Brisbane Rivercat ferry services, Public Transport services have been re-instated.
	Bus services to Fairfield are returning to normal following earlier diversions caused by the recent flood crisis.
	The Fairfield Gardens Shopping Centre bus stop remains closed until further notice.
	Train services on the Ipswich line will be fully operational from today, running or standard weekday timetable.
ater nclude number of stimated time of r	f residences, public buildings and business premises without water, and reconnection) Water: • All water pumping stations operational • Reservoir levels being managed and meeting demand requirements
Sewerage	f residences, public buildings and business premises without sewerage services
and estimated time	
*	Wastewater: Karana Downs WRP still not operating (cleaning up from inundation) Oxley Creek WRP and Fairfield WRP commenced operation with prima screening only Wacol WRP operational
	 No impact on residents Advised Lone Pine Sanctuary and St Lucia Golf Course of the health ris from sewage overflows Fortrose St Rising Main at Jindalee Bridge (landslip line). Concerns failure from flood debris. The pile supports appear to be intact, detai inspection required by Recovery Team Sewage spill plan developed and being implemented. Signage has be installed at identified pumping stations
	7 sewerage pump stations are not operational
	Storm water: Cleaning and flushing of storm water drains and gully traps continuing flood affected areas Water supply to be made available to support this activity

ECONOMIC

12. INDUSTRY

Version 1 -17/01/11 (Discuss estimated econ number of busines	onomic imp	acts on ar	reas of business / industry – not to	include prev	ious data
Sector:	s premises a	inecteu III	section (0)		
Sector:			•		
Finance:					
ENVIRONMENT					
13. Environmental Ir	npact			A#1	
Nil to add over and above	e reporting v	ia previous	SITREPS		1. 2.
OCAL ARRANGE J. Updates to Distri		ontacts			
Changes to Contacts:					
Author: A/Insp Gareth Bosley	Date: 21/1/2011	Time: 16:00	Sign off: A/Insp Gareth Bosley	Date: 21/1/2011	Time: 16:00
Signature			Signature		I
E 1		•	. 5		

BUNDABERG

Issued February 2009



Disaster District Situation Report

То:	SDCC	From: Bundaberg DDC	
CC:	·		

Date	Time	Sitrep No.	
26/12/2010	1330hrs	2	

SITUATION OVERVIEW

1. Summary of operations since last report

No operations of any significance since last report.

2. Projected Operations for next reporting period

Possibility of request for assistance from North Burnett LDMG re Gayndah town water supply.

3. Damage assessment overview

(Include brief Summary of effects)

BUNDABERG REGION:

Damage caused to numerous minor roads, but these are being adequately addressed at a local council level. No major highway closed at this time. Several road culverts have been damaged around the Gin Gin area, but are situated on minor roads.

SES currently ferrying food supplies to the Perry area due to flood stranded residents. Pine Creek is also being supplied food items by the SES due to flooding. These supplies are being adequately controlled through the Bundaberg LDMG.

Minor local flooding experienced in the Bundaberg City, in correlation to the Burnett River high tides, but no issues of significance experienced. One business (Bundaberg Midtown Marina) self evacuated due to high river waters.

NORTH BURNETT REGION:

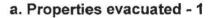
Page 1 of 6

Issued February 2009

Damage caused to numerous minor, but these are being adequately addressed at a local council level. No major highway closed at this time.

Gayndah town water supply pumps recently damaged (2 of 3 pumps out of action). 3rd pump currently underwater but operating. There is 1 back-up pump located in Gayndah with the North Burnett LDMG attempting to source additional back up pump. One inlet pipe for the town water is believed destroyed by the flooding affecting filtering process. Gayndah placed on level 2 water restrictions due to water supply problems. Health Notice being distributed due to discoloration in town water. DDMG (Qld Health, Media and EMQ) representatives advised and assisting. Town Water is still safe but Health Notice being distributed for precautionary purposes only. Request through SDCC for additional pump could be submitted in the future should the need arise.

4. Property damage



Current reporting period: 1

Cumulative total: 1

b. Flood impact

External flooding – floodwaters have entered the external areas of the property / dwelling e.g. yard, field

Internal flooding – floodwaters have entered the internal areas of the property / dwelling e.g. habitable areas, commercial floor space

Property Type	Current reporting period		Cumulative total	
	External	Internal	External	Internal
High set dwelling				
(e.g. Queenslander)				
Low set dwelling				
(e.g. concrete slab)				
Rural property				
(e.g. farm)			1	
Commercial property		1		1
(e.g. business)			1	

4. Media Issues

(Include brief details of any media related issues)

Media notice being formulated for distribution throughout Gayndah area due to discoloration of town water supply & Level 2 water restrictions.





Version -	- 2.1				Issued	February 2009	
	18						
5. SES	Tasking			S AND STA	TISTICS		
			Current reporting period				
	Unit		o of Jobs Received	No of Jobs Completed	Internal Flooding	External Flooding	
				ulative totals si			
	Unit	230,000	o of Jobs Received	No of Jobs Completed	Internal Flooding	External Flooding	
-					<u> </u>		\dashv
							٦
	Unit		Curren	t reporting	Cumulat	tive totals	
			period Turnouts Volunteer		Turnouts	Volunteer	
		Turrouts		hours	1 .	hours	
6. Sup	plementary s	taff i	n location				
EMQ			<u> </u>				
QFRS		+					
QPS							
QAS							
Other a	gencies			8	0		
soci	AL						
7. Pop	ulation		4				
Decease	ed:		<u> </u>				
Page 3	of 6						

Version – 2.1 ·	Issued February 2009
Injured:	
Missing:	
8. Evacuations	
Evacuation Centers Activated:	Nil at this time.
Numbers Registered at Centres:	
Numbers Staying in Centres:	
Origin:	
9. Community Recover Locations:	Nil at this time.
Opening hours:	
Numbers Utilising Centre:	*
Issues	
10. Health	
Public Health:	As per above - Gayndah water supply. Qld Health advised.
Mental Health:	

Issued February 2009

INFRASTRUCTURE

11.	Trans	port
	Halls	POIL

(If roads, airstrips etc closed, include estimated time of opening)

Aviation:	
(8)	
Rail:	
F#33	
Road:	Minor local roads only localized flooding only.
	*
Marine:	
Other:	
12. Structur	res
Homes and S	treets:
Council:	
Government	
Offices:	
Schools:	
Hospitals:	
Dams:	

13. Services

Communications	
(If communications out, include estimate	ated time of reconnection)
Telephone Network:	
Mobile Telephone Network:	
Radio (2-way):	
Broadcast Radio / TV:	
Power	
(If power out, include estimated time of	of reconnection)

Version – 2.1			Issue	d February 2009	
Mains power:	· · · · · · · · · · · · · · · · · · ·				
Auxiliary power:				190	
Public Transport					
Water					
North Burnett LDI	VIG		As per above - Gayno supply.	dah township ma	in water
Sewerage			т заррту.	.07	
		2			
FOOMOTIO					
ECONOMIC					
14. INDUSTRY	is:	27 S		,	· c
Sector:				(i);	
Sector:		333.			-
Finance:					
ENVIRONME	NT				¥
15. Environmenta	al Impact			2	
	4		el .	,	
LOCAL ARRAN	GEMENTS				
16. Updates to Di	strict / Loca	I Contacts			
Changes to Contacts	s:				
					· ·
Author: G A C MARCUS Signature	Date: 26/12/2010	Time 1330hrs	Sign off: Supt. R. BOND Signature	Date:	Time:
9					

Issued February 2009



Disaster District Situation Report

To:	To: SDCC		From: Bundaberg DDC	.,
CC:				

Date	Time	Sitrep No.
27/12/2010	1330hrs	3

SITUATION OVERVIEW

1. Summary of operations since last report

No operations of any significance since last report.

2. Projected Operations for next reporting period

Nil at this stage.

3. Damage assessment overview

(Include brief Summary of effects)

BUNDABERG REGION:

Damage caused to numerous minor roads, but these are being adequately addressed at a local council level. Only main road access into Bundaberg City currently via Childers Road, but this is not causing any major issues. Bruce Highway within Bundaberg district boundaries is open. Several road culverts have been damaged around the Gin Gin area, but are situated on minor roads.

SES has now ceased ferrying food supplies to residents in the Perry area. Pine Creek still being supplied food items by the SES due to flooding. These supplies are being adequately controlled through the Bundaberg LDMG.

Continuance of minor local flooding in Bundaberg City, in correlation to the Burnett River high tides, but no issues of significance experienced. One business (Bundaberg Midtown Marina) still inundated with water and small number of others businesses have moved some stock to higher ground due to minor internal flooding. This is being adequately handled by LDMG.

Bundaberg LDMG currently in "ALERT' phase.

NORTH BURNETT REGION:

Damage caused to numerous minor roads, but these are being adequately addressed at a local council level. No major highway closed at this time.

Gayndah town water supply pumps still damaged (2 of 3 pumps out of action). 3rd pump still underwater but operating. There are now 2 back-up pumps available for use by the North Burnett LDMG. Gayndah town water supply still affected with level 2 water restrictions in place. Health Notice has been distributed due to discoloration in town water. DDMG (Qld Health, Media and EMQ) representatives advised and have assisted. Health Notice distributed for precautionary purposes only. Request for SDCC to assist with an additional pump not necessary at this time.

Approximately 75 properties surrounding Munduberra have been isolated for approximately 8 days due to flooding, but majority are resilient. Possibility of some food drops being required in the future should isolation continue. North Burnett LDMG monitoring situation.

BoM hydrology modeling indicates that river heights in the North Burnett area (i.e. Gayndah, Monto, Eidsvold & Munduberra townships) will be 50cm – 100cm below 'major' classifications by late Tuesday / early Wednesday if no further rain falls. North Burnett LDMG closely monitoring this situation and prepared to respond if further rain falls and associated water levels increase.

North Burnett LDMG currently in 'ALERT' phase.

4. Property damage

a. Properties evacuated - 1

Current reporting period: 0

Cumulative total: 1

b. Flood impact

External flooding – floodwaters have entered the external areas of the property / dwelling e.g. yard, field

Internal flooding – floodwaters have entered the internal areas of the property / dwelling e.g. habitable areas, commercial floor space

Property Type	Current reporting period		Cumulative total	
	External	Internal	External	Internal
High set dwelling				
(e.g. Queenslander)				
Low set dwelling				
(e.g. concrete slab)				
Rural property				4
(e.g. farm)				
Commercial property		3		4
(e.g. business)				

Issued February 2009

4. Media Issues

(Include brief details of any media related issues)

Media notice being formulated for distribution throughout Gayndah area due to discoloration of town water supply & Level 2 water restrictions.

Regular media releases / interviews being conducted.

FACTS AND STATISTICS

5. SES Tasking

	Current reporting period						
Unit	No of Jobs Received	No of Jobs Completed	Internal Flooding	External Flooding			

	Cumulative totals since current activation						
Unit	No of Jobs Received	No of Jobs Completed	Internal Flooding	External Flooding			

Unit		reporting riod	Cumulative totals	
	Turnouts	Volunteer hours	Turnouts	Volunteer hours

6. Supplementary staff in location

EMQ	r.
QFRS	
QPS	
QAS	
Other agencies	

Issued February 2009

SOCIAL

7	P	0	p	u	I	a	ti	0	n

Deceased:	
Injured:	
Missing:	 *

8. Evacuations

Evacuation Centers Activated:	Nil at this time.	£
Numbers Registered at		
Centres:		
Numbers Staying in		
Centres:		g
Origin:		

9. Community Recovery Centres

Locations:	Nil at this time.	
Opening hours:	-	
Numbers Utilising Centre:		
Issues		

10. Health

Public Health:	As per above - Gayndah water supply. Qld Health advised.

Page 4 of 6

/ersion – 2.1		Issued February 2009
Mental Health:		
NFRASTR 11. Transport		estimated time of opening)
Aviation:	n/a.	
Rail:	n/a.	
Road:	Goodwood Road and Bu Bundaberg City (Childers	ads in all areas closed due to localized flooding only. Indaberg-Gin Gin Road closed – access roads into s Road currently open though). Will re-open due to continued rainfall. **
Marine:	Majority of boats moore	ed at the Bundaberg Marina have been moored ett River heights and associated flooding issues.
Other:	,	* .
lomes and Stre		
Council:		
Sovernment		
Offices:		
Schools:		
lospitals:		The second secon
Dams:		
13. Services		
Communication		1.16.
If communicat Telephone Netw		ted time of reconnection)
Mobile Telephor		
	C ITOLITOIN.	1

Page 5 of 6

Version – 2.1			Iss	sued February 2009
Broadcast Radio / TV	<i>l</i> :			
Power				
(If power out, includ	de estimated	d time of re	econnection)	
Mains power:				
Auxiliary power:		-		
Public Transport		4 - 10 - 10 - 10 - 10 - 10 - 10 - 10 - 1		
Matan				
Water				
	North Bu	rnett LDM	IG As per above - Ga supply.	yndah township main water
Sewerage			9	147
	28 1. 15			
=======================================			· · · · · · · · · · · · · · · · · · ·	
ECONOMIC				
14. INDUSTRY	io.			
Sector:			*	
Sector:				
Finance:				
•		18000		
ENVIRONMEN	١T			
15. Environmenta	l Impact		æ.	
	7 1. 1. 1. 1. 1. 1. 1. 1. 1. 1. 1. 1. 1.	*		
· ·				
				*
LOCAL ARRAN	GEMENTS	3	×	
16. Updates to Dis	strict / Loca	l Contact	S	
Changes to Contacts	:		10	
1				
Author:	Date:	Time	Sign off:	Date: Time:
G A C MARCUS	27/12/2010	1430hrs	Supt. R. BOND	27/12/2010 1430hrs
Signature			Signature	

Issued February 2009



Disaster District Situation Report

To:	SDCC	From: Bundaberg DDC
CC:		

Date	Time	Sitrep No.
28/12/2010	1430hrs	. 4

SITUATION OVERVIEW

1. Summary of operations since last report

No operations of any significance since last report.

2. Projected Operations for next reporting period

Nil at this stage, though flood survey being conducted for Bundaberg city.

3. Damage assessment overview

(Include brief Summary of effects)

Mundubbera

Rapid river rises at Mundubberra have caused flooding of houses. 18 homes inundated. Families evacuated to billets in town. Up to 20 additional homes at risk of flooding due to further rises.

Burnett River at Mundubbera at 18.75m at 0700hrs this morning. River has peaked at Mundubberra 18.85m at 1050hrs e/d and appears stable. Unsure of future river height at this time.

River is 0.5m over Bridge at Mundubbera and closed with large amounts of debris stuck on bridge. Will need engineering inspection before re-opening.

Mundubbera completely isolated.

Power supplies intact at Mundubberra but some power outages in local areas outside

Page 1 of 7

of town.

Food supplies ok at present.

Gayndah

River at 15m this morning. More water expected. One house flooded and one other family self evacuated overnight. Staying with friends.

Town water supply tenuous. All pumps now not working. Council sourcing additional pumps. Residents advised to boil water. Town water stocks lost overnight and only approx 3 days water supply available. Town on level 5 water restrictions.

Further river rises upstream of Mundubbera /Gayndah expected but precise modelling of water flows at Gayndah not available. Council speaking to BOM to get better appreciation of risk.

Some urgent medical resupply problems being experienced by outlying properties. Council and SES investigating Helo resupply or aero medivac via QAS.

Perry - Ok

Monto - Ok but isolated.

Biggenden - Ok. Mainly road infrastructure damage.

Mingo Crossing flooded (major flood impact). Indicates that a lot of water is expected downstream at Bundaberg over next few days.

NBRC isolated from Bundaberg and Maryborough.

Biggenden to Gayndah road open and council crews can support Gayndah from Biggenden if required.

State Support required.

Community Recovery Services once road is open. A community recovery centre will likely be needed.

Transport/Main Roads - Bridge inspections to open bridges when floods recede.

QBuild - likely procurement issues.

Qld Health - Population Health - for vector control, etc.

DEEDI - for DPI support to rural producers.

Possible consideration of inclusion of additional NDRRA services (concessional loans to primary producers) once exact impact to rural economy is assessed.

Bundaberg City

Burnett River heights increasing with some further evacuations occurring. Riverdale Caravan Park in Bundaberg City being evacuated with Bundaberg Shogrounds being made available for use by residents.



BoM forecast for Burnett River heights to reach 6.5m Wednesday and increase to 7.0m in following day/s. This will cause further increased low level flooding in Bundaberg City with the likely necessity for more evacuations. Regular media releases being conducted advising local residents. Bundaberg Regional Council LDMG activated and producing flood evacuations maps based on information provided. More specific evacuation messages to be distributed to public upon completion.

Two houses in East Bundaberg have been self-evacuated due to flooding.

Burnett River heights and associated flood levels being monitored closely.

Bundaberg DDMG activated. Both North Burnett and Bundaberg Regional Council LDMGs activated as well.

4. Property damage

a. Properties evacuated

Current reporting period: 19

Cumulative total: 20

b. Flood impact

External flooding – floodwaters have entered the external areas of the property / dwelling e.g. yard, field

Internal flooding – floodwaters have entered the internal areas of the property / dwelling e.g. habitable areas, commercial floor space

Property Type	Current r		Cumulative total		
	External	Internal	External	Internal	
High set dwelling (e.g. Queenslander)					
Low set dwelling (e.g. concrete slab)		18		18	
Rural property (e.g. farm)					
Commercial property (e.g. business)		3		4	

4. Media Issues

(Include brief details of any media related issues)

Media notice being distributed throughout Gayndah area due to discoloration of town water supply & Level 5 water restrictions.

Regular media releases / interviews being conducted.

Issued February 2009

Constant media releases being broadcast in Wide Bay Burnett area. Bundaberg city being advised of current status re potential flooding. Good cooperation from local media.

FACTS AND STATISTICS

5. SES Tasking

	Current reporting period					
Unit	No of Jobs Received	No of Jobs Completed	Internal Flooding	External Flooding		
			William To The Control of the Contro			

Unit	Cum	Cumulative totals since current activation				
	No of Jobs Received	No of Jobs Completed	Internal Flooding	External Flooding		

Unit	Current reporting period		Cumulative totals	
	Turnouts	Volunteer hours	Turnouts	Volunteer hours
_				

6. Supplementary staff in location

EMQ	
QFRS	
QPS	
QAS	
Other agencies	

SOCIAL

7. Population

Version – 2.1	Issued February 2009
Deceased:	
Injured:	
Missing:	
8. Evacuations	
Evacuation Centers Activated:	Bundaberg Showgrounds (Opened for utilization by occupants of Riverdale Caravan Park in Bundaberg due to evacuation of caravan park from flooding.)
Numbers Registered at Centres:	
Numbers Staying in Centres:	
Origin:	
9. Community Recove	ery Centres
Locations:	Nil at this time.
Opening hours:	
Numbers Utilising Centre:	
Issues	·
10. Health	
Public Health:	As per above - Gayndah water supply. Qld Health advised.
N.	,
Mental Health:	

Issued February 2009

Version - 2.1

INFRASTRUCTURE

11. Transport

(If roads, airstrips etc closed, include estimated time of opening)

Aviation:	n/a.
Rail:	n/a.
Road:	Numerous minor local roads in all areas closed due to localized flooding only. Brce Hwy north at Tararan Creek and south at Elliott River closed. Goodwood Road and Bundaberg-Gin Gin Road closed – access roads into Bundaberg City (Childers Road currently open though).
Marine:	Majority of boats moored at the Bundaberg Marina have been moored elsewhere due to Burnett River heights and associated flooding issues.
Other:	

12. Structures

Homes and Streets:	· ·
Council:	
Government	
Offices:	
Schools:	
Hospitals:	
Dams:	

13. Services

Communications	
(If communications out, include estimated time	of reconnection)
Telephone Network:	
Mobile Telephone Network:	
Radio (2-way):	
Broadcast Radio / TV:	•

Issued February 2009			
tion)			
per above - Gayndah township main water ply.			
·			
ff: Date: Time:			
ff: Date: Time: 28/12/2010 1430hrs ture			

Issued February 2009



Disaster District Situation Report

To:	SDCC	From: Bundaberg DDC
CC:	*	

Date	Time	Sitrep No.	
29/12/2010	1500hrs	5	

SITUATION OVERVIEW

1. Summary of operations since last report

Approximately 70 houses evacuated from parts of Bundaberg due to flooding overnight. Mostly in the East Bundaberg area.

2. Projected Operations for next reporting period

Due to increased river height forecast of 7.8m further houses to be evacuated in Bundaberg City. Models currently being developed. Temporary emergency centre including QPS,QFRS,QAS, currently being set up at the Hinkler Hall of Aviation North Bundaberg due to likelihood of North Bundaberg being completely isolated.

3. Damage assessment overview

(Include brief Summary of effects)

Mundubbera and Gayndah

Major flooding is easing in Mundubbera and Gayndah due to Burnett River heights falling slowly. Main flood peak has left this area and is heading downstream in the direction of Bundaberg.

Powerlines down in Mundubbera some outlying properties without power. Substantial road damage sustained to all roads in Mundubbera area. All bridges required to be inspected by engineers prior to use. There is fresh water and effluent issues for both Mundubbera and Gayndah but there are no immediate impacts on the community. This could change in the coming days.

Perry - Ok but isolated.

Monto - Ok but isolated.

Biggenden - Ok. Mainly road infrastructure damage.

Mingo Crossing flooded (major flood impact). Indicates that a lot of water is expected downstream at Bundaberg over next few hours.

NBRC isolated from Bundaberg and Maryborough.

Biggenden to Gayndah road open and council crews can support Gayndah from Biggenden if required.

State Support required.

Community Recovery Services once road is open. A community recovery centre will likely be needed.

Transport/Main Roads - Bridge inspections to open bridges when floods recede.

QBuild - likely procurement issues.

Qld Health - Population Health - for vector control, etc.

DEEDI - for DPI support to rural producers.

Possible consideration of inclusion of additional NDRRA services (concessional loans to primary producers) once exact impact to rural economy is assessed.

Bundaberg City

Burnett River heights increasing to forecast of 7.8m with some further evacuations occurring. Riverdale Caravan Park has been evacuated with Bundaberg Showgrounds and Agro Trend grounds being utilised by those residents . 190 houses in Bundaberg South East and North have been evacuated to this point Evacuation centre currently operating in Bundaberg Regional Council Civic centre. Currently approximately 30 persons utilising it. This number is expected to rise overnight. Further evacuation centre currently being established at the Bundaberg North State High School for evacuees from the North Bundaberg area. An additional 30 persons are being housed at that centre however those numbers are expected to increase overnight. It is anticipated that a further 190 houses will be evacuated this evening due to the expected peak prediction.

BoM forecast for Burnett River heights to reach 7.8m this evening to remain at these high levels for several days. This will cause further increased low level flooding in Bundaberg City with the likely necessity for more evacuations. Regular media releases being conducted advising local residents. Bundaberg Regional Council LDMG activated and producing flood evacuations maps based on information provided. More specific evacuation messages to be distributed to public upon completion.

Approximately 70 houses in East Bundaberg have been evacuated due to flooding.

Hinkler Shopping Centre located in CBD Bundaberg due to underground car park being completely flooded.

Issued February 2009

Burnett Traffic Bridge is to be closed at 6pm 29/12/2010 due to engineering concerns.

Burnett River heights and associated flood levels being monitored closely. The main concern for Bundaberg DDMG is the evacuation of further residents that will be affected with a 7.8m river height.

Bundaberg DDMG activated now operating in conjunction with the Bundaberg Regional Council LDMG. North Burnett LDMGs activated as well.

4. Property damage

a. Properties evacuated

Current reporting period: 51

Cumulative total: 70

b. Flood impact

External flooding – floodwaters have entered the external areas of the property / dwelling e.g. yard, field

Internal flooding – floodwaters have entered the internal areas of the property / dwelling e.g. habitable areas, commercial floor space

Property Type	Current reporting period		Cumulative total	
	External	Internal	External	Internal
High set dwelling (e.g. Queenslander)				
Low set dwelling (e.g. concrete slab)		190		208
Rural property (e.g. farm)				12
Commercial property (e.g. business)		1		5

4. Media Issues

(Include brief details of any media related issues)

Media notice being distributed throughout Gayndah area due to discoloration of town water supply & Level 5 water restrictions.

Media release requesting motorists refrain from travelling to Childers and Gin Gin due to road inundation. Motorists being turned back to Marlborough and Gladstone respectively to reduce pressure on the small communities effected.

Regular media releases / interviews being conducted.

Issued February 2009

Constant media releases being broadcast in Wide Bay Burnett area. Bundaberg city being advised of current status re potential flooding. Good cooperation from local media.

The Premier Anna Bligh and Police Minister Neil Roberts both attended Bundaberg and view local evacuation centre and flood affected houses in Bundaberg East media contingency accompanied the Premier. Media conference was conducted at Bundaberg.

Increased media reports have been generated and forwarded to police media and local media

Media warnings generated to inform Bundaberg public regarding evacuations overnight.

FACTS AND STATISTICS

5. SES Tasking

	Current reporting period				
Unit	No of Jobs Received	No of Jobs Completed	Internal Flooding	External Flooding	

Unit	Cumulative totals since current activation				
	No of Jobs Received	No of Jobs Completed	Internal Flooding	External Flooding	
				J	

Unit	Current reporting period		Cumulative totals	
	Turnouts	Volunteer hours	Turnouts	Volunteer hours
			330-39-30-93	
	200	TOTAL STATE OF THE	NO	

6. Supplementary staff in location

EMQ	
QFRS	
QPS	
QAS	

Version – 2.1	Issued February 2009
Other agencies	

SOCIAL

7. Population

Deceased:	
Injured:	
Missing:	

8. Evacuations

Evacuation Centers Activated:	North Bundaberg State High School just opened approximately 30 evacuees being diverted to this location. Bundaberg Show grounds (Opened for utilization by occupants of Riverdale Caravan Park in Bundaberg due to evacuation of caravan park from flooding.) Bundaberg Civic Centre is open as an evacuation centre and has 41 registered evacuees.
Numbers Registered at Centres:	
Numbers Staying in Centres:	
Origin:	

9. Community Recovery Centres

Locations:	Nil at this time.	
Opening hours:		
Numbers Utilising		
Centre:		a
Issues		

10. Health

Vers	ion	_	2	1
V C 1 3	IUI	_	4.	1

Issued February 2009

Public Health:	As per above – Gayndah and Mundubbera water supply. Qld Health advised.
Mental Health:	

INFRASTRUCTURE

11. Transport (If roads, airstrips etc closed, include estimated time of opening)

Aviation:	n/a.
Rail:	n/a.
Road:	Numerous minor local roads in all areas closed due to localized flooding only. Bruce Hwy north at Tararan Creek and south at Elliott River closed. Goodwood Road and Bundaberg-Gin Gin Road closed – access roads into Bundaberg City (Childers Road currently open). Childers to Gin Gin closed, Bundaberg to Gin Gin closed ** Unknown when these will re-open due to continued rainfall and flood . **
Marine:	Majority of boats moored at the Bundaberg Marina have been moored elsewhere due to Burnett River heights and associated flooding issues.
Other:	

12. Structures

Homes and Streets:		
Council:		
Government	*	
Offices:		y.
Schools:		
Hospitals:		•
Dams:		

13. Services

Page 6 of 8

Issued February 2009

V C I S I O I I Z		1000cu 1 cbruary 2009		
Commun				
	unications out, include estimated tir	ne of reconnection)		
Telephone	Network:			
Mobile Tel	ephone Network:			
Radio (2-v	vay):			
Broadcast	Radio / TV:			
Power				
(If power	out, include estimated time of recoi	nnection) .		
Mains pow		Power at Bundaberg City is being load shared due to flooding of substations. Minor power interruptions have occurred as a result. Power lines have been taken down in flooding in Mundubbera with some outlying Mundubbera properties affected. Unknown time of reconnection. Ergon have been advised.		
Auxiliary p	ower:			
Public Tr	ansport	s 8		
Water				
	North Burnett LDMG	As per above - Gayndah and Mundubbera township main water supply.		
Sewerag	e			
		As per above - Gayndah and Mundubbera township main water supply.		
ECONOMIC 14. INDUSTRY				
Sector:	Dairy industry in Mundubbera will	be impacted unknown extent at this stage.		
Sector:				

Sector: Dairy industry in Mundubbera will be impacted unknown extent at this				
Sector:				
Finance:	The state of the s			

ENVIRONMENT

15. Environmental Impac	15.	Environmental	Impact
-------------------------	-----	---------------	--------

•					
4					
ŀ					
_	 	 	 	 	

Issued February 2009

LOCAL ARRANGEMENTS

16. Updates to District / Local Contacts

Changes to Contacts:	

Author: G A C MARCUS	Date: 29/12/2010	Time 1530hrs	Sign off: Supt. R. BOND	Date: 29/12/2010	Time: 1530hrs
Signature			Signature		

Issued February 2009



Disaster District Situation Report

То:	SDCC			From: Bundaberg DDC		
CC:			*		Œ	
. Same		THE STATE OF THE S				

Date	Time	Sitrep No.
30/12/2010	1500hrs	6

SITUATION OVERVIEW

1. Summary of operations since last report

Approximately 70 houses evacuated from parts of Bundaberg due to flooding overnight. Mostly in the East Bundaberg area.

2. Projected Operations for next reporting period

Due to increased river height forecast of 7.8m further houses to be evacuated in Bundaberg City. Models currently being developed. Temporary emergency centre including QPS,QFRS,QAS, currently being set up at the Hinkler Hall of Aviation North Bundaberg due to likelihood of North Bundaberg being completely isolated.

3. Damage assessment overview

(Include brief Summary of effects)

Mundubbera and Gayndah

Major flooding is easing in Mundubbera and Gayndah due to Burnett River heights falling slowly. Main flood peak has left this area and is heading downstream in the direction of Bundaberg.

Powerlines down in Mundubbera some outlying properties without power. Substantial road damage sustained to all roads in Mundubbera area. All bridges required to be inspected by engineers prior to use. There is fresh water and effluent issues for both Mundubbera and Gayndah but there are no immediate impacts on the community. This could change in the coming days.

Perry - Ok but isolated.

Monto - Ok but isolated.

Biggenden - Ok. Mainly road infrastructure damage.

Mingo Crossing flooded (major flood impact). Indicates that a lot of water is expected downstream at Bundaberg over next few hours.

NBRC isolated from Bundaberg and Maryborough.

Biggenden to Gayndah road open and council crews can support Gayndah from Biggenden if required.

State Support required.

Community Recovery Services once road is open. A community recovery centre will likely be needed.

Transport/Main Roads - Bridge inspections to open bridges when floods recede.

QBuild - likely procurement issues.

Qld Health - Population Health - for vector control, etc.

DEEDI - for DPI support to rural producers.

Possible consideration of inclusion of additional NDRRA services (concessional loans to primary producers) once exact impact to rural economy is assessed.

Bundaberg City

Burnett River heights increasing to forecast of 7.8m with some further evacuations occurring. Riverdale Caravan Park has been evacuated with Bundaberg Showgrounds and Agro Trend grounds being utilised by those residents . 190 houses in Bundaberg South East and North have been evacuated to this point Evacuation centre currently operating in Bundaberg Regional Council Civic centre. Currently approximately 30 persons utilising it. This number is expected to rise overnight. Further evacuation centre currently being established at the Bundaberg North State School for evacuees from the North Bundaberg area. An additional 30 persons are being housed at that centre however those numbers are expected to increase overnight. It is anticipated that a further 190 houses will be evacuated this evening due to the expected peak prediction.

BoM forecast for Burnett River heights to reach 7.8m this evening to remain at these high levels for several days. This will cause further increased low level flooding in Bundaberg City with the likely necessity for more evacuations. Regular media releases being conducted advising local residents. Bundaberg Regional Council LDMG activated and producing flood evacuations maps based on information provided. More specific evacuation messages to be distributed to public upon completion.

Approximately 70 houses in East Bundaberg have been evacuated due to flooding.

Hinkler Shopping Centre located in CBD Bundaberg due to underground car park being completely flooded.

Issued February 2009

Burnett Traffic Bridge is to be closed at 6pm 29/12/2010 due to engineering concerns.

Burnett River heights and associated flood levels being monitored closely. The main concern for Bundaberg DDMG is the evacuation of further residents that will be affected with a 7.8m river height.

Bundaberg DDMG activated now operating in conjunction with the Bundaberg Regional Council LDMG. North Burnett LDMGs activated as well.

4. Property damage

a. Properties evacuated

Current reporting period: 51

Cumulative total: 70

b. Flood impact

External flooding – floodwaters have entered the external areas of the property / dwelling e.g. yard, field

Internal flooding – floodwaters have entered the internal areas of the property / dwelling e.g. habitable areas, commercial floor space

Property Type	Current reporting period		Cumulative total	
	External	Internal	External	Internal
High set dwelling				2.00.00
(e.g. Queenslander)				
Low set dwelling		190		208
(e.g. concrete slab)			9	
Rural property				
(e.g. farm)		5 WM 1925		W2
Commercial property (e.g. business)		1		5

4. Media Issues

(Include brief details of any media related issues)

Media notice being distributed throughout Gayndah area due to discoloration of town water supply & Level 5 water restrictions.

Media release requesting motorists refrain from travelling to Childers and Gin Gin due to road inundation. Motorists being turned back to Marlborough and Gladstone respectively to reduce pressure on the small communities effected.

Regular media releases / interviews being conducted.

Issued February 2009

Constant media releases being broadcast in Wide Bay Burnett area. Bundaberg city being advised of current status re potential flooding. Good cooperation from local media.

The Premier Anna Bligh and Police Minister Neil Roberts both attended Bundaberg and view local evacuation centre and flood affected houses in Bundaberg East media contingency accompanied the Premier. Media conference was conducted at Bundaberg.

Increased media reports have been generated and forwarded to police media and local media.

Media warnings generated to inform Bundaberg public regarding evacuations overnight.

FACTS AND STATISTICS

5. SES Tasking

		Current repo	rting period	
Unit	No of Jobs Received	No of Jobs Completed	Internal Flooding	External Flooding
				1
		,		

	Cumulative totals since current activation				
Unit	No of Jobs Received	No of Jobs Completed	Internal Flooding	External Flooding	

Unit		Current reporting period		tive totals
	Turnouts	Volunteer hours	Turnouts	Volunteer hours
		1		

6. Supplementary staff in location

EMQ	
QFRS	
QPS	
QAS	

Version – 2.1	Issued February 2009
Other agencies	·

SOCIAL

7. Population

Deceased:	
Injured:	
Missing:	

8. Evacuations

Evacuation Centers Activated:	North Bundaberg State School just opened approximately 30 evacuees being diverted to this location. Bundaberg Show grounds (Opened for utilization by occupants of Riverdale Caravan Park in Bundaberg due to evacuation of caravan park from flooding.) Bundaberg Civic Centre is open as an evacuation centre and has 41 registered evacuees.
Numbers Registered at Centres:	
Numbers Staying in Centres:	
Origin:	

9. Community Recovery Centres

Locations:	Nil at this time.
Opening hours:	
Numbers Utilising Centre:	
issues	

10. Health

Page 5 of 8

Version – 2.1	Issued February 2009
Public Health:	As per above - Gayndah water supply. Qld Health advised.
Mental Health:	
	£

INFRASTRUCTURE

11. Transport (If roads, airstrips etc closed, include estimated time of opening)

Aviation:	n/a.
Rail:	n/a.
Road:	Numerous minor local roads in all areas closed due to localized flooding only. Bruce Hwy north at Tararan Creek and south at Elliott River closed. Goodwood Road and Bundaberg-Gin Gin Road closed – access roads into Bundaberg City (Childers Road currently open). Childers to Gin Gin closed, Bundaberg to Gin Gin closed ** Unknown when these will re-open due to continued rainfall and flood . **
Marine:	Majority of boats moored at the Bundaberg Marina have been moored elsewhere due to Burnett River heights and associated flooding issues.
Other:	

12. Structures

Homes and Streets:			
Council:			
Government			
Offices:		,	
Schools:			
Hospitals:			
Dams:		8	

13. Services

Page 6 of 8

Version – 2.1	Issued February 2009
Communications	
(If communications out, include estimated tir	ne of reconnection)
Telephone Network:	
Mobile Telephone Network:	
Radio (2-way):	
Broadcast Radio / TV:	
Power	
(If power out, include estimated time of reco	nnection)
Mains power:	Power at Bundaberg City is being load shared due to flooding of substations. Minor power interruptions have occurred as a result.
	Power lines have been taken down in flooding in Mundubbera with some outlying Mundubbera properties affected. Unknown time of reconnection. Ergon have been advised.
Auxiliary power:	e
Public Transport	
Water	L
North Burnett LDMG	As per above - Gayndah and Mundubbera township main water supply.
Sewerage	
	As per above - Gayndah and Mundubbera township main water supply.
ECONOMIC	
14. INDUSTRY	
Sector: Dairy industry in Mundubbera will	be impacted unknown extent at this stage.
Sector:	
Finance:	
C	The state of the s

ENVIRONMENT

15.	Envi	ronmental	Impact
-----	------	-----------	---------------

141	

Issued February 2009

LOCAL ARRANGEMENTS

16. Updates to District / Local Contacts

Changes to Contacts:	

Author: G A C MARCUS	Date: 29/12/2010	Time 1530hrs	Sign off: Supt. R. BOND	Date: 29/12/2010	Time: 1530hrs
Signature			Signature		

Issued February 2009



Disaster District Situation Report

То:	SDCC	From: Bundaberg DDC	
CC:		e *	

Date	Time	Sitrep No.
31/12/2010	1500hrs	7

SITUATION OVERVIEW

1. Summary of operations since last report

The water level is falling and in parts of Bundaberg some evacuees are able to return to their homes and businesses to commence the recovery process. Access to North Bundaberg is now open after the Burnett Traffic Bridge was opened this morning the Tallon Traffic Bridge still remains closed. Queensland Rail Bridge still remains closed.

Rescue, requests and operations have continued but at a low tempo for the past 24 hours coinciding with the river level dropping.

With regards to North Burnett region flooding hardly exist at all with water levels dropping significantly. Townships in this area have commenced clean up and repair.

The Prime Minister and Qld Premier visited Bundaberg on 31/12/2010 without incident.

2. Projected Operations for next reporting period

Burnett River is falling and is currently 6.8m. It is predicted to quickly and is forecast to reach 5.5m tomorrow night. It is also forecast to reach normal water levels around mid to late next week. USAR has been requested by Bundaberg LDMG to assist with recovery assessment and is hoped they will be here over the weekend. As a result, strike teams comprising QFRS, SES, and council staff will be moving into the affected areas to progressively clean up the residences. These operations will commence tomorrow.

The temporary emergency centre at North Bundaberg has been closed with all emergency operation returning to normal centres. Recovery is being initiated with operations commencing at both Bundaberg (PCYC) and Mundubbera (Outreach) tomorrow. As part of the recovery process clean ups are commencing in Bundaberg City as waters recede Bundaberg LDMG are making requests for 2 QFRS strike teams. Further areas in the Bundaberg RC area are being identified for outreach operations as those areas open up.



Issued February 2009

With the reduction in RFI and associated duties, and review of recovery progress, Bundaberg DDCC will review its operations at stand up level after tomorrow.

As a result of the direction of the Chair SDMG, the LDMG has advised the larger shopping centres that stores selling groceries and essential goods are able to open on Sunday 2nd and Monday 3rd January. This information is being provided to the public via media by the LDMG.

3. Damage assessment overview

(Include brief Summary of effects)

Mundubbera and Gayndah

Flooding has ceased in Mundubbera and Gayndah due to Burnett River heights falling significantly. Most flood waters have left this area and are still heading downstream in the direction of Bundaberg.

Fallen powerlines are being restored in Mundubbera with no more than 20 houses without power. Substantial road damage sustained to all roads in North Burnett area. Some road still require bridge and road work inspections prior to opening. Road repairs have commenced. All towns in the North Burnett area are no longer isolated though there are still some minor road closures due to low lying water. Water services have been restored to Gayndah.

Burnett highway now open.

Perry - Ok, no longer isolated and phone connections restored.

Monto – Ok, no longer isolated.

Biggenden - Ok. Mainly road infrastructure damage.

Mingo Crossing flooded and still closed.

State Support required.

QTMDR assisting regional councils with road works.

Community Recovery will commence in both regional councils with a centre operating at the PCYC in Bundaberg and seven outreach services operating in the North Burnett region from tomorrow.

Transport/Main Roads - Bridge inspections being conducted and will continue to be conducted when floods recede.

QBuild - likely procurement issues.

Qld Health - Population Health - for vector control, etc.

DEEDI - for DPI support to rural producers.

Possible consideration of inclusion of additional NDRRA services (concessional loans to primary producers) once exact impact to rural economy is assessed.

Bundaberg

Burnett River heights peaked at 7.95m and has fallen to 6.8m and expected to continue falling to 5.5m by tomorrow night. Minimal evacuations occurring overnight. Revised data provided by Bundaberg LDMG has significantly increased the flood affected properties and businesses to over 700. This increase is due to access from receding flood levels and does include the more serious ingress into yards and underhouse. The LDMG will be providing more accurate data once available. Approximately 190 residences were inundated.

The evacuation centre at North Bundaberg State High School was closed overnight with most evacuees finding their own alternative accommodation with only 3 evacuees transferred to the main evacuation centre at the Bundaberg Civic Centre. There are currently 42 after having 58 overnight evacuees in this evacuation centre.

Police undertook for (4) urgent medivacs on behalf of QAS and also deliver 3 urgent medical deliveries. Police accompanied QAS staff to air evacuation job due to the suspected mental condition of the evacuee.

Burnett Traffic Bridge has been reopened. The Tallon Bridge remains closed to all traffic except emergency services and council vehicles.

Specialty shops in Hinkler Shopping Centre located in CBD Bundaberg are closed due to underground car park being completely flooded. Woolworths and Coles are operating at this location.

Burnett River heights and associated flood levels being monitored closely.

Bundaberg DDMG is still activated in stand up phase, but is expected to return to the leaning forward level sometime tomorrow.

Power outages approximately (850 total) for South Bingera (200) North Bundaberg (330). Ergon are working on issues, power to most services is expected to return next week.

Gin Gin

Bruce Highway at Kurrajong Creed 8 km south of Gin Gin is now open to all vehicles one lane only whilst repairs being conducted. To be completely open later today.

4. Property damage

a. Properties evacuated

Current reporting period: 700 and above

Cumulative total: 700 and above

b. Flood impact

External flooding – floodwaters have entered the external areas of the property / dwelling e.g. yard, field

Internal flooding – floodwaters have entered the internal areas of the property / dwelling e.g. habitable areas, commercial floor space

Property Type	Type Current reporting period		Cumula	tive total
	External	Internal	External	Internal
High set dwelling (e.g. Queenslander)		/ts		
Low set dwelling (e.g. concrete slab)	700+*		700+*	190
Rural property (e.g. farm)				
Commercial property (e.g. business)				130

4. Media Issues

(Include brief details of any media related issues)

Regular media releases / interviews being conducted.

Constant media releases being broadcast in Wide Bay Burnett area. Bundaberg city being advised of current status re potential flooding.

Media reports have been generated and forwarded to police media and local media.

FACTS AND STATISTICS

5. SES Tasking

Unit	Current reporting period			
	No of Jobs Received	No of Jobs Completed	Internal Flooding	External Flooding

Cumulative totals since current activation			
No of Jobs Received	No of Jobs Completed	Internal Flooding	External Flooding
	No of Jobs	No of Jobs No of Jobs	No of Jobs No of Jobs Internal

Version – 2.1	Issued February 2009	

Unit	Current reporting period		Cumulative totals	
. (Cara N	Turnouts	Volunteer hours	Turnouts	Volunteer hours
		(40)		
	1.			

6. Supplementary staff in location

EMQ		
QFRS		
QPS		
QAS		
Other agencies	•	

SOCIAL

7. Population

Deceased:	***************************************		
Injured:			
Missing:			

8. Evacuations

Evacuation Centers Activated:	North Bundaberg State School closed overnight. With 3 evacuees diverted to Civic centre. Bundaberg Show grounds (Opened for utilization by occupants of Riverdale Caravan Park in Bundaberg due to evacuation of caravan park from flooding.) Bundaberg Civic Centre is open as an evacuation centre and has 42 registered evacuees.
Numbers Registered at Centres:	42
Numbers Staying in Centres:	42
Origin:	Bundaberg

9. Community Recovery Centres

 Bundaberg PCYC commencing 01/01/2011 Outreach teams at North Burnett (14 staff, 7 teams) Further outreach requirements being identified as areas open. Recovery staff have visited both the evacuation centre and caravan parks to provide information regarding hardship and other assistance available
9am-5pm
Operating tomorrow

10. Health

Public Health:	Nil - Gayndah water supply restored.	
	(2)	×
8		
Mental Health:		
		ė.

INFRASTRUCTURE

11. Transport

(If roads, airstrips etc closed, include estimated time of opening)

	E.C.
Rail: n/a.	

1/0	:	2 4
VE	SIO	1 – 2.1

Issued February 2009

Road:	Numerous minor local roads in all areas closed due to localized flooding only. Bruce Highway at Currajong Crk 8km south of Gin Gin open one lane to all vehicles. Road expected to open with both lane accessible later today. Elliott River closed at Goodwood Road and Bundaberg-Gin Gin Road closed – access roads into Bundaberg City (Childers Road currently open). *** Unknown when these will re-open due to continued flood and damage . ** Burnett traffic bridge now open. Tallon Bridge expected to reopen tomorrow morning after flood levels drop.
Marine:	Majority of boats moored at the Bundaberg Marina have been moored elsewhere due to Burnett River heights and associated flooding issues.
Other:	

12. Structures

	1.00
Homes and Streets:	
Council:	
Government	
Offices:	
Schools:	
Hospitals:	
Dams:	

13. Services

Communications	£
(If communications out, include estimated tin	ne of reconnection)
Telephone Network:	
Mobile Telephone Network:	
Radio (2-way):	
Broadcast Radio / TV:	
Power	,
(If power out, include estimated time of record	nnection)
Mains power:	Power at Bundaberg City is being load shared due to flooding of substations. Minor power interruptions have occurred as a result.
	Currently 1800 customers in the Bundaberg RC and 215 in the Nth Burnett RC are either without power or have unreliable power.

Version – 2.1		Issued February 2009
		Power lines have been taken down in flooding in Mundubbera with some outlying Mundubbera properties affected. Unknown time of reconnection. Ergon have been advised.
	*	Power supply interruption to South Bingera, Pine Creek and Electra.
		Power supply interruptions to Bundaberg North Bundaberg.
		Power supply interruptions to Perry
		Power supply interruptions to Bungadoo
	¥	Power supply interruptions
		Ergon are working on issue unknown time of re connection.
Auxiliary power:		
Public Transport		
Water		
	North Burnett LDMG	Supply being restored to Gayndah mains water
Sewerage		
	*****	·
		i i

ECONOMIC

14. INDUSTRY

Sector:	Dairy industry in Mundubbera will be impacted unknown extent at this stage.
Sector:	
Finance:	7

ENVIRONMENT

4	-	E			1 1	-4
- 1	n .	Env	ironn	ienta	Impa	ICI

	are and a second a
l.	

Issued February 2009

LOCAL ARRANGEMENTS

16. Updates to District / Local Contacts

Changes to Contacts:			
the second secon		 	

Date: 30/12/2010	Time 1530hrs	Sign off: Supt. R. BOND	Date: 30/12/2010	Time: 1530hrs
		Signature		
			30/12/2010 1530hrs Supt. R. BOND	30/12/2010 1530hrs Supt. R. BOND 30/12/2010

Issued February 2009



Disaster District Situation Report

	To:	SDCC		From: Bundaberg DDC	
	CC:				
Т			27		

Date	Time	Sitrep No.
01/01/2011	1500hrs	8

SITUATION OVERVIEW

1. Summary of operations since last report

The water level is falling rapidly and in parts of Bundaberg some evacuees are able to return to their homes and businesses to commence the recovery process. Access to North Bundaberg is now open after both bridges opening and rail services recommencing.

With the assistance of USAR house are being accessed in the remaining flood waters to a conduct full damage assessment and assist with recovery process.

For the North Burnett region flooding no longer exists and the township has commenced clean up and repair. Recovery outreach services has commenced effective today., There are a number of outlining properties that are still isolated due to flooded roads but they are self sufficient and are expected to be reconnected to community in the near future.

The Police Commissioner and Treasurer visited Bundaberg today and attended the DDMG, they have viewed flooded areas in East Bundaberg and Bundaberg CBD.

2. Projected Operations for next reporting period

Burnett River levels are falling and is currently 3.9m. USAR have deployed to Bundaberg and commenced operations. Strike teams comprising QFRS, SES, and council staff will be moving into the affected areas to progressively clean up the residences.

Recovery is being initiated with operations commencing at both Bundaberg (PCYC) and Mundubbera (Outreach). As part of the recovery process clean ups have commenced in Bundaberg City as waters have receded Bundaberg LDMG have made requests for 2 QFRS strike teams. Further areas in the Bundaberg RC area are being identified for outreach operations as those areas open up.

With the reduction in RFI and associated duties, and review of recovery progress, Bundaberg DDCC have reviewed its operations and status will change from stand up to



Issued February 2009

leaning forward at the conclusion of today's operations. DDC and Deputy DDC will be travelling to Gayndah and Munduberra on 2-1-11 to meet with LDMG members and enhance situational awareness.

As a result of the direction of the Chair SDMG, the LDMG has advised the larger shopping centres that stores selling groceries and essential goods will open on Sunday 2nd and Monday 3rd January. This information is being provided to the public via media by the LDMG. With the Childers road opened local stores are being adequately re supplied.

For both regional council areas there are no issues with the re supply of cleaning goods.

The DDMG will no longer conduct formal meetings however arrangements in place to action requests and other requirements. As the flooding incident has diminished significantly.

3. Damage assessment overview

(Include brief Summary of effects)

Mundubbera and Gayndah

Flooding has ceased in Mundubbera and Gayndah due to Burnett River heights falling significantly. Most flood waters have left this area and are still heading downstream in the direction of Bundaberg.

Fallen powerlines have been restored in Mundubbera. Substantial road damage to all roads in North Burnett area. Some minor roads still require bridge and road work inspections prior to opening. Road repairs have commenced. All towns in the North Burnett area are no longer isolated though there are still some minor road closures due to low lying water. Water services have been restored to Gayndah. Request for assistance was received from NBRC LDMG for a water pressure pump to provide town water pressure due to unexpected failure and inability to source one locally. Suitable pump has been provided by Qbuild through the Bundaberg DDMG and will be in place today.

Burnett highway now open.

Perry - Ok

Monto - Ok

Biggenden - Ok

Mingo Crossing flooded and still closed expected to stay closed for a number of days.

State Support required.

QTMDR assisting regional councils with road works.

Community Recovery has commenced in NBRC and a centre will be operating at the PCYC in Bundaberg from tomorrow.

Issued February 2009

Transport/Main Roads - Bridge inspections being conducted and will continue to be conducted when floods recede.

QBuild - likely procurement issues.

Qld Health - Population Health - for vector control, etc.

DEEDI - for DPI support to rural producers.

Possible consideration of inclusion of additional NDRRA services (concessional loans to primary producers) once exact impact to rural economy is assessed.

Bundaberg

Burnett River heights peaked at 7.95m and has fallen to 3.9m and expected to continue falling to normal tidal heights by early tomorrow. No evacuations occurred overnight. Revised data provided by Bundaberg LDMG has significantly increased the flood affected properties and businesses to over 700. This increase is due to access from receding flood levels and does include the more serious ingress into yards and underhouse. The LDMG are still attempting to provide more accurate details once available. Approximately 190 residences were inundated.

There are currently 37 evacuees at the Bundaberg Civic Centre which is operating as an evacuation centre.

Both the Burnett Traffic Bridge and Tallon Bridge are now open allowing increased access between North and South Bundaberg.

Specialty shops in Hinkler Shopping Centre located in CBD Bundaberg are closed due to underground car park having been completely flooded. Woolworths and Coles are operating at this location. These will open once cleaning has been completed and safety checks conducted.

Bundaberg DDMG is now operating in the leaning forward phase.

Power outages South Bingera (20) Bundaberg (190) Ergon are working on issues, power to most services is expected return by the end of tomorrow.

Gin Gin

Bruce Highway at Kurrajong Creed 8 km south of Gin Gin is now open to all vehicles one lane only whilst repairs being conducted. This will remain until road repairs are complete.

4. Property damage

a. Properties evacuated

Current reporting period: 700 and above

Cumulative total: 700 and above

Page 3 of 8

Issued February 2009

Version - 2.1

b. Flood impact

External flooding – floodwaters have entered the external areas of the property / dwelling e.g. yard, field

Internal flooding – floodwaters have entered the internal areas of the property / dwelling e.g. habitable areas, commercial floor space

Property Type Current reporting period		Cumulative total		
	External	Internal	External	Internal
High set dwelling (e.g. Queenslander)				
Low set dwelling (e.g. concrete slab)			700+*	190
Rural property (e.g. farm)				
Commercial property (e.g. business)			150	130

4. Media Issues

(Include brief details of any media related issues)

Regular media releases / interviews being conducted these are particularly focused with cleaning and recovery.

Constant media releases being broadcast in Wide Bay Burnett area.

Media reports have been generated and forwarded to police media and local media.

FACTS AND STATISTICS

5. SES Tasking

: 12 2	Current reporting period				
Unit	No of Jobs Received	No of Jobs Completed	Internal Flooding	External Flooding	
			- · · ·		

	Cumulative totals since current activation			
Unit	No of Jobs Received	No of Jobs Completed	Internal Flooding	External Flooding

Version – 2.1		Issued Feb	ruary 2009

Unit	Current reporting period		Cumulative totals	
· · · · · · · · · · · · · · · · · · ·	Turnouts	Volunteer hours	Turnouts	Volunteer hours

6. Supplementary staff in location

EMQ	
QFRS	
QPS	·
QAS	
Other agencies	

SOCIAL

7. Population

Deceased:			
Injured:			
Missing:	-		

8. Evacuations

Evacuation Centers Activated:	Bundaberg Show grounds (Opened for utilization by occupants of Riverdale Caravan Park in Bundaberg due to evacuation of caravan park from flooding.) Bundaberg Civic Centre is open as an evacuation centre and has 37 registered evacuees.
Numbers Registered at Centres:	37
Numbers Staying in Centres:	37
Origin:	Bundaberg

9. Community Recovery Centres

Locations:	 Bundaberg PCYC commences 02/01/2011 Outreach teams at North Burnett (14 staff, 7 teams) commenced today. Further outreach requirements being identified as areas open. Recovery staff have visited both the evacuation centre and caravan parks to provide information regarding hardship and
Opening hours:	9am-5pm
Numbers Utilising Centre:	
Issues	

10. Health

Public Health:	Nil - Gayndah water supply restored. Vector control emerging as an issue and is being addressed by QLD health at a state level. Both regional councils are addressing this issue locally. DDMG meeting Public Health rep briefed regarding the forthcoming mosquito and midge infestation at all flooded locations. LDMG and DDMG monitoring the situation
Mental Health:	Intrantitis 1 the and 1 a and

INFRASTRUCTURE

11. Transport (If roads, airstrips etc closed, include estimated time of opening)

Aviation:	n/a.
Rail:	n/a.
Road:	Numerous minor local roads in all areas closed due to localized flooding only. Bruce Highway at Currajong Crk 8km south of Gin Gin open one lane to all vehicles. Elliott River closed at Goodwood Road and Bundaberg-Gin Gin Road closed – access roads into Bundaberg City (Childers Road currently open). ** Unknown when these will re-open due to damage . ** Both bridge connecting North and South Bundaberg open.

*		×
Version – 2.1		Issued February 2009
Marine:	elsewhere due to Burnett F	at the Bundaberg Marina have been moored River heights and associated flooding issues. graph of the Burnett River to locate submerged en safe to do so.
Other:		
12. Structure	es	
Homes and Str	reets:	
Council:		
Government Offices:		
Schools:		
Hospitals:		
Dams:		
13. Services		
	ations out, include estimated	time of reconnection)
Telephone Net	work:	
Mobile Telepho	one Network:	
Radio (2-way):		
Broadcast Rad	lio / TV:	
Power		
(If power out,	include estimated time of red	connection)
Mains power:	*	Power at Bundaberg City is being load shared due to flooding of substations.
		Currently 210 customers in the Bundaberg RC are either without power or have unreliable power.
		Power supply interruption to South Bingera, Pine Creek (20 customers)

Ergon are working on issue expected to be reconnected end of tomorrow.

Auxiliary power:

4
een today.

ECONOMIC

14. INDUSTRY

xtent at this stage.	Sector:
	Sector:
	Finance:
ħ	Finance:

ENVIRONMENT

15. Environmental Impact

As part of the recovery process primary producers have been included in LDMG meetings to assist where required.

LOCAL ARRANGEMENTS

16. Updates to District / Local Contacts

Changes to Contacts:	
	The state of the s

Author: G A C MARCUS	Date: 01/01/2011	Time 1400hrs	Sign off: Supt. R. BOND	Date: 01/01/2011	Time: 1400hrs
Signature			Signature		
				9	

Issued February 2009



Disaster District Situation Report

To:	SDCC	From: Bundaberg DDC
CC:	Chief Supt, NCR	·

Date	Time	Sitrep No.
05/01/2011	1500hrs	9

SITUATION OVERVIEW

1. Summary of operations since last report

Water has fallen to normal tidal levels and most evacuees are able to return to their homes or have been housed elsewhere. Most businesses in the Bundaberg area have undertaken clean up with many operating for business today.

With the assistance of USAR houses have been assessed as part of the recovery process.

The Bundaberg recovery centre has been operating with over 500 families assessed and provided assistance. This Recovery centre will continue for the rest of the week with outreach services attending outlining communities within the Bundaberg area. Outreach services are also being conducted in North Burnett region.

For the vast majority of the North Burnett region flooding no longer exists with all major townships fully into the clean up and repair phase. There are a number of outlining properties that are still isolated due to flooded roads but they are self sufficient and are expected to be reconnected to community in the near future.

A full DDMG meeting was conducted today to discuss any exceptions with regards to the response phase and also to progress the recovery phase for both regional councils and lead agencies.

Both local councils are well into the recovery phase with the Bundaberg Regional Council having already compiled their recovery initiation plan.

By the end of this week it is envisaged that both regional councils will be in a position to take full control of recovery within their own boundaries having set up fully functional LDMG recovery groups with support from relevant government (ie DEEDI and DERM) and non government agencies (ie Agforce). Upon this occurring it is believed that the DDMG will take an over viewing and guidance role with regards to recovery and provide support when required.

The Bundaberg DDCC is still in the leaning forward level (1) phase.

2. Projected Operations for next reporting period

Burnett River levels are back to normal. USAR have completed their operations and are heading to the Central Region to assist with flooding in this area.

Page 1 of 8

Issued February 2009

Recovery will continue within both regional councils. The clean up will continue as well.

The Bundaberg DDCC will remain in the leaning forward level (1) phase.

DDC and Deputy DDC have travelled to Gayndah, Munduberra and Monto and met with LDMG members. The North Burnett LDMG is well into the recovery phase and appears to be handling the process well. This council will be compiling their recovery plan in accordance with the State Recovery Committee Governance Arrangements (draft). With support from State Government and non government departments at district level.

For both regional council areas there are no issues with the re-supply of cleaning goods, though the North Burnett LDMG are assessing their needs for additional high powered pressure cleaners. An RFA will be forwarded to Bundaberg DDMG if the need arises. DWP (Qbuild) are aware of this situation and possible request.

The DDMG will no longer conduct formal response meetings, however arrangements are in place for DDMG recovery committee meetings to occur.

3. Damage assessment overview

(Include brief Summary of effects)

North Burnett

Flooding has ceased in Mundubbera and Gayndah due to Burnett River heights falling significantly. Most flood waters have left this area and are still heading downstream in the direction of Bundaberg.

Roads have been repaired to a 'make safe' mode with further road works programmed over the long term, subject to NDRRA funding. Binjour, west of Gayndah, is under repair. Currently cataloging all road, bridge and recreational park damage which will be completed by the end of this week. Assistance may be sought with regards to the repair of these.

Basically all power has been restored to known faults. Water services have been restored and Mundubbera water is being tested on regular basis to ensure it meets health requirements.

RFAs received regarding Vector control with assistance being provided by Fraser Coast Regional council to the North Burnett area and by Moreton Bay Regional Council for the Bundaberg area.

Residents of uninsured houses in Mundubbera are seeking assistance regarding structural assessment with Qbuild attending to this request.

Burnett Highway - now open.

Perry - Ok, but isolated.

Monto - Ok

Biggenden - Ok

Mingo Crossing flooded and still closed expected to stay closed for a number of days.

Approximately 75 properties in the Boyne River, Auburn-Hawkwood, Stanmore, Beron-Derra, and Cattle Creek areas currently isolated due to flooded roads, but they are self sufficient and are expected to be reconnected to community in the near future.

State Support required.

QTMDR assisting regional councils with road works.

Page 2 of 8



Community Recovery has commenced in NBRC and BRC and will continue for the rest of the week.

QBuild - likely procurement issues (high powered pressure cleaners)

Qld Health - Population Health - for vector control and drinking water.

DEEDI - for DPI support to rural producers.

Possible consideration of inclusion of additional NDRRA services (concessional loans to primary producers) once exact impact to rural economy is assessed.

Bundaberg

A Burnett River height fallen to normal levels. Up to today USAR had conducted 332 inspections in Bundaberg City with outlining communities being assessed today.

The evacuees from the Bundaberg Civic Centre evacuation centre have been re-housed and the centre is now closed.

The majority of businesses affected by flooding in Bundaberg has reopened or has commenced the clean up process. Attended meeting held last night, called by Chamber of Commerce for affected business owners Bundaberg LDMG. Approx 150-200 business owners attended & were addressed by a range of Govt agencies, QPS, DoCS, rural adjustment, local council, etc. No significant issues raised during question time.

Bundaberg DDMG is now operating in the leaning forward phase (level 1). Due to the expectation of further rain and possible inundation remain in leaning forward.

All known power outages have been restored in this area.

Parts of Pine Creek still isolated.

Gin Gin

Bruce Highway open.

Goodnight Scrub area is still isolated with re-supplies being provided. Expected to re open in the next one to two days.

Parts of Bungadoo still isolated.

4. Property damage

a. Properties evacuated

Current reporting period:

Cumulative total: Over 500 – exact details will not be known due to large number of unknown self-evacuations.

b. Flood impact

External flooding – floodwaters have entered the external areas of the property / dwelling e.g. yard, field

Internal flooding – floodwaters have entered the internal areas of the property / dwelling e.g. habitable areas, commercial floor space



Issued February 2009

Property Type	Current reporting period		Cumulative total	
	External	Internal	External	Internal
High set dwelling				
(e.g. Queenslander)				
Low set dwelling			208	189
(e.g. concrete slab)				
Rural property				
(e.g. farm)				
Commercial property			74	59
(e.g. business)				

4. Media Issues

(Include brief details of any media related issues)

Regular media releases / interviews being conducted these are particularly focused with cleaning and recovery.

Constant media releases being broadcast in Wide Bay Burnett area.

Media reports have been generated and forwarded to police media and local media.

Recovery bases media releases are now the focus of the DDMG with several conducted today. The aim of these releases is to ensure community awareness of the commitment towards returning to normal conditions.

FACTS AND STATISTICS

5. SES Tasking

	Current reporting period			
Unit	No of Jobs Received	No of Jobs Completed	Internal Flooding	External Flooding
	· ·			

	Cumulative totals since current activation			ation
Unit	No of Jobs Received	No of Jobs Completed	Internal Flooding	External Flooding
			*	

Issued February 2009

Unit	Current reporting period		Cumulative totals	
	Turnouts	Volunteer hours	Turnouts	Volunteer hours

6. Supplementary staff in location

EMQ	
QFRS	
QPS	
QAS	
Other agencies	

SOCIAL

7. Population

Deceased:	
Injured:	
Missing:	

8. Evacuations

Evacuation Centers Activated:	Bundaberg Show grounds (Opened for utilization by occupants of Riverdale Caravan Park in Bundaberg due to evacuation of caravan park from flooding.) Bundaberg Civic Centre is closed with all evacuees re-housed.
Numbers Registered at Centres:	Nil
Numbers Staying in Centres:	Nil
Origin:	Bundaberg

Issued February 2009

9. Community Recovery Centres

Locations:	 Bundaberg PCYC and outreach surrounding Bundaberg. Outreach teams at North Burnett Further outreach requirements being identified as areas open. Recovery staff has visited both the evacuation centre and
	caravan parks to provide information regarding hardship and other assistance available.
Opening hours:	9am-5pm
Numbers Utilising	
Centre:	
Issues	

10. Health

Public Health:	North Burnett water services have been restored and Mundubbera water is being tested on regular basis to ensure it meets health requirements.		
-1	Vector control emerging as an issue and is being addressed by QLD health at a state level. Both regional councils are addressing this issue locally. DDMG meeting Public Health rep briefed regarding the forthcoming mosquito and midge infestation at all flooded locations. LDMG and DDMG monitoring the situation.		
Mental Health:	Qld health visited Mundubbera and Gayndah yesterday to identify any MHI.		

INFRASTRUCTURE

11. Transport

(If roads, airstrips etc closed, include estimated time of opening)

Aviation:	n/a.
ž	
Rail:	n/a.
Road:	Minor local roads in all areas closed due to localized flooding only.
9	Bruce Highway open.
	Goodwood Rd, Bundaberg closed due to significant road damage.
	Cedars Crossing at South Bingera closed due to flooding
	** Unknown when these will re-open due to damage . **

Version - 2.1	Issued February 2009
Marine:	Majority of boats moored at the Bundaberg Marina have been moored elsewhere due to Burnett River heights and associated flooding issues. MSQ will conduct a hydrograph of the Burnett River to locate submerged boats. Expect to arrive Thursday. Bundaberg Port closed an anticipated to open next week at the earliest. Navigational beacons missing from Burnett river due to flooding. Hervey Bay water police are requested to patrol Burnett river for the remainder of this week to discourage looting from marooned boats.
Other:	

12. Structures

Homes and Streets:				
Council:	•			
Government				
Offices:			*	
Schools:			 	
Hospitals:				
Dams:		a a		

13. Services

Communications					
(If communications out, include estimated time of reconnection)					
Telephone Network:	·				
Mobile Telephone Network:					
Radio (2-way):					
Broadcast Radio / TV:					
Power					
(If power out, include estimated time of recoil	nnection)				
Mains power:	All known power faults restored.				
Auxiliary power:					
Public Transport					
Water					
North Burnett LDMG	Gayndah OK. Munduberra ok.				

Version – 2.1	Issued February 2009		
Sewerage			

ECONOMIC

14. INDUSTRY

Sector:	Dairy, Citrus, Cane, Fishing and small crops industries throughout the Bundaberg and North Burnett regions have been impacted with assessments being conducted by relevant agencies.
Sector:	
Finance:	

ENVIRONMENT

15. Environmental Impact

As part of the recovery process primary producers have been included in LDMG meetings to assist where required. Recovery lead agencies (DEEDI and DERM) are engaged in negotiation with primary producers in this regard.

LOCAL ARRANGEMENTS

16. Updates to District / Local Contacts

Changes to Contacts:	,	
	the second secon	

Author: G A C MARCUS	Date: 05/01/2011	Time 1400hrs	Sign off: Supt. R. BOND	Date: 05/01/2011	Time: 1400hrs
Signature			Signature		



Disaster District Situation Report

To:	SDCC	From: Bundaberg DDC	
CC:	Chief Supt, NCR		

Date	Time	Sitrep No.
06/01/2011	0900hrs	10

SITUATION OVERVIEW

1. Summary of operations since last report

Water has fallen to normal tidal levels and all evacuees have returned to their homes or have been housed elsewhere.

Bundaberg businesses are still undertaking clean up with more opening for business today.

With the assistance of USAR houses have been assessed as part of the recovery process.

The Bundaberg recovery centre has been operating with about 600 families assessed and provided assistance. This Recovery centre will continue for the rest of the week with outreach services attending outlining communities within the Bundaberg area. Outreach services are also being conducted in North Burnett region.

For the vast majority of the North Burnett region flooding no longer exists with all major townships fully into the clean up and repair phase. A RFA is being drafted for the supply of high powered pressure cleaners to Mundubbera. There are a number of outlining properties that are still isolated due to flooded roads but they are self sufficient and are expected to be reconnected to community in the near future.

A full DDMG meeting was conducted on Tuesday 04/01/2011 to discuss any exceptions with regards to the response phase and also to progress the recovery phase for both regional councils and lead agencies.

Both local councils are well into the recovery phase with the Bundaberg Regional Council having already compiled their recovery initiation plan. Bundaberg Mayor Piefynch arrived back in Bundaberg from an overseas trip and met with the DDC and LDMG members at 12:30hrs. Full briefing provided regarding the response and current status of recovery operations.

By the end of this week it is envisaged that both regional councils will be in a position to take full control of recovery within their own boundaries having set up fully functional LDMG recovery groups with support from relevant government (ie DEEDI and DERM) and non government agencies (ie Agforce). Upon this occurring it is believed that the DDMG will take an over viewing and guidance role with regards to recovery and provide support when required.

The Bundaberg DDCC is still in the leaning forward level (1) phase.

2. Projected Operations for next reporting period

Burnett River levels at Bundaberg are back to normal. USAR have completed their operations and are heading to the Central Region to assist with flooding in this area.

Recovery, including clean up, will continue.

LDMG members for both regional councils have been met. Both are well into the recovery phase and appear to be handling the process well. The Bundaberg Regional Council have compiled their formal Recovery Plan in accordance with the State Recovery Committee Governance Arrangements (draft). The North Burnett Regional Council are compiling their recovery plan. Support is being provided to both councils from State Government and non government departments at district level.

There are no major issues with the re-supply of cleaning goods, though the North Burnett LDMG are drafting a RFA for additional high powered pressure cleaners. DWP (Qbuild) are aware of this RFA and are already addressing it. Bundaberg LDMG have stockpiles of disinfectant and sanitizing agent which is being made available to all affected households as it has been ascertained that householders themselves wish to attend to the detail cleaning of their residences. All affected households have been doorknocked again yesterday and today and clear information regarding hygiene and health provided both verbally and by flyer.

Request through DDMG to Biosecurity for permission to use vermin poison blocks not generally approved for domestic use. The blocks are to eradicate rats and mice displaced by the floods and appearing more frequently in settled areas.

The DDMG have formalized a DDMG Recovery Committee with meetings occurring. This committee will ensure LDMGs are adequately managing the response process.

The Bundaberg DDCC will remain in the leaning forward level (1) phase and are responding to advice sought and any RFAs generated from North Burnett and Bundaberg.

Whilst consideration was made to request to end the disaster declaration operating for Bundaberg district, recent BoM forecasting has indicated a further substantial rain event lasting up to the next 4 days. In consideration of that advice, the declaration will remain in place in expectation of further use of powers.

3. Damage assessment overview

(Include brief Summary of effects)

North Burnett

Flooding - Has ceased in most areas, but approximately 75 properties in the Boyne River, Auburn-Hawkwood, Stanmore, Beron-Derra, and Cattle Creek areas currently isolated due to flooded roads, but they are self sufficient and are expected to be reconnected to community in the near future. Mingo Crossing flooded and still closed expected to stay closed for a number of days.

Roads - Repaired to a 'make safe' mode with further road works programmed over the long term, subject to NDRRA funding. Binjour, west of Gayndah, is under repair. Currently cataloging road, bridge and recreational park damage which will be completed by the end of this week. Assistance may be sought with regards to the repair of these.

Housing - Okay

Electricity - Power has been restored to known faults.

Water - Services have been restored and Mundubbera water is being tested on regular basis to ensure it meets health requirements.

Sewerage - Okay.

Health - RFA received regarding Vector control with assistance being provided by Fraser Coast

Regional Council.

Buildings - Residents of uninsured houses in Mundubbera are seeking assistance regarding structural assessment with Qbuild attending to this request.

Recovery Centre – Outreach services being provided and will remain for the remainder of this week. **Rivers** – No issues at this time.

Clean Up - No major issues, though the North Burnett LDMG are drafting a RFA for additional high powered pressure cleaners. DWP (Qbuild) are aware of this RFA and are already addressing it.

Communications – Temporary telecommunications cable currently in place at Bundaberg, which supports communities in the NBRC area. Permanent placement of this cable 1st priority for Telstra in Bundaberg. To mitigate this problem Telstra are canvassing with DTMR the permanent attachment of this cable to the Burnett Traffic Bridge in Bundaberg.

Security - No issues at this time.

Media – Community planning/mitigation and preparation being promoted by QPS and council. Focus on preparation for possible flooding, with storm/cyclone season still active.

Bundaberg

Flooding - A Burnett River height fallen to normal levels. 11 properties in Monduran area are still isolated due to Kolan River heights, but they are self sufficient and are expected to be reconnected to community in the near future. With increased storm & rain forecast for the remainder of this week, SES have received large request for sandbags from Bundaberg community. RFA processed for additional 300 sandbags to Bundaberg SES.

Roads - Repaired to a 'make safe' mode with further road works programmed over the long term, subject to NDRRA funding. Bruce Highway is open. Cedars Crossing at South Bingera closed due to flooding.

Housing - The evacuees from the Bundaberg Civic Centre evacuation centre have been re-housed and the centre is now closed.

Electricity - Power has been restored to known faults.

Water - Okay.

Sewerage - Okay.

Health - RFA received regarding Vector control with assistance being provided by Moreton Bay Regional Council.

Buildings – Okay. Up to today USAR had conducted 332 inspections in Bundaberg City with outlining communities being assessed today. Bbusinesses affected by flooding in Bundaberg are reopening or are in the clean up process. Attended meeting held Tuesday night, called by Chamber of Commerce for affected business owners. Approx 150-200 business owners attended & were addressed by a range of Govt agencies, QPS, DoCS, rural adjustment, local council, etc. No significant issues raised during question time.

Recovery Centre – Recovery Centre and outreach services being provided and will remain for the remainder of this week. About 600 families assessed and provided assistance.

Rivers – MSQ to conduct a hydrograph of the Burnett River commencing Thursday to locate submerged boats. Bundaberg Port closed and anticipated to open next week at the earliest. Navigational beacons missing from Burnett river due to flooding. Bundaberg Port Authority salvage tug boat being utilized to tow marooned boats off the banks of the Burnett Rivers. Possibility of a RFA for additional salvage tug boat to assist around 24/01/2011 (next high tides) is all marooned boats cannot be salvaged. Boating and Fisheries Patrol accompanied by local police and Hervey Bay Water Police patrolling Burnett River for the remainder of this week to discourage opportunistic stealing from marooned boats.

Property suspected of being stolen was located in a small vessel by marine patrols, and persons detained. Information has also identified occupants of a boat suspected of theft of anchor chain. Persons have been identified and action is being taken. Investigations with regard to both matters is continuing.

Council currently attending to extensive clean up of the environs of the Mid Town Marina in Bundaberg CBD due to the extensive infrastructure damage.

Clean Up - No significant issues.

Communications – Temporary telecommunications cable currently in place, which supports northern and western communities. Permanent placement of this cable 1st priority for Telstra in Bundaberg. To mitigate this problem Telstra are canvassing with DTMR the permanent attachment



of this cable to the Burnett Traffic Bridge in Bundaberg.

Security – No issues at this time. Increased police presence to prevent opportunistic stealing from unoccupied flood affected houses.

Media – Community planning/mitigation and preparation being promoted by QPS and council. Focus on preparation for possible flooding, with storm/cyclone season still active.

Infrastructure damage- Whilst assessment has not been completed, at a meeting with Bundabeg Regional Council today they conservatively put damage to council roads and infrastructure at over \$17,000,000. Further detailed analysis is continuing and it is apparent that the final costs will be significantly higher.

State Support required:

- QTMDR assisting regional councils with road works.
- DoCS assiting with Community Recovery.
- · QBuild procurement of high powered pressure cleaners for NBRC and SES sandbags.
- Qld Health Population Health for vector control and drinking water.
- DEEDI for DPI support to rural producers. NDRRA services provided (concessional loans to primary producers).

Bundaberg DDMG is now operating in the leaning forward phase (level 1). Due to the expectation of further rain and possible inundation remain in leaning forward.

4. Property damage

a. Properties evacuated

Current reporting period:

Cumulative total: Over 500 – exact details will not be known due to large number of unidentified self-evacuations.

b. Flood impact

External flooding – floodwaters have entered the external areas of the property / dwelling.e.g. yard, field

Internal flooding – floodwaters have entered the internal areas of the property / dwelling e.g. habitable areas, commercial floor space

Property Type	Current reporting period		Cumulative total	
	External	Internal	External	Internal
High set dwelling (e.g. Queenslander)				
Low set dwelling (e.g. concrete slab)			208	189
Rural property (e.g. farm)				
Commercial property (e.g. business)			74	59

4. Media Issues

(Include brief details of any media related issues)

Regular media releases / interviews being conducted these are particularly focused with cleaning and recovery.

Constant media releases being broadcast in Wide Bay Burnett area.

Media reports have been generated and forwarded to police media and local media.

Recovery bases media releases are now the focus of the DDMG with several conducted today. The aim of these releases is to ensure community awareness of the commitment towards returning to normal conditions.

FACTS AND STATISTICS

5. SES Tasking

		Current repo	rting period	
Unit	No of Jobs Received	No of Jobs Completed	Internal Flooding	External Flooding
(*)				

Cum	ulative totals sin	ce current activ	ation
No of Jobs Received	No of Jobs Completed	Internal Flooding	External Flooding
			*
	2		
	No of Jobs	No of Jobs No of Jobs	TOTAL STATE OF STATES AND AN AND AN AND AN AND AN AND AN AND AND

Unit	Current reporting period		Cumulative total	
	Turnouts	Volunteer hours	Turnouts	Volunteer hours

6. Supplementary staff in location

EMQ	
QFRS	
QPS	

1/	2 4	r
Version	- 2.	

Issued February 200	uary 200	brua	-e	ed	Issu	
---------------------	----------	------	----	----	------	--

QAS	
Other agencies	

SOCIAL

7. Population

Deceased:	Nil	
Injured:		
Missing:	Nil	

8. Evacuations

Evacuation Centers Activated:	Bundaberg Show grounds (opened for utilization by occupants of Riverdale Caravan Park in Bundaberg due to evacuation of caravan park from flooding). Bundaberg Civic Centre is closed with all evacuees re-housed.
Numbers Registered at Centres:	Nil
Numbers Staying in Centres:	Nil
Origin:	Bundaberg

9. Community Recovery Centres

Locations:	Bundaberg PCYC and outreach surrounding Bundaberg. Outreach teams at North Burnett
Opening hours:	9am-5pm
Numbers Utilising Centre:	Approximately 600
Issues	Nil.

10. Health

Issued February 2009

Mundubbera (North Burnett Region) water is being tested on regular basis to ensure it meets health requirements. Vector control emerging as an issue and is being addressed by QLD health at a state level. Both regional councils are addressing this issue locally. DDMG meeting Public Health rep briefed regarding the forthcoming mosquito and midge infestation at all flooded locations. LDMG and DDMG monitoring the situation. RFAs received regarding Vector control with assistance being provided by Fraser Coast &Moreton Bay Regional Council.
Qld health visited Mundubbera and Gayndah Tuesday to identify any MHI.

INFRASTRUCTURE

11. Transport (If roads, airstrips etc closed, include estimated time of opening)

Aviation:	n/a.
Rail:	n/a.
Road:	Repaired to a 'make safe' mode with further road works programmed over the
Roau.	long term, subject to NDRRA funding. Bruce Highway is open. Binjour, west of Gayndah, is under repair. Currently cataloging road, bridge and recreational park damage which will be completed by the end of this week. Assistance may be sought with regards to the repair of these.
	Goodwood Rd, Bundaberg closed due to significant road damage.
	Cedars Crossing at South Bingera closed due to flooding.
	Rosedale Road 7km north of Agnes Water closed due to significant damage to bridge foundations. Anticipate bridge will be under repair for 7-14 days.
Marine:	MSQ to conduct a hydrograph of the Burnett River commencing Thursday to locate submerged boats. Bundaberg Port closed and anticipated to open next week at the earliest. Navigational beacons missing from Burnett river due to flooding. Bundaberg Port Authority salvage tug boat being utilized to tow marooned boats off the banks of the Burnett Rivers. Possibility of a RFA for additional salvage tug boat to assist around 24/01/2011 (next high tides) is all marooned boats cannot be salvaged. Hervey Bay Water Police patrolling Burnett River for the remainder of this week to discourage opportunistic stealing from marooned boats.
Other:	

12. Structures

Version - 2	2.1	Issued February 2009		
Homes ar	d Streets:			
Council:				
Governme	ent			
Offices:				
Schools:				
Hospitals:				
Dams:				
13. Serv	ices			
Commun				
		imated time of reconnection)		
releptions	e Network:			
Mobile Te	lephone Network:			
Radio (2-v	vay):			
Broadcast	Radio / TV:			
Power				
(If power	out, include estimated tim	e of reconnection)		
Mains pov		All known power faults restored.		
Auxiliary p	ower:			
Public Tr	ansport			
Water				
Sewerag	е			
ECON	OMIC			
14. INDU	JSTRY			
Sector:	Dairy, Citrus, Cane, Grape, Fishing and small crops industries throughout the Bundaberg and North Burnett regions have been impacted with assessments being conducted by relevant agencies.			
Sector:				
Finance:				

Issued February 2009

ENVIRONMENT

15. Environmental Impact

As part of the recovery process primary producers have been included in LDMG meetings to assist where required. Recovery lead agencies (DEEDI and DERM) are engaged in negotiation with primary producers in this regard.

LOCAL ARRANGEMENTS

16. Updates to District / Local Contacts

Changes to Contacts:				

Author: G A C MARCUS	Date: 06/01/2011	Time 0900hrs	Sign off: Supt. R. BOND	Date: 06/01/2011	Time: 0900hrs
Signature			Signature		



Disaster District Situation Report

То:	SDCC	From: Bundaberg DDC
CC:	Chief Supt, NCR	

Date	Time	Sitrep No.
06/01/2011	0900hrs	10

SITUATION OVERVIEW

1. Summary of operations since last report

Water has fallen to normal tidal levels and all evacuees have returned to their homes or have been housed elsewhere.

Bundaberg businesses are still undertaking clean up with more opening for business today.

With the assistance of USAR houses have been assessed as part of the recovery process.

The Bundaberg recovery centre has been operating with about 600 families assessed and provided assistance. This Recovery centre will continue for the rest of the week with outreach services attending outlining communities within the Bundaberg area. Outreach services are also being conducted in North Burnett region.

For the vast majority of the North Burnett region flooding no longer exists with all major townships fully into the clean up and repair phase. A RFA is being drafted for the supply of high powered pressure cleaners to Mundubbera. There are a number of outlining properties that are still isolated due to flooded roads but they are self sufficient and are expected to be reconnected to community in the near future.

A full DDMG meeting was conducted on Tuesday 04/01/2011 to discuss any exceptions with regards to the response phase and also to progress the recovery phase for both regional councils and lead agencies.

Both local councils are well into the recovery phase with the Bundaberg Regional Council having already compiled their recovery initiation plan. Bundaberg Mayor Piefynch arrived back in Bundaberg from an overseas trip and met with the DDC and LDMG members at 12:30hrs. Full briefing provided regarding the response and current status of recovery operations.

By the end of this week it is envisaged that both regional councils will be in a position to take full control of recovery within their own boundaries having set up fully functional LDMG recovery groups with support from relevant government (ie DEEDI and DERM) and non government agencies (ie Agforce). Upon this occurring it is believed that the DDMG will take an over viewing and guidance role with regards to recovery and provide support when required.

The Bundaberg DDCC is still in the leaning forward level (1) phase.



2. Projected Operations for next reporting period

Burnett River levels at Bundaberg are back to normal. USAR have completed their operations and are heading to the Central Region to assist with flooding in this area.

Recovery, including clean up, will continue.

LDMG members for both regional councils have been met. Both are well into the recovery phase and appear to be handling the process well. The Bundaberg Regional Council have compiled their formal Recovery Plan in accordance with the State Recovery Committee Governance Arrangements (draft). The North Burnett Regional Council are compiling their recovery plan. Support is being provided to both councils from State Government and non government departments at district level.

There are no major issues with the re-supply of cleaning goods, though the North Burnett LDMG are drafting a RFA for additional high powered pressure cleaners. DWP (Qbuild) are aware of this RFA and are already addressing it. Bundaberg LDMG have stockpiles of disinfectant and sanitizing agent which is being made available to all affected households as it has been ascertained that householders themselves wish to attend to the detail cleaning of their residences. All affected households have been doorknocked again yesterday and today and clear information regarding hygiene and health provided both verbally and by flyer.

Request through DDMG to Biosecurity for permission to use vermin poison blocks not generally approved for domestic use. The blocks are to eradicate rats and mice displaced by the floods and appearing more frequently in settled areas.

The DDMG have formalized a DDMG Recovery Committee with meetings occurring. This committee will ensure LDMGs are adequately managing the response process.

The Bundaberg DDCC will remain in the leaning forward level (1) phase and are responding to advice sought and any RFAs generated from North Burnett and Bundaberg.

Whilst consideration was made to request to end the disaster declaration operating for Bundaberg district, recent BoM forecasting has indicated a further substantial rain event lasting up to the next 4 days. In consideration of that advice, the declaration will remain in place in expectation of further use of powers.

3. Damage assessment overview

(Include brief Summary of effects)

North Burnett

Flooding - Has ceased in most areas, but approximately 75 properties in the Boyne River, Auburn-Hawkwood, Stanmore, Beron-Derra, and Cattle Creek areas currently isolated due to flooded roads, but they are self sufficient and are expected to be reconnected to community in the near future. Mingo Crossing flooded and still closed expected to stay closed for a number of days.

Roads - Repaired to a 'make safe' mode with further road works programmed over the long term, subject to NDRRA funding. Binjour, west of Gayndah, is under repair. Currently cataloging road, bridge and recreational park damage which will be completed by the end of this week. Assistance may be sought with regards to the repair of these.

Housing - Okay

Electricity - Power has been restored to known faults.

Water - Services have been restored and Mundubbera water is being tested on regular basis to ensure it meets health requirements.

Sewerage - Okav.

Health - RFA received regarding Vector control with assistance being provided by Fraser Coast

Regional Council.

Buildings - Residents of uninsured houses in Mundubbera are seeking assistance regarding structural assessment with Qbuild attending to this request.

Recovery Centre – Outreach services being provided and will remain for the remainder of this week. **Rivers** – No issues at this time.

Clean Up - No major issues, though the North Burnett LDMG are drafting a RFA for additional high powered pressure cleaners. DWP (Qbuild) are aware of this RFA and are already addressing it.

Communications – Temporary telecommunications cable currently in place at Bundaberg, which supports communities in the NBRC area. Permanent placement of this cable 1st priority for Telstra in Bundaberg. To mitigate this problem Telstra are canvassing with DTMR the permanent attachment of this cable to the Burnett Traffic Bridge in Bundaberg.

Security - No issues at this time.

Media – Community planning/mitigation and preparation being promoted by QPS and council. Focus on preparation for possible flooding, with storm/cyclone season still active.

Bundaberg

Flooding - A Burnett River height fallen to normal levels. 11 properties in Monduran area are still isolated due to Kolan River heights, but they are self sufficient and are expected to be reconnected to community in the near future. With increased storm & rain forecast for the remainder of this week, SES have received large request for sandbags from Bundaberg community. RFA processed for additional 300 sandbags to Bundaberg SES.

Roads - Repaired to a 'make safe' mode with further road works programmed over the long term, subject to NDRRA funding. Bruce Highway is open. Cedars Crossing at South Bingera closed due to flooding.

Housing - The evacuees from the Bundaberg Civic Centre evacuation centre have been re-housed and the centre is now closed.

Electricity - Power has been restored to known faults.

Water - Okay.

Sewerage - Okay.

Health - RFA received regarding Vector control with assistance being provided by Moreton Bay Regional Council.

Buildings – Okay. Up to today USAR had conducted 332 inspections in Bundaberg City with outlining communities being assessed today. Bbusinesses affected by flooding in Bundaberg are reopening or are in the clean up process. Attended meeting held Tuesday night, called by Chamber of Commerce for affected business owners. Approx 150-200 business owners attended & were addressed by a range of Govt agencies, QPS, DoCS, rural adjustment, local council, etc. No significant issues raised during question time.

Recovery Centre – Recovery Centre and outreach services being provided and will remain for the remainder of this week. About 600 families assessed and provided assistance.

Rivers – MSQ to conduct a hydrograph of the Burnett River commencing Thursday to locate submerged boats. Bundaberg Port closed and anticipated to open next week at the earliest. Navigational beacons missing from Burnett river due to flooding. Bundaberg Port Authority salvage tug boat being utilized to tow marooned boats off the banks of the Burnett Rivers. Possibility of a RFA for additional salvage tug boat to assist around 24/01/2011 (next high tides) is all marooned boats cannot be salvaged. Boating and Fisheries Patrol accompanied by local police and Hervey Bay Water Police patrolling Burnett River for the remainder of this week to discourage opportunistic stealing from marooned boats.

Property suspected of being stolen was located in a small vessel by marine patrols, and persons detained. Information has also identified occupants of a boat suspected of theft of anchor chain. Persons have been identified and action is being taken. Investigations with regard to both matters is continuing.

Council currently attending to extensive clean up of the environs of the Mid Town Marina in Bundaberg CBD due to the extensive infrastructure damage.

Clean Up - No significant issues.

Communications – Temporary telecommunications cable currently in place, which supports northern and western communities. Permanent placement of this cable 1st priority for Telstra in Bundaberg. To mitigate this problem Telstra are canvassing with DTMR the permanent attachment



of this cable to the Burnett Traffic Bridge in Bundaberg.

Security – No issues at this time. Increased police presence to prevent opportunistic stealing from unoccupied flood affected houses.

Media – Community planning/mitigation and preparation being promoted by QPS and council. Focus on preparation for possible flooding, with storm/cyclone season still active.

Infrastructure damage- Whilst assessment has not been completed, at a meeting with Bundabeg Regional Council today they conservatively put damage to council roads and infrastructure at over \$17,000,000. Further detailed analysis is continuing and it is apparent that the final costs will be significantly higher.

State Support required:

- QTMDR assisting regional councils with road works.
- DoCS assiting with Community Recovery.
- QBuild procurement of high powered pressure cleaners for NBRC and SES sandbags.
- Qld Health Population Health for vector control and drinking water.
- DEEDI for DPI support to rural producers. NDRRA services provided (concessional loans to primary producers).

Bundaberg DDMG is now operating in the leaning forward phase (level 1). Due to the expectation of further rain and possible inundation remain in leaning forward.



a. Properties evacuated

Current reporting period:

Cumulative total: Over 500 – exact details will not be known due to large number of unidentified self-evacuations.

b. Flood impact



External flooding – floodwaters have entered the external areas of the property / dwelling e.g. yard, field

Internal flooding – floodwaters have entered the internal areas of the property / dwelling e.g. habitable areas, commercial floor space

Property Type	Current reporting period		Cumulative total	
	External	Internal	External	Internal
High set dwelling				
(e.g. Queenslander)				
Low set dwelling			208	189
(e.g. concrete slab)				
Rural property		6		
(e.g. farm)				
Commercial property			74	59
(e.g. business)			×	

4. Media Issues

(Include brief details of any media related issues)

Regular media releases / interviews being conducted these are particularly focused with cleaning and recovery.

Constant media releases being broadcast in Wide Bay Burnett area.

Media reports have been generated and forwarded to police media and local media.

Recovery bases media releases are now the focus of the DDMG with several conducted today. The aim of these releases is to ensure community awareness of the commitment towards returning to normal conditions.

FACTS AND STATISTICS

5. SES Tasking

	Current reporting period			
Unit	No of Jobs Received	No of Jobs Completed	Internal Flooding	External Flooding
P				
			-	

	Cumulative totals since current activation			
Unit	No of Jobs Received	No of Jobs Completed	Internal Flooding	External Flooding
				-

Unit	Current reporting period		Cumulative totals	
	Turnouts	Volunteer hours	Turnouts	Volunteer hours

6. Supplementary staff in location

EMQ	
QFRS	
QPS	

issued February 2009	

SOCIAL

7. Population

Deceased:	Nil .	
Injured:		
Missing:	Nil	

8. Evacuations

Evacuation Centers Activated:	Bundaberg Show grounds (opened for utilization by occupants of Riverdale Caravan Park in Bundaberg due to evacuation of caravan park from flooding). Bundaberg Civic Centre is closed with all evacuees re-housed.
Numbers Registered at Centres:	Nil
Numbers Staying in Centres:	Nil
Origin:	Bundaberg

9. Community Recovery Centres

Locations:	Bundaberg PCYC and outreach surrounding Bundaberg. Outreach teams at North Burnett
Opening hours:	9am-5pm
Numbers Utilising	Approximately 600
Centre:	· ·
Issues	Nil.

10. Health

Issued February 2009

	,,,,,,,,,,
Public Health:	Mundubbera (North Burnett Region) water is being tested on regular basis to ensure it meets health requirements. Vector control emerging as an issue and is being addressed by QLD health at a state level. Both regional councils are addressing this issue locally. DDMG meeting Public Health rep briefed regarding the forthcoming mosquito and midge infestation at all flooded locations. LDMG and DDMG monitoring the situation. RFAs received regarding Vector control with assistance being provided by Fraser Coast &Moreton Bay Regional Council.
Mental Health:	Qld health visited Mundubbera and Gayndah Tuesday to identify any MHI.
	1

INFRASTRUCTURE

11. Transport (If roads, airstrips etc closed, include estimated time of opening)

Aviation:	n/a.
Rail:	n/a.
Road:	Repaired to a 'make safe' mode with further road works programmed over the long term, subject to NDRRA funding. Bruce Highway is open. Binjour, west of Gayndah, is under repair. Currently cataloging road, bridge and recreational park damage which will be completed by the end of this week. Assistance may be sought with regards to the repair of these. Goodwood Rd, Bundaberg closed due to significant road damage.
	Cedars Crossing at South Bingera closed due to flooding.
	Rosedale Road 7km north of Agnes Water closed due to significant damage to bridge foundations. Anticipate bridge will be under repair for 7-14 days.
Marine:	MSQ to conduct a hydrograph of the Burnett River commencing Thursday to locate submerged boats. Bundaberg Port closed and anticipated to open next week at the earliest. Navigational beacons missing from Burnett river due to flooding. Bundaberg Port Authority salvage tug boat being utilized to tow marooned boats off the banks of the Burnett Rivers. Possibility of a RFA for additional salvage tug boat to assist around 24/01/2011 (next high tides) is all marooned boats cannot be salvaged. Hervey Bay Water Police patrolling Burnett River for the remainder of this week to discourage opportunistic stealing from marooned boats.
Other:	•

12. Structures

Version – 2.1		Issued February 2009
Homes and Str	eets:	
Council:		
Government		
Offices:		
Schools:		
Hospitals:		
Dams:		·
13. Services		
Communicat		
	ations out, include estimated tin	ne of reconnection)
Telephone Net	work:	
Mobile Telepho	one Network:	
Radio (2-way):		
Broadcast Rad	io / TV:	
Power	1	
(If power out,	include estimated time of recor	nnection)
Mains power:		All known power faults restored.
Auxiliary power		<u> </u>
Public Trans	port	
Water		
Water		
Sewerage		
E E	9 ef	e =
ECONOM	IC .	
ECONOM	ic .	
14. INDUSTR	RY	
Sector:		ng and small crops industries throughout the ions have been impacted with assessments noies.
Sector:		
Finance:		2
		- 400 - 000

Issued February 2009

ENVIRONMENT

15. Environmental Impact

As part of the recovery process primary producers have been included in LDMG meetings to assist where required. Recovery lead agencies (DEEDI and DERM) are engaged in negotiation with primary producers in this regard.

LOCAL ARRANGEMENTS

16. Updates to District / Local Contacts

Changes to Contacts:	1		

Date: 06/01/2011	Time 0900hrs	Sign off: Supt. R. BOND	Date: 06/01/2011	Time: 0900hrs
		Signature	543	
	06/01/2011	06/01/2011 0900hrs	00001110	July 1



Disaster District Situation Report

To:	SDCC	From: Bundaberg DDC
CC:	Chief Supt, NCR	
CC:	Chief Supt, NCR	

Date	Time	Sitrep No.	
07/01/2011	0900hrs	11	

SITUATION OVERVIEW

1. Summary of operations since last report

Water has fallen to normal tidal levels and all evacuees have returned to their homes or have been housed elsewhere. Bundaberg businesses are undertaking clean up with more opening for business each day.

The Bundaberg DDMG is now fully into the recovery phase.

The Bundaberg recovery centre has been operating since Sunday 02/01/2011 with about 764 families assessed and provided assistance. This Recovery centre will continue for the rest of the week with outreach services attending outlining communities within the Bundaberg area. Outreach services are also being conducted in North Burnett region.

Both local councils are well into the recovery phase with the Bundaberg Regional Council having already compiled their recovery initiation plan.

Council and district level government recovery meetings and actions have commenced.

By the end of this week it is envisaged that both regional councils will be in a position to take full control of recovery within their own boundaries having set up fully functional LDMG recovery groups with support from relevant government (ie DEEDI and DERM) and non government agencies (ie Agforce). Upon this occurring it is believed that the DDMG will take an over viewing and guidance role with regards to recovery and provide support when required.

The Bundaberg DDCC is still in the leaning forward level (1) phase.

2. Projected Operations for next reporting period

Attendance at Regional Council and government recovery meetings.

Responding to Requests for Assistance for both Regional Councils (i.e. North Burnett LDMG RFA for additional high powered pressure cleaners. Bundaberg DDMG RFA for permission to use vermin poison blocks not generally approved for domestic use).

Monitoring of cleanings processes.



Issued February 2009

Whilst consideration was made to request to end the disaster declaration operating for Bundaberg district, recent BoM forecasting has indicated a further substantial rain event lasting up to the next 4 days. In consideration of that advice, the declaration will remain in place in expectation of further use of powers.

Community planning/mitigation and preparation being promoted through media by QPS and council. Focus on preparation for possible flooding, with storm/cyclone season still active.

3. Damage assessment overview

(Include brief Summary of effects)

North Burnett

HUMAN/SOCIAL RECOVERY:

- Recovery Centre Outreach services being provided and will remain for the remainder of this
 week.
- Security No issues at this time.
- Health RFA received regarding Vector control with assistance being provided by Fraser Coast Regional Council.
- Flooding Has ceased in most areas, but approximately 30 properties in the Boyne River, area currently isolated due to flooded roads, but they are self sufficient and are expected to be reconnected to community in the near future.

ECONOMIC RECOVERY:

- Meetings being conducted by Regional Council with local business and agricultural stakeholders with a view to gathering full impact assessment.
- Impact assessment also being conducted for government and non-government infrastructure.
- · Insurance agencies assisting local community.

INFRASTRUCTURE RECOVERY:

- Roads Repaired to a 'make safe' mode with further road works programmed over the long term, subject to NDRRA funding. Binjour, west of Gayndah, is under repair. Currently cataloging road, bridge and recreational park damage which will be completed by the end of this week. Assistance may be sought with regards to the repair of these.
- Housing Okay
- . Electricity Power has been restored to known faults.
- Water Services have been restored and Mundubbera water is being tested on regular basis to ensure it meets health requirements.
- Sewerage Okay.
- **Buildings** Residents of uninsured houses in Mundubbera are seeking assistance regarding structural assessment with Qbuild attending to this request.
- Clean Up No major issues, though the North Burnett LDMG are drafting a RFA for additional high powered pressure cleaners. DWP (Qbuild) are aware of this RFA and are already addressing it.
- Communications Temporary telecommunications cable currently in place at Bundaberg, which supports communities in the NBRC area. Permanent placement of this cable 1st priority for Telstra in Bundaberg. To mitigate this problem Telstra are canvassing with DTMR the permanent attachment of this cable to the Burnett Traffic Bridge in Bundaberg.

ENVIRONMENTAL RECOVERY

- Rivers No issues at this time.
- Impact assessment Currently being conducted.

Bundaberg

HUMAN/SOCIAL RECOVERY:

- Recovery Centre Recovery Centre and outreach services being provided and will remain for the remainder of this week. About 764 families assessed and provided assistance.
- Security No significant issues at this time. Increased police patrols of both unoccupied
 houses and marooned boats to prevent opportunistic stealing. Property suspected of being
 stolen was located in a small vessel by marine patrols, and persons detained. Information has
 also identified occupants of a boat suspected of theft of anchor chain. Persons have been
 identified and action is being taken. Investigations with regard to both matters are continuing.
- Health RFA processed regarding Vector control with assistance being provided by Moreton Bay Regional Council. RFA forwarded to SDCC re packaging and labeling of rodent baits.
- Flooding A Burnett River height fallen to normal levels. With increased storm & rain forecast
 for the remainder of this week, SES have received large request for sandbags from Bundaberg
 community. Additional 300 sandbags provided to Bundaberg SES.

ECONOMIC RECOVERY:

- Meetings being conducted by Regional Council with local business and agricultural stakeholders with a view to gather full impact assessment.
- Impact assessment also being conducted for government and non-government infrastructure.
- Insurance agencies assisting local community.

INFRASTRUCTURE RECOVERY:

- Roads Repaired to a 'make safe' mode with further road works programmed over the long term, subject to NDRRA funding. Bruce Highway is open. Cedars Crossing at South Bingera closed due to flooding.
- Housing The evacuees from the Bundaberg Civic Centre evacuation centre have been rehoused and the centre is now closed. These evacuated houses are still being cleaned and repaired to safe mode.
- Electricity Power has been restored to known faults.
- Water Okay.
- Sewerage Okay.
- Buildings Okay. Up to today USAR had conducted 332 inspections in Bundaberg City with
 outlining communities being assessed today. Businesses affected by flooding in Bundaberg are
 reopening or are in the clean up process. Meeting held today by LDMG to assist with impact
 assessment and to provide further guidance and assistance to local businesses.
- Clean Up No significant issues. Council currently attending to extensive clean up of the environs of the Mid Town Marina in Bundaberg CBD due to the extensive infrastructure damage.
- Communications Temporary telecommunications cable currently in place, which supports
 northern and western communities. Permanent placement of this cable 1st priority for Telstra in
 Bundaberg. To mitigate this problem Telstra are canvassing with DTMR the permanent
 attachment of this cable to the Burnett Traffic Bridge in Bundaberg.
- Impact assessment Whilst a full assessment has not been completed, at a meeting with Bundaberg Regional Council on Wednesday they conservatively put damage to council roads and infrastructure at over \$17,000,000. Further detailed analysis is continuing and it is apparent that the final costs will be significantly higher.

ENVIRONMENTAL RECOVERY

Rivers – MSQ to conduct a hydrograph of the Burnett River commencing Thursday to
locate submerged boats. Bundaberg Port closed and anticipated to open next week at the
earliest. Navigational beacons missing from Burnett River due to flooding. Bundaberg Port
Authority salvage tug boat being utilized to tow marooned boats off the banks of the Burnett
Rivers. Possibility of a RFA for additional salvage tug boat to assist around 24/01/2011
(next high tides) if all marooned boats cannot be salvaged.

State Support required:

- QTMDR assisting regional councils with road works.
- DoCS assiting with Community Recovery.
- QBuild procurement of high powered pressure cleaners for NBRC and SES sandbags.
- Qld Health Population Health for vector control and drinking water.
- DEEDI for DPI support to rural producers. NDRRA services provided (concessional loans to primary producers).

Bundaberg DDMG is now operating in the leaning forward phase (level 1). Due to the expectation of further rain and possible inundation remain in leaning forward.

4. Property damage

a. Properties evacuated

Current reporting period:

Cumulative total: Over 500 – exact details will not be known due to large number of unidentified self-evacuations in Bundaberg City.

b. Flood impact

External flooding – floodwaters have entered the external areas of the property / dwelling e.g. yard, field

Internal flooding – floodwaters have entered the internal areas of the property / dwelling e.g. habitable areas, commercial floor space

Property Type	Current r		Cumulative to	
	External	Internal	External	Internal
High set dwelling (e.g. Queenslander)				
Low set dwelling (e.g. concrete slab)			208	189
Rural property (e.g. farm)				
Commercial property (e.g. business)			· 74	59

4. Media Issues

(Include brief details of any media related issues)

Regular media releases / interviews being conducted these are particularly focused with cleaning and recovery.

Constant media releases being broadcast in Wide Bay Burnett area.

Media reports have been generated and forwarded to police media and local media.

Recovery based media releases are now the focus of the DDMG with several conducted this week. The aim of these releases is to ensure community awareness of the commitment towards returning to normal conditions.

FACTS AND STATISTICS

5. SES Tasking

		Current repo	rting period	
Unit	No of Jobs Received	No of Jobs Completed	Internal Flooding	External Flooding

	Cum	ulative totals sin	ce current activ	ation
Unit	No of Jobs Received	No of Jobs Completed	Internal Flooding	External Flooding
	•	,		-
e .				

Unit	Current reporting period		Cumulative total	
	Turnouts	Volunteer hours	Turnouts	Volunteer hours
		22012	ATTACAS -	

6. Supplementary staff in location

EMQ	
QFRS	
QPS	
QAS	
Other agencies	

SOCIAL

7. Population

Page 5 of 9

Issued February 2009

Deceased:	Nil	·
Injured:		
Missing:	Nil	1

8. Evacuations

Evacuation Centers Activated:	Bundaberg Show grounds (opened for utilization by occupants of Riverdale Caravan Park in Bundaberg due to evacuation of caravan park from flooding).
Numbers Registered at Centres:	Nil
Numbers Staying in Centres:	Nil
Origin:	Bundaberg

9. Community Recovery Centres

Locations:	Bundaberg PCYC and outreach surrounding Bundaberg. Outreach teams at North Burnett
Opening hours:	9am-5pm
Numbers Utilising	764
Centre:	
Issues	Nil.

10. Health

Public Health:	Mundubbera (North Burnett Region) water is being tested on regular basis to ensure it meets health requirements. Vector control emerging as an issue and is being addressed by QLD health at a state level. Both regional councils are addressing this issue locally. DDMG meeting Public Health rep briefed regarding the forthcoming mosquito and midge infestation at all flooded locations. LDMG and DDMG monitoring the situation. RFAs received regarding Vector control with assistance being provided by Fraser Coast & Moreton Bay Regional Council.
----------------	---

Version – 2.1	Issued February 2009
Mental Health:	Qld health visited Mundubbera and Gayndah this week to identify any MHI.

INFRASTRUCTURE

11. Transport (If roads, airstrips etc closed, include estimated time of opening)

Aviation:	n/a.
Rail:	n/a.
Road:	Repaired to a 'make safe' mode with further road works programmed over the long term, subject to NDRRA funding. Bruce Highway is open. Binjour, west of Gayndah, is under repair. Currently cataloging road, bridge and recreational park damage which will be completed by the end of this week. Assistance may be sought with regards to the repair of these. Goodwood Rd, Bundaberg closed due to significant road damage.
	Cedars Crossing at South Bingera closed due to flooding.
	Rosedale Road 7km north of Agnes Water closed due to significant damage
	to bridge foundations. Anticipate bridge will be under repair for 7-14 days.
Marine:	MSQ to conduct a hydrograph of the Burnett River commencing Thursday to locate submerged boats. Bundaberg Port closed and anticipated to open next week at the earliest. Navigational beacons missing from Burnett river due to flooding. Bundaberg Port Authority salvage tug boat being utilized to tow marooned boats off the banks of the Burnett Rivers. Possibility of a RFA for additional salvage tug boat to assist around 24/01/2011 (next high tides) if all marooned boats cannot be salvaged. Hervey Bay Water Police patrolling Burnett River for the remainder of this week to discourage opportunistic stealing from marooned boats.
Other:	
	,

12. Structures

Homes and Streets:	
Council:	
Government	
Offices:	
Schools:	8

Page 7 of 9

Hospitals:	
Dams:	•
13. Services	
Communications	
(If communications out, include estimated	time of reconnection)
Telephone Network:	
Mobile Telephone Network:	
Radio (2-way):	
Broadcast Radio / TV:	
Power (If power out, include estimated time of re	connection)
Mains power:	All known power faults restored.
Auxiliary power:	
Public Transport	
•	
Water	
Sewerage	

ECONOMIC

Version - 2.1

14. INDUSTRY

Sector:	Dairy, Citrus, Cane, Grape, Fishing and small crops industries throughout the Bundaberg and North Burnett regions have been impacted with assessments being conducted by relevant agencies.
Sector:	
Finance:	

ENVIRONMENT

15. Environmental Impact

As part of the recovery process primary producers have been included in LDMG meetings to assist where required. Recovery lead agencies (DEEDI and DERM) are

Page 8 of 9

Version	-2.1

engaged in negotiation with primary producers in this regard.

LOCAL ARRANGEMENTS

16. Updates to District / Local Contacts

Changes to Contacts:			8

Author: G A C MARCUS	Date: 07/01/2011	Time 0900hrs	Sign off: Supt. R. BOND	Date: 07/01/2011	Time: 0900hrs
Signature			Signature		

Issued February 2009



Disaster District Situation Report

To:	SDCC	From: Bundaberg DDC
CC:	Chief Supt, NCR	

Date	Time	Sitrep No.
08/01/2011	0900hrs	12

SITUATION OVERVIEW

1. Summary of operations since last report

Water has fallen to normal tidal levels and all evacuees have returned to their homes or have been housed elsewhere. Bundaberg businesses are undertaking clean up with more opening for business each day.

The Bundaberg DDMG is now fully into the recovery phase.

The Bundaberg recovery centre has been operating since Sunday 02/01/2011 with about 900 families assessed and provided assistance. This Recovery centre will continue for the rest of next week with outreach services attending outlining communities within the Bundaberg area. Outreach services are also being conducted in North Burnett region.

Council and district level government recovery meetings and actions have commenced. Attendance by Bundaberg DDMG XO at recovery meetings.

Both regional councils are in a position to take full control of recovery within their own boundaries having set up fully functional LDMG recovery groups and recovery plans, with support from relevant government (ie DEEDI and DERM) and non government agencies (ie Agforce). This will occur once the state recovery governance has been formally approved. Upon this occurring it is believed that the DDMG will take an over viewing and guidance role with regards to recovery and provide support when required.

Due to local rain overnight the Goodnight Scrub area is once again isolated from the Gin Gin community. Approximately 300 people live in this area, but most are resilient and able to re-supply using a small boat. This situation will be monitored though.

The Bundaberg DDCC is still in the leaning forward level (1) phase.

2. Projected Operations for next reporting period

Attendance at Regional Council and government recovery meetings.

Responding to Requests for Assistance for both Regional Councils (i.e. Bundaberg LDMG and North Burnett LDMG RFAs for additional sand bags).

Issued February 2009

Monitoring of cleaning processes.

Whilst consideration was made to request to end the disaster declaration operating for Bundaberg district, recent BoM forecasting has indicated a further substantial rain event lasting up to the next 3 to 4 days. In consideration of that advice, the declaration will remain in place in expectation of further use of powers.

Community planning/mitigation and preparation being promoted through media by QPS and council. Focus on preparation for possible flooding, with storm/cyclone season still active.

Continuation to closely monitor local weather and potential heavy rainfall.

3. Damage assessment overview

(Include brief Summary of effects)

** ADDRESSED BY EXCEPTION ONLY. **

North Burnett

HUMAN/SOCIAL RECOVERY:

 Flooding - Has ceased in most areas, but approximately 30 families in the Boyne River area currently isolated due to flooded roads, but they are self sufficient and are expected to be reconnected to community in the near future. RFA to be submitted for additional sandbags as a preparation for possible minor flooding from localized storms.

ECONOMIC RECOVERY:

· No exceptions at this time.

INFRASTRUCTURE RECOVERY:

- Roads Significant damage sustained across the region. Roads repaired to a 'make safe'
 mode with further road works programmed over the long term, subject to NDRRA funding.
 Binjour, west of Gayndah, is under repair. Currently cataloging road, bridge and recreational
 park damage which will be completed by the end of this week. Assistance may be sought with
 regards to the repair of these.
- Communications Temporary telecommunications cable currently in place at Bundaberg, which supports communities in the NBRC area. Permanent placement of this cable 1st priority for Telstra in Bundaberg. To mitigate this problem Telstra are canvassing with DTMR the permanent attachment of this cable to the Burnett Traffic Bridge in Bundaberg.

ENVIRONMENTAL RECOVERY

No exceptions at this time.

Bundaberg

HUMAN/SOCIAL RECOVERY:

- Security –Increased police patrols of both unoccupied houses and marooned boats to prevent opportunistic stealing.
- Flooding A Burnett River height fallen to normal levels. Due to local rain overnight the
 Goodnight Scrub area is once again isolated from the Gin Gin community. Approximately 300
 people live in this area, but most are resilient and able to re-supply using a small boat. This
 situation will be monitored though. RFA processed for additional sandbags as a preparation for
 possible minor flooding from localized storms.

ECONOMIC RECOVERY:

No significant issues at this time.



INFRASTRUCTURE RECOVERY:

- Roads Significant damage sustained across the region. Roads repaired to a 'make safe' mode
 with further road works programmed over the long term, subject to NDRRA funding. Bruce
 Highway is open. Cedars Crossing at South Bingera closed due to flooding.
- Housing Evacuated houses are still being cleaned and repaired to safe mode.
- Communications Temporary telecommunications cable currently in place, which supports
 northern and western communities. Permanent placement of this cable 1st priority for Telstra in
 Bundaberg. To mitigate this problem Telstra are canvassing with DTMR the permanent
 attachment of this cable to the Burnett Traffic Bridge in Bundaberg.
- Impact assessment Whilst a full assessment has not been completed, at a meeting with Bundaberg Regional Council on Wednesday they conservatively put damage to council roads and infrastructure at over \$17,000,000. Further detailed analysis is continuing and it is apparent that the final costs will be significantly higher.

ENVIRONMENTAL RECOVERY

Rivers – MSQ conducting a hydrograph of the Burnett River to locate submerged boats.
Bundaberg Port closed and anticipated to open next week at the earliest. Navigational
beacons missing from Burnett River due to flooding. Bundaberg Port Authority salvage tug
boat being utilized to tow marooned boats off the banks of the Burnett Rivers. Possibility of
a RFA for additional salvage tug boat to assist around 24/01/2011 (next high tides) if all
marooned boats cannot be salvaged.

State Support required:

- QTMDR assisting regional councils with road works.
- · DoCS assiting with Community Recovery.
- · QBuild procurement of sand bags for NBRC & BRC.
- Qld Health Population Health for vector control and drinking water.
- DEEDI for DPI support to rural producers. NDRRA services provided (concessional loans to primary producers).

Bundaberg DDMG is now operating in the leaning forward phase (level 1). Due to the expectation of further rain and possible inundation remain in leaning forward.

4. Property damage

a. Properties evacuated

Current reporting period:

Cumulative total: Over 500 – exact details will not be known due to large number of unidentified self-evacuations in Bundaberg City.

b. Flood impact

External flooding – floodwaters have entered the external areas of the property / dwelling e.g. yard, field

Internal flooding – floodwaters have entered the internal areas of the property / dwelling e.g. habitable areas, commercial floor space

Issued February 2009

Property Type	Current r		Cumulative total	
	External	Internal	External	Internal
High set dwelling (e.g. Queenslander)				
Low set dwelling (e.g. concrete slab)			208	189
Rural property (e.g. farm)	•			
Commercial property (e.g. business)	2		74	59

4. Media Issues

(Include brief details of any media related issues)

Regular media releases / interviews being conducted these are particularly focused with cleaning and recovery.

Constant media releases being broadcast in Wide Bay Burnett area.

Media reports have been generated and forwarded to police media and local media.

Recovery based media releases are now the focus of the DDMG with several conducted this week. The aim of these releases is to ensure community awareness of the commitment towards returning to normal conditions.

FACTS AND STATISTICS

5. SES Tasking

Unit :	Current reporting period			
	No of Jobs Received	No of Jobs Completed	Internal Flooding	External Flooding

	Cumulative totals since current activation			
Unit	No of Jobs Received	No of Jobs Completed	Internal Flooding	External Flooding
-				

Unit	Current reporting	. Cumulative totals

Issued February 2009

	period			
)	Turnouts	Volunteer hours	Turnouts	Volunteer hours
	-			

6. Supplementary staff in location

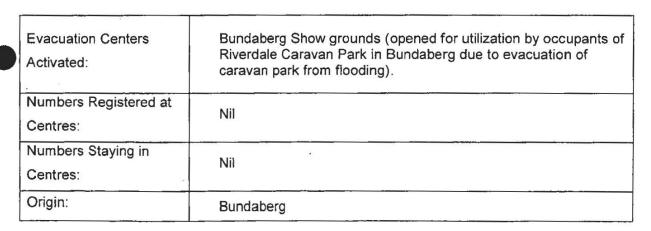
EMQ	
QFRS	
QPS	
QAS	
Other agencies	

SOCIAL

7. Population

Deceased:	Nil		
Injured:		•	
Missing:	Nil		

8. Evacuations



9. Community Recovery Centres

V	ersion	_	2	1

Locations:	Bundaberg PCYC and outreach surrounding Bundaberg. Outreach teams at North Burnett	
Opening hours:	9am-5pm	
Numbers Utilising	Approximately 900	
Centre:		
Issues	Nil.	

10. Health

Public Health:	Vector control emerging as an issue and is being addressed by QLD health at a state level. Both regional councils are addressing this issue locally. DDMG meeting Public Health rep briefed regarding the forthcoming mosquito and midge infestation at all flooded locations. LDMG and DDMG monitoring the situation. Vector control being provided with assistance by Fraser Coast & Moreton Bay Regional Councils.
Mental Health:	Qld health visited Mundubbera and Gayndah this week to identify any MHI.

INFRASTRUCTURE

11. Transport

(If roads, airstrips etc closed, include estimated time of opening)

n/a.			
	99		
-			
n/a.		9	
			*
	n/a.		*

Version – 2.1	Issued February 2009
Road:	Repaired to a 'make safe' mode with further road works programmed over the long term, subject to NDRRA funding. Bruce Highway is open. Binjour, west of Gayndah, is under repair. Currently cataloging road, bridge and recreational park damage which will be completed by the end of this week. Assistance may be sought with regards to the repair of these:
	Goodwood Rd, Bundaberg closed due to significant road damage.
	Cedars Crossing at South Bingera closed due to flooding.
	Rosedale Road 7km north of Agnes Water closed due to significant damage to bridge foundations. Anticipate bridge will be under repair for 7-14 days.
Marine:	MSQ to conducting a hydrograph of the Burnett River to locate submerged boats. Bundaberg Port closed and anticipated to open next week at the earliest. Navigational beacons missing from Burnett river due to flooding. Bundaberg Port Authority salvage tug boat being utilized to tow marooned boats off the banks of the Burnett Rivers. Possibility of a RFA for additional salvage tug boat to assist around 24/01/2011 (next high tides) if all marooned boats cannot be salvaged. Hervey Bay Water Police patrolling Burnett River for the remainder of this week to discourage opportunistic stealing from marooned boats.
Other:	
	<u></u>

12. Structures

Homes and Streets:	,
Council:	
Government	
Offices:	
Schools:	
Hospitals:	·
Dams:	

13. Services

Communications
(If communications out, include estimated time of reconnection)
Telephone Network:
Mobile Telephone Network:
Radio (2-way):
Broadcast Radio / TV:
Power
(If power out, include estimated time of reconnection)

Version - 2	1				ed February 2009
Mains pov	ower: All known power faults restored.				Its restored.
Auxiliary p	ower:				
Public T	ransport				
	2				
Water					
					Ħ
Sewerag	е.				
F0014	ONALC	-			
ECON	OMIC				it.
14. INDU	JSTRY				
Sector:	Dairy	Citrus Cane	Grane Fi	shing and small crops inc	dustries throughout the
500101.	Dairy, Citrus, Cane, Grape, Fishing and small crops industries throughout the Bundaberg and North Burnett regions have been impacted with assessments being conducted by relevant agencies.				
Sector:					
inance:					
ENVIR	ONMEN	ΙΤ	<i>9</i> 5		
		r •			
l5. Envi	ronmental	Impact			
				y producers have been	
				covery lead agencies (Doducers in this regard.	DEEDI and DERIVI) are
LOCAL	ARRANC	SEMENTS	3		
16. Upda	ates to Dis	trict / Loca	I Contact	s	
Changes t	o Contacts:		H.		2
		*			
Author:		Date: 08/01/2011	Time 0900hrs	Sign off: Supt. R. BOND	Date: Time: 08/01/2011 0900hr
GAC.MA	DOL10				



Situation Report

To:	State Disaster Co-ordination Centre	From:	Bundaberg DDC	
CC:	Chief Supt, North Coast Region			

Date	Time	Sitrep No.
12/01/2011		13

6

SITUATION OVERVIEW

1. Weather

(Local observations)

Overcast with intermittent showers. No substantial rain anticipated. River heights expected to have minor to moderate flood impact in Mundubbera, Gayndah today & Bundaberg City through Thursday and into Friday.

2. Damage assessment Overview

(Include brief Summary of effects)

Both the Bundaberg Regional Council and North Burnett Regional Council are well into the Recovery phase, with the majority of clean up completed. Vector control measures are being conducted in both regions. The main damage issue for both regions is road repairs. Nearly all roads in both regions are significantly damaged by the rain and floods, with several minor roads closed at locations due to damage.

Additional property and road damage is expected today with the return of flooding.

3. Media Issues

(Include brief details of any media related issues)

Due to flooding in surrounding regions, Bundaberg and North Burnett Regional Council have been cut off with re-supply of food and other goods being prevented. The townships in these 2 regions are commencing to feel the affects of perishable food shortages. Media releases are to be conducted today to update the public and re-assure them the situation is being addressed and to remain calm. Message also relates to avoiding panic buying of above.

REGIONAL REPORTS

4. Summary Of Past 24 Hours By DDMG / LDMG / Region

(Include brief details of operations; visits, etc)

NORTH BURNETT REGION

Parts of Gayndah and Mundubbera received minor flooding with affected property owners being advised prior to this occurring. This flooding is due to high water levels in the Burnett River from heavy rain in the upper Burnett catchment area.

BUNDABERG REGION

Increased Burnett River levels in Bundaberg City commenced with minor flooding occurring in the CBD area. 2 businesses have sustained some flood inundation.

BOTH REGIONS

Both the Bundaberg Regional Council and North Burnett Regional Council are well into the Recovery phase, with the majority of clean up completed. Vector control measures are being conducted in both regions. Both regions are also conducting road repairs.

Recovery Centre and outreach services are still operating in both regions.

LDMG meetings were conducted in both regions, with the focus on planning and preparations for increased flooding over the next 24 - 48 hours.

Media releases and door knocks commenced in both regions to advise the affected public about further flooding.

Due to flooding in surrounding regions, roads into Bundaberg and North Burnett Regional Councils have been cut off with re-supply of food and other goods being prevented. The townships in these 2 regions are commencing to feel the affects of perishable food shortages. Inquiries conducted by both regional councils dentifying urgent perishable supplies required, with a request for these forwarded to Bundaberg DDC.

5. Projected Operations For Next 24/48 Hours

(Major problems next 24/48 hours. Anticipated resource requirements, including food re-supply)

Parts of Gayndah and Mundubbera are expected to receive minor to moderate flooding from today, with affected property owners being advised prior to this occurring. This flooding is due to high water levels in the Burnett River from heavy rain in the upper Burnett catchment area and is expected to peak today. Flood levels are not expected to reach the heights received 2 weeks ago.

Increased Burnett River levels in Bundaberg have commenced with minor to moderate flooding expected from today. This flooding is expected to peak Thursday night / Friday morning at a level of about 5m to 5.5m. A local Caravan Park, approximately 20 homes and numerous businesses will be flood affected should the river level reach 5.2m. Council modeling and advice to affected area is based on a 6 metre scenario.

Close monitoring of river heights and associated flooding to continue.

Advice regarding critical goods (bread and milk) required over the next 24hrs - 48hrs for both regional councils forwarded to SDCC.

Advice from DDC Gympie that a route has opened up through Pomona to bypass Gympie and facilitate

resupply of the supermarkets at Maryborough, Hervey Bay and Bundaberg to north. DTMR and local govt engineers have authorized travel for trucks carrying goods to resupply those cities to travel on the road and such travel will be under police escort. Accordingly, grocery chains have been advised to stage at Pomona by 0700 hrs 13/1/11 and will be escorted along a safe predetermined route to the north of Gympie. Further, once unloaded at the above areas, produce from Bundaberg can be loaded and a similar operation will be mounted to move the produce south. The above operation is not subject to an RFA as the restocking is organized privately and disaster management rests with safe passage for the essential foodstuffs only.

The arrangements for the movement and distribution of the articles rests with the respective foodstore chain. Additionally, advice re above has been forwarded to Qhealth who has 2 trucks of essential medical supplies currently at Nambour and will be placed in the convoy to facilitate distribution to respective hospitals and clinics.

Media releases to be conducted today with a view to keep the public calm and informed regarding the return of minor and moderate floods, as well as food supply issues.



FACTS AND STATISTICS

6. Response

SES Tasks:	Received:	Completed:
SES Numbers		
Local:		
Deployed:	(8)	
Staff Deployed		
EMQ:		
QFRS:		
QAS:	A .	
sources Available:		
Problems Encountered:		

SOCIAL

7. Population

Deceased:	nil
Injured:	nil
Missing:	nil

8. Evacuations

Evacuation Centres Activated:	Nil (Bundaberg Civic Centre placed on standby)
Numbers Registered at	•

Centres:				
Numbers Staying in Centres:	-			
Origin:	-	7.		

9. Community Recovery Centres

Locations:	1. Bundaberg PCYC	2. Mundubbera	3. Gayndah
Opening hours:	9a-5p		
Numbers Utilising Centre:	1006 (total to date)		
es	a number of houses and assistance to facilitate a	5m in Bundaberg today was businesses. Bundaberg in alternate short term according to the state of the state o	commodation option for

10. Health

Public Health:	Vector control being conducted in both regions.	
	·	9
Mental Health:	Nil.	
O#		

FRASTRUCTURE

11. Transport

(If roads, airstrips etc closed, include estimated time of opening)

Aviation:	Open
Rail:	Open south only. Unknown when it will open north of Bundaberg.
Road:	Most roads have sustained damage and are being repaired slowly. Bruce Hwy at Rockhampton and Gympie closed. Burnett Hwy near Gayndah closed.

<u>Version – 1.01a 11/01/2</u> Marine:	A Hydrographic survey of the Port and entrance channel has been completed The survey shows that significant siltation has occurred throughout the Port. All the Navigation aids in the inner Port area have been destroyed. Replacement aids are being sourced. The Burnett River remains in flood with significant quantities of floodwaters continuing to pass through the Port. Once the river returns to normal levels the siltation of the Port will be reassessed by further Hydrographic Surveys, before a decision can be made on the way ahead. The Port of Bundaberg will remain closed to shipping until further notice. Boat owners advised to shelter their vessels in nearby marina with
Other:	recent river height increases.

12. Structures

Homes and Streets:	Approx 20 homes and several businesses to be inundated with flooding today.			
Cuncil:	-			
ernment Offices:	-			
Schools:	-			
Hospitals:	-		π	
Dams:	-			, , , , , , , , , , , , , , , , , , ,

13. Services

include estimated time of reconnection)					
-					
- ·					
-					
stimated time of reconnection)					
-					
Public Transport					
· · · · · · · · · · · · · · · · · · ·					

ECONOMIC

14. INDUSTRY

Sector:	Dairy, Citrus, Cane, Grape, Fishing and small crops industries throughout the Bundaberg and North Burnett regions have been impacted with assessments being conducted by relevant agencies.
Sector:	
Finance:	

ENVIRONMENT

15. Environmental Impact

s part of the recovery process primary producers have been included in LDMG meetings to assist where required. Recovery lead agencies (DEEDI and DERM) are engaged in negotiation with primary producers in this regard.

LOCAL ARRANGEMENTS

TOWN (for Premiers Report)

·	Houses still inundated	Yards still inundated	Houses evacuated	People evacuated	Houses affected	Businesses affected	Towns cut off (isolated)
Bundaberg Degion						2	2
ion ion	2						2
Please add towns as req.		×					

^{*} these figures are daily total (not cumulative).

Changes to Contacts:	

11	Supt. R T BOND	12/01/2011	Time:
	Signature		
1	111		



Situation Report

State Disaster Co-ordination Centre	From:	Bundaberg DDC	
Chief Supt, North Coast Region			
	8		

Date	Time	Sitrep No.
13/01/2011	1500hrs	14

SIT

SITUATION OVERVIEW

Weather

(Local observations)

Fine and clear. No substantial rain forecast for this district. Burnett River heights have fallen in this the North Burnett Region (Mundubbera & Gayndah) and pose no real threat to local communities. Burnett River in Bundaberg is slowly rising with heights predicted to peak at 5.8mts at about 1900hrs today, which will cause minor to moderate flooding the Bundaberg CBD area and some low lying suburbs surrounding the CBD.

2. Damage assessment Overview

(Include brief Summary of effects)

CURRENT FLOOD EVENT

In relation to the current flooding at Bundaberg, approximately 10 businesses are inundated and about 20 properties have external flooding. No houses have reported internal flooding at this time.

With additional property and road damage incurred from the return of flooding, follow up cleaning and repairs will need to occur.

PREVIOUS FLOOD EVENT

Both the Bundaberg Regional Council and North Burnett Regional Council are well into the Recovery phase, with the majority of clean up completed. Vector control measures are being conducted in both regions. The main damage issue for both regions is road repairs. The Bruce Hwy within the district is open. The only main road accessing Bundaberg that is closed is the Bundaberg – Gin Gin Road, which is closed at Splitters Creek. Nearly all roads in both council regions are significantly damaged by the rain and floods, with several minor roads closed due to damage.

3. Media Issues

(Include brief details of any media related issues)

Due to flooding in surrounding regions, Bundaberg and North Burnett Regional Council have been isolated with re-supply of food, in particular perishables and other good being restricted. E/D resupply activities received significant momentum due to the arrival of supply provisions being effected by both road transport and air transport due to the assistance of ADF C-130 aircraft. These deliveries have also supported Gympie, Maryborough and Gladstone DDC's. Media releases conducted today to update the

public and re-assure them the situation has been addressed and to remain calm. Message also relates to avoiding panic buying.

REGIONAL REPORTS

4. Summary Of Past 24 Hours By DDMG / LDMG / Region

(Include brief details of operations; visits, etc)

NORTH BURNETT REGION

The parts of Gayndah and Mundubbera that received minor flooding yesterday are no longer affected due to flood levels subsiding. Some communities in this region are still isolated by flooded and damaged roads though. A local helicopter drop was conducted today to supply food and generator fuel to properties in the Monto area. Minor clean up being conducted. Recovery efforts, including vector control and major road repairs are re-commencing.

BUNDABERG REGION

In relation to the current flooding at Bundaberg, approximately 10 businesses are inundated and about 20 properties have external flooding. No houses have reported internal flooding at this time. Door knocks were conducted to advise affected residents prior to flooding occurring. Most persons affected have self evacuated. No evacuation centre has been opened.

BOTH REGIONS

Both the Bundaberg Regional Council and North Burnett Regional Council are well into the Recovery phase, with the majority of clean up completed. Vector control measures are being conducted in both regions. Both regions are also conducting road repairs.

Recovery Centre and outreach services are still operating in both regions, though this is programmed to end on Monday.

LDMG meetings were conducted in both regions, with the focus on re-supply of urgent foods. Air and road arrangements for re-supply that were organized yesterday were conducted today. 27 semi-trailers utilized a lice controlled detour around Gympie and four ADF Hercules C130 aircraft drops were conducted.

5. Projected Operations For Next 24/48 Hours

(Major problems next 24/48 hours. Anticipated resource requirements, including food re-supply)

North Burnett Region to return to full recovery practices. Re-supply of local stores to commence by normal road transport due to the Bruce Highway at Gympie re-opening at around 1430hrs e/d.

Flooding in Bundaberg to be monitored, with the river expected to peak this afternoon/evening around 5.75mts. Further predictions are that flood levels will drop quickly and river levels will return to normal by Saturday afternoon. Closed roads will re-open tomorrow when flood levels drop, and clean up will recommence for those affected areas. Bundaberg Regional Council will then resume normal recovery practices.

With the Burnett Highway at Gympie having re-opened local stores in both regions will commence normal resupply operations, with no further assistance from the LDCC, DDCC or SDCC anticipated.

Media releases to be conducted with a view to keep the public calm and informed regarding the current flood status and food resupply to local stores.

s. 5			
Version – 1.01a 11/01/2011			
			70.
• -	FACTS AND	STATISTICS	
6. Response			
SES Tasks:	Received:	Co	mpleted:
SES Numbers			
Local:			
Deployed:			
Staff Deployed	Adapting a stray of the second		
EMQ:	•		
QFRS:			
RAS:			
Resources Available:			
Problems Encountered:			
SOCIAL			
7. Population			
Deceased:	nil		
Injured:	nil		
Missing:	nil		
Evacuations		(2)	
Evacuation Centres			
Activated:	Nil (Bundaberg Civic Ce	ntre placed on standl	oy)
Numbers Registered at		NAME OF THE PERSON OF THE PERS	
Centres:	-		
Numbers Staying in		100	v.
Centres:			
Origin:	-		
9. Community Recover	ry Centres		
Locations:	1. Bundaberg PCYC	2. Mundubbera	3. Gayndah
Opening hours:	9a-5p		
Numbers Utilising	Approximately 1125 (total	al to date)	

Centre:	
Issues	River rising to 5.75m in Bundaberg today which is expected to inundate a number of houses and businesses. Bundaberg LDMG obtained DoCS assistance to facilitate alternate short term accommodation option for Riverdale Caravan Park residents on their behalf, if required. Recovery centre programmed to close on Monday 17/01/2011.

10. Health

Public Health:	Vector control being conducted in both regions. Concerns were raised by Qhealth re sudden iv fluid shortages at the Bundaberg Base hospital but with the Bruce Hwy at Gympie reopened resupply was able to be organized without DDCC or SDCC assistance.
ntal Health:	Nil.

INFRASTRUCTURE

11. Transport (If roads, airstrips etc closed, include estimated time of opening)

Aviation:	Open
Rail:	Open at Bundaberg.
Road:	Most roads have sustained damage and are being repaired slowly. Bruce Hwy at Rockhampton closed. Burnett Hwy near Gayndah closed. Bundaberg – Gin Gin Road closed.
Marine:	A Hydrographic survey of the Port and entrance channel has been completed. The survey shows that significant siltation has occurred throughout the Port. All the Navigation aids in the inner Port area have been destroyed. Replacement aids are being sourced. The Burnett River remains in flood with significant quantities of floodwaters continuing to pass through the Port. Once the river returns to normal levels the siltation of the Port will be reassessed by further Hydrographic Surveys, before a decision can be made on the way ahead. The Port of Bundaberg will remain closed to shipping until further notice. Boat owners advised to shelter their vessels in nearby marina with recent river height increases.
Other:	

12. Structures

Homes and Streets:	Approximately 10 businesses are inundated and about 20 properties have external flooding.
Council:	-
Government Offices:	

Version - 1.01a 11/01/2011	
Schools:	-
Hospitals:	-
Dams:	-
13. Services	
Communications (If communications out,	include estimated time of reconnection)
Telephone Network:	-
Mobile Telephone Network:	-
Radio (2-way):	-
Broadcast Radio / TV:	
ver ,,, power out, include es	stimated time of reconnection)
Mains power:	
Auxiliary power:	•
Public Transport	
Water	
Sewerage	
ECONOMIC	ja (in the control of
14. INDUSTRY	
Sector:	Dairy, Citrus, Cane, Grape, Fishing and small crops industries throughout the Bundaberg and North Burnett regions have been impacted with assessments being conducted by relevant agencies.
Sector:	
Finance:	

ENVIRONMENT

15. Environmental Impact

As part of the recovery process primary producers have been included in LDMG meetings to assist where required. Recovery lead agencies (DEEDI and DERM) are engaged in negotiation

version - 1 01a 1 001/201	1a 11/01/2011	Version - 1
---------------------------	---------------	-------------

with primary producers in this regard.

LOCAL ARRANGEMENTS

TOWN (for Premiers Report)

	Houses still inundated	Yards still inundated	Houses evacuated	People evacuated	Houses affected	Businesses affected	Towns cut off (isolated)
Bundaberg Region		20		u/k		10	2
North Burnett Region	***						2
se add							

^{*} these figures are daily total (not cumulative).

Changes to Contacts:		-	-				

Author:	Date:	Time:	Sign off:	Date: 13/01/2011	Time:
Sgt. G A C MARCUS	13/01/2011	1500hrs	Supt. R T BOND		1500hrs
Signature			Signature		





Situation Report

To:	State Disaster Co-ordination Centre	From:	Bundaberg DDC	
CC:	Chief Supt, North Coast Region			

Date	Time	Sitrep No.
14/01/2011	1500hrs	15

6

SITUATION OVERVIEW

Weather

(Local observations)

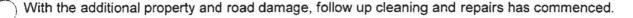
Fine and clear. No substantial rain forecast for this district. Burnett River in Bundaberg peaked at 5.76mts at 1700hrs 13/01/2011 and is falling slowly. Was 4.70mts at 1130hrs today. Minor to moderate flooding was caused to the Bundaberg CBD area and some low lying suburbs surrounding the CBD.

2. Damage assessment Overview

(Include brief Summary of effects)

CURRENT FLOOD EVENT

For Bundaberg, approximately 10 businesses were inundated. About 20 properties had external flooding and about 4 houses sustained internal flooding.



PREVIOUS FLOOD EVENT

Both the Bundaberg Regional Council and North Burnett Regional Council are well into the Recovery phase, with the majority of clean up completed. Vector control measures are being conducted in both regions. The main damage issue for both regions is road repairs. The Bruce Hwy within the district is open. The only main road accessing Bundaberg that is closed is the Bundaberg – Gin Gin Road, which is closed at Splitters Creek. This road is expected to re-open sometime later today. Nearly all roads in both council regions are significantly damaged by the rain and floods, with several minor roads closed due to damage.

3. Media Issues

(Include brief details of any media related issues)

Emergency road and air re-supply to the district has been completed. With the Bruce Hwy at Gympie now open normal goods supply practices are in place. Media releases conducted today to update the public and re-assure them the situation has been addressed and to remain calm. This message also relates to avoiding panic buying.

REGIONAL REPORTS

4. Summary Of Past 24 Hours By DDMG / LDMG / Region

(Include brief details of operations; visits, etc)

NORTH BURNETT REGION

Some small communities in this region are still isolated by flooded and damaged roads. Minor clean up still being conducted. Recovery efforts, including vector control and major road repairs are occurring.

The NBRC LDMG is in the Leaning Forward (Level 1) disaster phase.

BUNDABERG REGION

In relation to the current flooding at Bundaberg, approximately 10 businesses were inundated and about 20 properties had external flooding. Only about 4 houses received internal flooding. Persons affected self evacuated & no evacuation centre was required to open.

The BRC LDMG is in the Leaning Forward (Level 1) disaster phase.

BOTH REGIONS

Both the Bundaberg Regional Council and North Burnett Regional Council are well into the Recovery phase, with the majority of clean up completed. Vector control measures are being conducted in both regions. Both regions are also conducting road repairs.

Recovery Centre and outreach services are still operating in both regions. Advice received that the Recovery Centre is programmed to close at cob on Wednesday 19th Jan with outreach activities continuing after that time..

LDMG meetings were conducted in both regions, with the focus on clean up and recovery. Local stores are being resupplied with food. Air and road arrangements for emergency re-supply of food to locals stores that were organized yesterday were completed this morning.

5. Projected Operations For Next 24/48 Hours

*lajor problems next 24/48 hours. Anticipated resource requirements, including food re-supply)

orth Burnett Region to return to full recovery practices. Re-supply of local stores to commence by normal road transport due to the Bruce Highway at Gympie re-opening at around 1430hrs e/d.

Flooding in Bundaberg to be monitored, with the river expected to return to normal tidal levels by late Saturday. Closed roads will continue to re-open over the next two days as flood levels drop. Clean up will re-commence for those affected areas. Bundaberg Regional Council is transitioning to recovery practices.

With the Burnett Highway at Gympie open, local stores in both regions have commenced normal resupply operations, with no further assistance from the LDCC, DDCC or SDCC required.

Media releases conducted to keep the public calm and informed regarding the current flood status and food resupply issues. Per Chair SDMG direction and in consultation with both LDMGs, authorization for grocery chains to open on Sunday. These chains are Woolworths (Bundaberg, Childers and Bargara, Coles (Bundaberg), Aldi (Bundaberg) and Bi-Lo (Bundaberg). IGA and Foodworks already open on Sunday. Consideration made but no authorization for stores like K-Mart, Target and Big W not generally accepted as selling groceries or essential items.

THE BUNDABERG DDMG IS NOW IN THE LEANING FORWARD (Level 1) DISASTER PHASE.

Vorsion 1.01-11/01/2011			90.
Version – 1.01a 11/01/2011			
			,
C. Pennana	FACTS AND	STATISTICS	
6. Response		4	
SES Tasks:	Received:	Comp	pleted:
SES Numbers			
Local:		•	
Deployed:			
Staff Deployed			
EMQ:			
QFRS:			
DAS:			
Resources Available:			
Problems Encountered:			
SOCIAL 7. Population			
Deceased:	nil		
Injured:	nil		
Missing:	nil		
Evacuations			
Evacuation Centres Activated:	Nil	·	
Numbers Registered at Centres:	s=		
Numbers Staying in			
Centres:	•	g.	
Origin:	9		
9. Community Recover	ry Centres		
Locations:	1. Bundaberg PCYC	2. Mundubbera	3. Gayndah
Opening hours:	9a-5p	**	
Numbers Utilising	Approximately 1250 (total	al to date)	

Version - 1	.01a	11/01/2011	
-------------	------	------------	--

Centre:	
Issues	Bundaberg LDMG obtained DoCS assistance to facilitate alternate short term accommodation option for Riverdale Caravan Park residents on their behalf, if required. Recovery centre programmed to close on Monday 17/01/2011.

10. Health

Public Health:	Vector control being conducted in both regions. Public health awareness campaigns being conducted.
ntal Health:	Nil.

INFRASTRUCTURE

11. Transport

(If roads, airstrips etc closed, include estimated time of opening)

Aviation:	Open
*	
Rail:	Open at Bundaberg.
Road:	Most roads have sustained damage and are being repaired slowly. Bruce Hwy at Rockhampton closed. Burnett Hwy near Gayndah closed. Bundaberg – Gin Gin Road closed.
Marine:	A Hydrographic survey of the Port and entrance channel has been completed. The survey shows that significant siltation has occurred throughout the Port. All the Navigation aids in the inner Port area have been destroyed. Replacement aids are being sourced. The Burnett River remains in flood with significant quantities of floodwaters continuing to pass through the Port. Once the river returns to normal levels the siltation of the Port will be reassessed by further Hydrographic Surveys, before a decision can be made on the way ahead. The Port of Bundaberg will remain closed to shipping until further notice. Boat owners advised to shelter their vessels in nearby marina with recent river height increases.
Other:	-

12. Structures

Homes and Streets:	Approximately 10 businesses were inundated and about 20 properties have external flooding. About 4 homes were inundated.
Council:	
Government Offices:	-

Version - 1.01a 11/01/2011	
Schools:	-
Hospitals:	-
Dams:	-
13. Services	
Communications	
	include estimated time of reconnection)
Telephone Network:	•
Mobile Telephone Network:	
Radio (2-way):	-
Broadcast Radio / TV:	
wer Ir power out, include es	stimated time of reconnection)
Mains power:	-
,	*
Auxiliary power:	-
Public Transport	
Water	
Sewerage	
ECONOMIC	
14. INDUSTRY	
Sector:	Dairy, Citrus, Cane, Grape, Fishing and small crops industries throughout the Bundaberg and North Burnett regions have been impacted with assessments being conducted by relevant agencies.
Sector:	
Finance:	

ENVIRONMENT

15. Environmental Impact

As part of the recovery process primary producers have been included in LDMG meetings to assist where required. Recovery lead agencies (DEEDI and DERM) are engaged in negotiation

Version -	1 01a	11/01/20	11
-----------	-------	----------	----

with primary producers in this regard.

LOCAL ARRANGEMENTS

TOWN (for Premiers Report)

	Houses still inundated	Yards still inundated	Houses evacuated	People evacuated	Houses affected	Businesses affected	Towns cut off (isolated)
Bundaberg Region	0	0	u/k	u/k	4	10	2
North Burnett Region					•		2
ase add is as req.							

^{*} these figures are daily total (not cumulative).

Changes to Contacts:	·

Date: 14/01/2011	Time: 1500hrs	Sign off: Supt. R T BOND	Date: 14/01/2011	Time: 1500hrs
		Signature		
		The second secon	14/01/2011 1500hrs Supt. R T BOND	14/01/2011 1500hrs Supt. R T BOND 14/01/2011





Situation Report

To:	State Disaster Co-ordination Centre	From:	Bundaberg DDC	
CC:	Chief Supt, North Coast Region		# .	

Date	Time	Sitrep No.
21/01/2011	1500hrs	16 (final)

SITUATION OVERVIEW

J)	
1	
•	Weather
	(Local observations)

175

Fine.	à.

2. Damage assessment Overview

(Include brief Summary of effects)

Two separate flood events occurred for the Bundaberg District. The first occurred between 28/12/2010 and 07/01/2011 and affected the communities for both Bundaberg Regional Council and North Burnett Regional Council. The second occurred from 11/01/2011 to 14/01/2011 and affected Bundaberg Regional Council communities only.

Both the Bundaberg Regional Council and North Burnett Regional Council are well into the Recovery phase, with the clean up process completed. Vector control measures are being conducted in both regions. The main damage issue for both regions is road repairs and damage to primary production. Nearly all roads in both council regions are significantly damaged by the rain and floods, with several minor roads still closed due to damage. Road repair is being conducted, but this will take a long time to complete.

3. Media Issues

(Include brief details of any media related issues)

Nil.	 		
		F	

REGIONAL REPORTS

4. Summary Of Past 24 Hours By DDMG / LDMG / Region. (Include brief details of operations; visits, etc)

Rail:	Open
Road:	Most roads have sustained significant damage and are being repaired slowly.
Marine:	A Hydrographic survey of the Port and entrance channel has been completed. The survey shows that significant siltation has occurred throughout the Port. All the Navigation aids in the inner Port area have been destroyed. Replacement aids are being sourced. The Burnett River remains in flood with significant quantities of floodwaters continuing to pass through the Port. Once the river returns to normal levels the siltation of the Port will be reassessed by further Hydrographic Surveys, before a decision can be made on the way ahead. The Port of Bundaberg will remain closed to shipping until further notice.
Other:	-

Structures

	The second secon
	BUNDABERG (1 st event)
	208 houses inundated
	380 yards inundated
	190 houses evacuated
	380 houses affected
9	280 business affected
	MUNDUBBERA
	22 houses inundated
	18 yards inundated
	40 houses evacuated
Homes and Streets:	22 houses affected
. 45	GAYNDAH
otal figures)	4 houses inundated
	28 yards inundated
	 4 houses evacuated
	28 houses affected
	BUNDABERG (2 nd event)
	 8 houses inundated
	38 yards inundated
	43 houses evacuated
	38 houses affected
	21 business affected
Council:	
Government Offices:	
Schools:	
Hospitals:	=
Dams:	-

13. Services

Communications					v/
(If communications out,	include estim	ated time of rec	onnection)		
Telephone Network:	W.S.			*	
Mobile Telephone Network:	-				
Radio (2-way):	-	1000			
Broadcast Radio / TV:	-				
Power					
(If power out, include es	timated time (of reconnection)			
Mains power:	-				
Auxiliary power:	-				
lic Transport	10	6		3.	
36			*,		
Water					
		·		16	
Sewerage					

ECONOMIC

14. INDUSTRY

sector:	Dairy, Citrus, Cane, Grape, Fishing and small crops industries throughout the Bundaberg and North Burnett regions have been impacted with assessments being conducted by relevant agencies.		
Sector:			
Finance:			

ENVIRONMENT

15. Environmental Impact

As part of the recovery process primary producers have been included in LDMG meetings to assist where required. Recovery lead agencies (DEEDI and DERM) are engaged in negotiation with primary producers in this regard.

LOCAL ARRANGEMENTS

TOWN (for Premiers Report)

	Houses still inundated	Yards still inundated	Houses evacuated	People evacuated	Houses affected	Businesses affected	Towns cut off (isolated)
Bundaberg Region	0	0	0	0	0	0	0
North Burnett Region	0	0	0	0	0	0	0

^{*} these figures are daily total (not cumulative).

Chan	ges to Contacts:			

Author:	Date: 21/01/2011	Time: 1500hrs	Sign off: Supt. R T BOND	Date: 21/01/2011	Time: 1500hrs
nature			Signature		

