Version – 1.01a 11/01/2011 **3. Media Issues** (Include brief details of any media related issues)

- Somerset council relocating to Esk LDMG is in operation;
- Bremer River at Ipswich (as at 0145hrs 14/01/11) 11.65m falling (below bridge);
- Brisbane River at Mt Crosby (as at 1706hrs 13/01/11) 17.11m steady 4.76m above bridge;
- Bundamba Creek at Brisbane Rd (as at 1709hrs 13/01/11) 12.48m falling (below bridge).
- Warrego Highway Closures due to road damage. (Road closed during darkness at Minden)
- Ipswich Council commenced Recovery.
- QPS Media received information that Somerset Dam Wall had 'issues'. Assessment conducted by SEQ Water and no faults or issues detected. Media Unit advised.
- Goodna stealing of alcohol from Weroona Hotel, Goodna (flood affected premises).
 Police in attendance and 3 offenders apprehended and charged 3 x stealing for looting.
 Footage taken by Media Unit (Sunrise) and possibly shown on National Media 14/1/2011.

REGIONAL REPORTS

4. Summary Of Past 24 Hours By DDMG / LDMG / Region

(Include brief details of operations; visits, etc)

QPS patrols and staffing levels have been upgraded as a preventative measure to address the possibility of increased levels of opportunistic crime as a result of unoccupied premises. Operations will include 24hr static and mobile patrols of flood affected areas.

5. Projected Operations For Next 24/48 Hours

(Major problems next 24/48 hours. Anticipated resource requirements, including food re-supply)

QPS staffing levels increasing to maintain police presence in flood affected areas whilst maintaining response to calls for service.

Somerset LDMG conducting Helicopters flights to access extent of damage. Somerset LDMG conducting re-supply to isolated areas at Wivenhoe Pocket, Dundas. Both areas identified as being isolated for 1 to 3 weeks depending release of water from dams.

FACTS AND STATISTICS

6. Response

SES Tasks:	Received:	Completed:	
SES Numbers	· ·		
Local:			
Deployed:			
Staff Deployed			· · ·
EMQ:		•	
QFRS:			
QAS:			

Version - 1.01a 11/01/2011	
Resources Available:	
Problems Encountered:	
General Comments:	EMQ preparing for recovery stage which will include an epidemic assessment. A further 120 volunteers have been activated to commence in the lpswich District as of 14/01/11 to undertake incident management team activities and assist in identifying properties affected by flood waters.

SOCIAL

7. Population

Deceased:	Male: Female: Total: Comment:	3 0 3 DATE OF EVENT: 11/11/2011 @ 21:24HRS LOCATION: Date of Event: 12/01/2011 @ 2220hrs Location: Unidentified Male (Believed to be (Identification being managed by Toowoomba MIR)
Injured:	Male: Female: Total: Comment:	Date of Event: 12/01/2011 @ 2301hrs Location: Nil further reported deaths. Nil known
Missing:	Male: Female: Unknown: Total: Comment:	2 0 1 3 3 outstanding jobs referring to 3 missing persons. 37 jobs have been referred to the Ipswich District. Of these 37 jobs the Ipswich District has been able to resolve 34. The outstanding 3 are still the subject of police investigations though are not of significant nature and based on equivocal information.

8. Evacuations

Evacuation Centres Activated:	19 .
Numbers Registered at Centres:	No figures currently available. Red Cross unable to provide exact details.
Numbers Staying in	Ipswich City Council: 897

Centres:	Somerset Council: 384
	Total: 1281
Origin:	As at 0200hrs 14/01/11
Comment:	The coordination of evacuation centres is under constant review to ensure they are adequately supplied and managed to respond to the needs of evacuees. This coordination is being attended to with the input of local government, dept of communities and the QPS. Two police are located at the Showground Evacuation Centre.

9. Community Recovery Centres

Locations:	Ipswich Show grounds in coordination with evacuation centre Show grounds able to take another 150 persons if needed (as at 1230 13/01/11)
Opening hours:	0800 - 1800
Centre:	Consistent flow from evacuation centres
Issues	Nil

10. Health

Public Health:	 Department of Communities concerned about high needs patients and how they will house them at the George Thorn Building. QAS have offered assistance with transport. Ipswich Show Grounds reported two children with chicken pox. Matter referred to Ipswich Health and currently being handled within.
Mental Health:	Nil to report

INFRASTRUCTURE

11. Transport (If roads, airstrips etc closed, include estimated time of opening)

Aviation:	Amberley RAAF Air Base which is currently open and conducting Resupply flights as determined by SDCC. No impact upon Ipswich DDC. Ipswich helipad is currently being used as refueling location for numerous search and rescues flights.
Rail:	Ipswich Rail Line closed, buses running instead.

<u>Version – 1.01a 11/01</u> Road:	 Ipswich Mwy from Goodna to Dinmore has minor water levels over the road surface. Major debris to be removed. Road surface to be checked by Origin Alliance after cleaning and prior to being opened. Origin Alliance advises roads may be open by Saturday 15/1/2011 subject to engineer's approval. Please refer current list of road closures. The relevant signage has been put in place to advise the travelling public. Advise from QPS crews and Council at 0200 hrs 14/01/11. Closed Warrego Highway at Dinmore –open eastbound but closed westbound due to road damage. Warrego Highway at Minden – closed tonight due to landslide – was open to one lane during the day and will be reviewed at first light 14/1/2011 Ipswich Motorway pending inspection after cleaning 14/1/2011. Brisbane Street @ Marsden Parade Brisbane Street – Gordon to East (Planned Openning 0600hrs) Brisbane Street – East to Gordon (Planned Openning 0800hrs)
	Open Rosewood Marburg Road Ipswich Rosewood Road David Trumpy Bridge Warwick Road, Deebing Creek Karrabin Rosewood Road Rosewood Laidley Road
	 SOMERSET REGION All major roads out of the Somerset Region are closed except for the following; Gatton-Esk Rd, Lowood-Minden Rd, Fernvale Rd, Glamorgan Vale Rd and Marburg Rd. Brisbane Valley Rd is open between Esk and Toogoolawah. Roads are in poor condition with large potholes present and some roads are reduced to single lane Many smaller roads within the Region are open to local traffic Brisbane Rd Bundamba accessible over Bundamba Creek. Cars already crossing, many potholes, ICC
Marine:	Moggill Ferry reported via Brisbane DDC
Other:	Both Councils reporting numerous large pot-holes on all major roads. Swanbank Power station has 4000L unleaded and 200000L of diesel, Caltex Booval have 1000L unleaded. Both for emergency vehicles only.

12. Structures

	Ipswich Council has estimated 760 houses affected by flood waters with an anticipated 1500 persons displaced through the flood waters.
Homes and Streets:	Extensive damage to number of domestic properties from Minden to Lowood, Patrick Estate, Coominya, Esk, Toogoolawah, Wivenhoe Pocket and Kilcoy. Also damage to house rural properties. Ipswich and Goodna has seen numerous homes go under water. Full extent will not be known until water

, ÷.

	levels subside and access can be obtained to those locations. QFRS Rapid response group are commencing with these 14/1/11.
Council:	Ipswich City Council offices unaffected. (Somerset) Emergency services are stretched with responding to requests for assistance. Council staff are assisting were possible however, there has been issues getting people to resources and to where they are needed. Somerset Council have relocated to Esk.
Government Offices:	To be assessed when flood waters recede. Rosewood Police station evacuated through flood waters. Two police vehicles isolated in flood waters at Goodna. Planning to recover both vehicles 14/1/2011.
Schools:	School holidays at present.
Hospitals:	Ipswich and St Andrews Hospitals unaffected by the flood waters. Boonah Hospital unaffected (as of 1545hrs 13/01/11) Esk Hospital unaffected (as of 1545hrs 13/01/11)
Dams:	Wivenhoe and Somerset dams – no reported damage to these dams.



13. Services

Communications	en e
	include estimated time of reconnection)
Telephone Network:	Exchange Cnr East/Brisbane Streets – minor low level flooding. Telstra advise their exchange at East & Brisbane Streets has been declared a Red Zone. Also need assistance with asset on Warrego Highway. Telephone communications in Karalee are still under repair.
	No landlines in Fernvale since lunch Tuesday. Intermittent problems with landlines in Lowood. Because of poor communications unable to establish accurately the status of Esk, Toogoolawah and Kilcoy. Emergency services reporting normal telephone use.
Mobile Telephone Network:	Mobile phone coverage has seen improvement throughout the Somerset Region, system appears unable to cope with extent of calls however the number of calls is now reduced.
Radio (2-way):	QPS radio working o.k.
Broadcast Radio / TV:	Nil issues.
Power (If power out, include es	stimated time of reconnection)
Mains power:	 Brisbane Valley homes affected 2500 approx, unknown time of restoration Fassifern Valley 21 homes affected, unknown time of restoration Ipswich and Surrounds, 14500 approx affected, unknown time of total restoration.
Auxiliary power:	
Public Transport	
	Ipswich rail line closed.
1000 C	

 Version – 1.01a 11/01/2011

 Nil problems with water supply at Ipswich.

 Water supply at Lowood is damaged, and water supply currently being address

 by LDMG.

 Nil other issues at Somerset Region.

 Resupply of Lowood water storage by tankers has been completed.

 Sewerage

 Nil problems with sewerage at Ipswich or Somerset.

ECONOMIC

14. INDUSTRY

Sector:	Numerous businesses closed due to the flood waters, but accurate figures unavailable at this stage. DEEDI involved in flood response through DDC.
or:	
Finance:	

ENVIRONMENT

15. Environmental Impact

Opportunistic Crime: 3 jobs reported, 2 at One Mile (burglary, offenders forced entry to private premises and removed property) and 1 at Redbank (offenders entered fenced construction site, forced entry to office building and removed property).

All 3 offences committed in areas subjected to flooding.

Further 3 jobs reported, Booval, Goodna and Woodend (2 x burglary at private premises, 1 x burglary at business address). The business address offence relates to stealing of Icohol from Weroona Hotel, Goodna (flood affected premises). Police in attendance and 3 offenders apprehended and charged 3 x stealing by looting.

LOCAL ARRANGEMENTS

	Houses still inundated	Yards still inundated	Houses evacuated	People evacuated	Houses affected	Businesses affected	Towns cut off (isolated)
Bremer River Height Ipswich 11.15m at 0327 hrs	Nil at 0327 hrs (Council Modeling)	300 – 400 at 0327 hrs (Council Estimate)	760 estimated from Council, unable to confirm	1914	2400 at peak (Council modeling)	150 plus	Dundas and Wivenho e Pocket.
Please add towns as							

TOWN (for Premiers Report)

Version - 1.01a	11/01/2011				
req.				;	

* these figures are daily total (not cumulative).

16. Updates to District/Local Contacts

Changes to Contacts:	Ipswich Council has appointed a Local Recovery Coordinator
----------------------	--

Author: Insp D Preston	Date: 14/1/11	Time: 0600	Sign off: Supt G Pitman	Date: 14/1/11	Time: 0600
Signature		1	Signature		



Situation Report

To:	State Disaster Co-ordination Centre	From:	Ipswich DDC	
CC:				

Date	Time	Sitrep No.
14/01/11	1500hrs	8

SITUATION OVERVIEW

(Local observations)

Forecast for Friday

Mostly fine, just the chance of a brief shower or two. Light to moderate E to SE winds. Max 29

Somerset/Wivenhoe Dams

Somerset Dam current level is 102.87 mAHD and falling. Four sluices are open and the dam is currently discharging about 1,300 m3/s.

Wivenhoe Dam current level is 74.08 mAHD and continuing to fall.

The releases from Wivenhoe Dam are currently about 3,500 m3/s and are being managed to achieve a target flow of around 3,500 m3/s at Moggill. This release will then be maintained to drain the flood age component by Wednesday.

The combined flood event volume in Somerset and Wivenhoe Dams is estimated to be in excess of 2.6 million megalitres.

2. Damage assessment Overview

(Include brief Summary of effects)

Ipswich City Council:

- LDMG meetings scheduled for 1500hrs 14/01/11
- · Evac centres being monitored for resupply
- Rapid assessment being undertaken by QFRS

Somerset Council:

- Fernvale still has some power and it is being reassessed street by street.
- Air Support planned 14/1/2011 to identify extent of damage across Region.

3. Media Issues

(Include brief details of any media related issues)

- D'Aguilar Highway to/from Kilcoy open to vehicles under 4 tonne (1116hrs 14/01/11)
- TMR assessing numerous bridges in Kilcoy (Somerset RC area) due to expected under pavement damage;
- Somerset Regional Council has asked for Moreton Bay Regional Council assistance with restoration of Sandy Creek bridges. Currently 80 persons isolated by destruction of 2 bridges
- Ipswich LDMG have closed 2 Evacuation centres since commencement (1030hrs 14/01/11)
- Somerset LDMG have closed 4 evacuation centres since commencement (1030hrs 14/01/11)
- Bremer River at Ipswich (as at 1155hrs 14/01/11) 9.75m falling (below bridge);
- Brisbane River at Mt Crosby (as at 1206hrs 14/01/11) 17.00 steady 4.65 above bridge;
- Bundamba Creek at Brisbane Rd (as at 0933hrs 14/01/11) 12.33 falling (below bridge).
- Warrego Highway closed during night of 13-14 January 2011 due to landslides at Minden, open one lane each way during daytime.
- Ipswich Mwy expected to reopen by 1900hrs 14/01/11, subject to engineer inspection.

REGIONAL REPORTS

Summary Of Past 24 Hours By DDMG / LDMG / Region

(include brief details of operations; visits, etc)

QPS patrols and staffing levels have been upgraded as a preventative measure to address the possibility of increased levels of opportunistic crime as a result of unoccupied premises. Operations will include 24hr static and mobile patrols of flood affected areas.

Ipswich LDMG

- Council call centre fielding majority calls re when can I go home, is it safe to enter, what do I
 do with rubbish Community are very 'calm'
- Council appointed Local Recovery Coordinator

Somerset LDMG

· Reports of Dundas and Wivenhoe Pocket, supplies have been organized.

5. Projected Operations For Next 24/48 Hours

(Major problems next 24/48 hours. Anticipated resource requirements, including food re-supply)

S staffing levels increasing to maintain police presence in flood affected areas whilst maintaining response to calls for service.

Somerset LDMG conducting Helicopters flights to access extent of damage. Somerset LDMG conducting re-supply to isolated areas at Wivenhoe Pocket, Dundas. Both areas identified as being isolated for 1 to 3 weeks depending release of water from dams. Ipswich LDMG conducting Rapid Assessments and fly over assessments by QFRS and SES IPSWICH LDMG to consolidate evacuation centres as people returning to homes

FACTS AND STATISTICS

6. Response

SES Tasks:	Received:	Completed:
SES Numbers		
Local:	S.	
Deployed:		
Staff Deployed		e

Version - 1.01a 11/01/2011	
EMQ:	
QFRS:	
QAS:	
Resources Available:	······································
Problems Encountered:	
General Comments:	EMQ preparing for recovery stage which will include an epidemic assessment. A further 120 volunteers have been activated to commence in the Ipswich District as of 14/01/11 to undertake incident management team activities and assist in identifying properties affected by flood waters.

SOCIAL

7. Population

Deceased:	Male: Female: Total: Comment:	3 0 3 DATE OF EVENT: 11/11/2011 @ 21:24HRS LOCATION: Date of Event: 12/01/2011 @ 2220hrs Location: Unidentified Male (Believed to be : (Identification being managed by Toowoomba MIR) Date of Event: 12/01/2011 @ 2301hrs Location:
Injured:	Male: Female: Total: Comment:	Nil further reported deaths. Nil known
M issing:	Male: Female: Unknown: Total: Comment:	0 0 0 0 0 outstanding jobs 37 jobs have been referred to the Ipswich District since the commencement of the Ipswich DDC. <u>All</u> investigations have been carried out by staff from Ipswich CIB.

8. Evacuations

Evacuation Centres Activated:	19
Numbers Registered at Centres:	No figures currently available. Red Cross unable to provide exact details.
Numbers Staying in Centres:	Ipswich City Council: 749 (10 locations, 2 now closed) Somerset Council: 132 (8 locations, 4 now closed) Total: 881

Origin:	As at 1027hrs 14/01/11
Comment:	The strategy is to consolidate centre's to assist with resource and distribution matters, as numbers reduce. (ICC 1107hrs 14/01/11)
	The coordination of evacuation centres is under constant review to ensure they are adequately supplied and managed to respond to the needs of evacuees. This coordination is being attended to with the input of local government, dept of communities and the QPS. Two police are located at the Showground Evacuation Centre.

9. Community Recovery Centres

Locations:	Ipswich Show grounds in coordination with evacuation centre			
20 10	a de la constante de la consta	а. Э		
Opening hours:	0800 - 1800	a de la constante de		
, ibers Utilising Centre:	Consistent flow from evacuation centres	3		
Issues	Nil			

10. Health

Public Health:	 Ipswich Show Grounds reported two children with chicken pox. Matter referred to Ipswich Health and currently being handled within. Ipswich Hospital currently working with skeleton crew
Mental Health:	Nil to report

INFRASTRUCTURE

11. Transport

(If roads, airstrips etc closed, include estimated time of opening)

Aviation:	Amberley RAAF Air Base which is currently open and conducting Resupply flight as determined by SDCC. No impact upon Ipswich DDC. Ipswich helipad is currently being used as refueling location for numerous search and rescues flights.
Rail:	Ipswich Rail Line closed, buses running instead.
Road:	Please refer current list of road closures. The relevant signage has been put in place to advise the travelling public. Advise from QPS crews and Council at 0200 hrs 14/01/11.
	 Closed Warrego Highway at Dinmore –open eastbound but closed westbound due to road damage. Warrego Highway at Minden – currently being reviewed for safety, closed

Version - 1.01a 11/01/2011	
	 overnight Ipswich Motorway expected to be opened by 1900hrs 14/01/11. Subject to engineer approval by Origin Alliance. Brisbane Street @ Marsden Parade
	Open
	Rosewood Marburg Road
	 Ipswich Rosewood Road
¢.	Ipswich Boonah Road
	David Trumpy Bridge Wassisk Based Dashing Crack
	 Warwick Road, Deebing Creek Brisbane Street, West Ipswich (One Mile Bridge)
	Karrabin Rosewood Road
	Rosewood Laidley Road
	Council crews continue to inspect and repair the City's road network.
0,7	 SOMERSET REGION All major roads out of the Somerset Region are closed except for the following; Gatton-Esk Rd, Lowood-Minden Rd, Fernvale Rd, Glamorgan Vale Rd and Marburg Rd. Brisbane Valley Rd is open between Esk and Toogoolawah. Roads are in poor condition with large potholes present and some roads are reduced to single lane
	 Many smaller roads within the Region are open to local traffic
:	 D'Aguilar Highway to/from Kilcoy open to vehicles under 4 tonne (1116hrs 14/01/11)
Marine:	Moggill Ferry reported via Brisbane DDC
Other:	Both Councils reporting numerous large pot-holes on all major roads. Swanbank Power station has 4000L unleaded and 200000L of diesel, Caltex Booval have 1000L unleaded. Both for emergency vehicles only.

12. Structures

Homes and Streets:	 QFRS Rapid response group are commencing Damage assessments today and will be followed with SES crews doing on-site damage/assistance surveys. Est. 768 Urban streets impacted as well as Rosewood, Marburg, Thagoona, resulting in approx 10,000 properties affected. Our current estimate is that there is 2400 houses impacted by flood waters.
Council:	Ipswich City Council offices unaffected. Somerset Council have relocated to Esk. Emergency services are stretched with responding to requests for assistance. Council staff are assisting were possible however, there has been issues getting people to resources and to where they are needed
Government Offices:	To be assessed when flood waters recede. Rosewood Police station operational with minor resources after flooding, Electrician currently conducting full check. (1230 14/01/11)
Schools:	School holidays at present.
Hospitals:	All hospitals in DDC unaffected.
Dams:	Wivenhoe and Somerset dams - no reported damage to these dams.

.

Version – 1.01a 11/01/2011 13. Services

. •

.

Communications	
	t, include estimated time of reconnection)
Telephone Network:	Exchange Cnr East/Brisbane Streets – minor low level flooding. Telstra advise their exchange at East & Brisbane Streets has been declared a Red Zone. Also need assistance with asset on Warrego Highway. Telephone communications in Karalee are still under repair. No landlines in Fernvale since lunch Tuesday. Intermittent problems with landlines in Lowood.
Mobile Telephone Network:	Mobile phone coverage has seen improvement throughout the Somerset Region, system appears unable to cope with extent of calls however the number of calls is now reduced.
Radio (2-way):	QPS radio working o.k.
Broadcast Radio / TV:	Nil issues.
	estimated time of reconnection)
Mains power:	 Brisbane Valley 3842 homes affected, unknown time of restoration Fassifern Valley nil homes affected
	 Ipswich and Surrounds, 11394 affected, unknown time of total restoration. (Data as of 1417hrs 14/01/11)
	restoration.
Auxiliary power:	restoration. (Data as of 1417hrs 14/01/11) Energex currently assessing the safety of switching power back on to unaffected
	restoration. (Data as of 1417hrs 14/01/11) Energex currently assessing the safety of switching power back on to unaffected
	restoration. (Data as of 1417hrs 14/01/11) Energex currently assessing the safety of switching power back on to unaffected
	restoration. (Data as of 1417hrs 14/01/11) Energex currently assessing the safety of switching power back on to unaffected areas.
Auxiliary power: Public Transport	restoration. (Data as of 1417hrs 14/01/11) Energex currently assessing the safety of switching power back on to unaffected areas.
Public Transport	restoration. (Data as of 1417hrs 14/01/11) Energex currently assessing the safety of switching power back on to unaffected areas. Ipswich rail line closed. Unknown time frame for recommencement Nil problems with water supply at Ipswich. Resupply of Lowood water storage by tankers has been completed.

ECONOMIC

14. INDUSTRY

Sector:	Numerous businesses closed due to the flood waters, but accurate figures unavailable at this stage. DEEDI involved in flood response through DDC.
Sector:	
Finance:	

Version – 1.01a 11/01/2011 ENVIRONMENT

15. Environmental Impact

Opportunistic Crime: 11 jobs reported since commencement

1 @ Redbank, 3 @ One Mile, 2 @ Leichhardt, 1 @ Riverview, 1 @ North Booval, 1 @ Barellan Point, 1 @ Ipswich, 1 @ Redbank Plains

New offences since last report include 2 businesses (1 at lpswich and 1 at Redbank Plains) and 1 Burglary at One Mile. Properties broken into and property stolen.

LOCAL ARRANGEMENTS

4		6
		L
1		
Υ.	 /	

TOWN (for Premiers Report)

	Houses still inundated	Yards still inundated	Houses evacuated	People evacuated	Houses affected	Businesses affected	Towns cut off (isolated)
Bremer River Height Ipswich 9.45m at 1509 hrs	Nil at 0327 hrs (Council Modeling)	300 – 400 at 0327 hrs (Council Estimate)	760 estimated from Council, unable to confirm	890 (as of 1100hrs 14/01/11 ICC)	2400 at peak (Council modeling)	150 plus	Dundas and Wivenhoe Pocket.
Please add towns as req.							

* these figures are daily total (not cumulative).

Updates to District/Local Contacts

Changes to Contacts: Ipswich Council has appointed a Local Recovery Coordinator

Author:	Date:	Time:	Sign off:	Date:	Time: 1500
A/S/C DL WALKER	14/1/11	1500	Supt G Pitman	14/1/11	
Signature			Signature		



Situation Report

To:	State Disaster Co-ordination Centre	From:	Ipswich DDC	
CC:	*			

Date	Time	Sitrep No.
14/01/11	1930hrs	9

SITUATION OVERVIEW

1. Weather

(Local observations)

Forecast for Friday

Mostly fine, just the chance of a brief shower or two. Light to moderate E to SE winds. Max 29

Somerset/Wivenhoe Dams

Somerset Dam current level is 102.87 mAHD and falling. Four sluices are open and the dam is currently discharging about 1,300 m3/s.

Wivenhoe Dam current level is 74.08 mAHD and continuing to fall.

e releases from Wivenhoe Dam are currently about 3,500 m3/s and are being managed to achieve a bright flow of around 3,500 m3/s at Moggill. This release will then be maintained to drain the flood storage component by Wednesday.

The combined flood event volume in Somerset and Wivenhoe Dams is estimated to be in excess of 2.6 million megalitres.

2. Damage assessment Overview

(Include brief Summary of effects)

Ipswich City Council:

- LDMG meetings scheduled for 1500hrs 14/01/11, nil further reports
- Evac centres being monitored for resupply
- Rapid assessment being undertaken by QFRS, SES door knocks also being undertaken.

Somerset Council:

• Fernvale still has some power and it is being reassessed street by street.

Rapid assessment teams of QFRS and SES also activating.

3. Media Issues

(Include brief details of any media related issues)

- Ipswich LDMG have closed 6 Evacuation centres since commencement (1030hrs 14/01/11)
- Ipswich Mwy opened from Cunningham Hwy to Logan Mwy reduced speed (1830hrs 14/01/11)
- Warrego Hwy opened through Minden day and Night reduced speed (1600hrs 14/01/11)
- D'Aguilar Highway to/from Kilcoy open to vehicles under 4 tonne (1116hrs 14/01/11)
- TMR assessing numerous bridges in Kilcoy (Somerset RC area) due to expected under pavement damage;
- Somerset Regional Council has asked for Moreton Bay Regional Council assistance with restoration of Sandy Creek bridges. Currently 80 persons isolated by destruction of 2 bridges
- Somerset LDMG have closed 4 evacuation centres since commencement (1030hrs 14/01/11)
- Bremer River at Ipswich (as at 1729hrs 14/01/11) 9.25m falling (below bridge);
- Brisbane River at Mt Crosby (as at 1730hrs 14/01/11) 16.95m steady 4.65 above bridge;
- Bundamba Creek at Brisbane Rd (as at 1641hrs 14/01/11) 12.23m falling (below bridge).

REGIONAL REPORTS

4. Summary Of Past 24 Hours By DDMG / LDMG / Region

(Include brief details of operations; visits, etc)

QPS patrols and staffing levels have been upgraded as a preventative measure to address the possibility of increased levels of opportunistic crime as a result of unoccupied premises. Operations will include 24hr static and mobile patrols of flood affected areas.

Ipswich LDMG

Council appointed Local Recovery Coordinator

Somerset LDMG

- Lowood / Fernvale area have supply issues with power and telecommunications
- Dundas delivery has occurred, nil further requirements to date (1750hrs 14/01/11)
- Wivenhoe Pocket delivery no longer required due to roads being re opened (1800 14/01/11)
- Kilcoy roads opened and local IGA to be restocked for general use.

Projected Operations For Next 24/48 Hours

Major problems next 24/48 hours. Anticipated resource requirements, including food re-supply)

QPS staffing levels increasing to maintain police presence in flood affected areas whilst maintaining response to calls for service.

Karalee Evacuation centre to be handed from Police control to Red cross at 0900hrs on Saturday 15/1/2011

Somerset LDMG conducting Helicopters flights to access extent of damage.

Ipswich LDMG conducting Rapid Assessments and fly over assessments by QFRS and SES IPSWICH LDMG to continue consolidation of evacuation centres as people returning to homes

FACTS AND STATISTICS

6. Response

Received:	Completed:		
	÷ •		
	Received:		

Version ~ 1.01a 11/01/2011	
Local:	
Deployed:	
Staff Deployed	
EMQ:	
QFRS:	
QAS:	
Resources Available:	
Problems Encountered:	
General Comments:	EMQ preparing for recovery stage which will include an epidemic assessment. A further 120 volunteers have been activated to commence in the Ipswich District as of 14/01/11 to undertake incident management team activities and assist in identifying properties affected by flood waters.



Deceased: Male: 3 Female: 0 Total: 2 Comment: DATE OF EVENT: 11/11/2011 @ 21:24HRS LOCATION: Date of Event: 12/01/2011 @ 2220hrs Location: Unidentified Male (Believed to be (Identification being managed by Toowoomba MIR) Date of Event: 12/01/2011 @ 2301hrs Location: Nil further reported deaths (1900hrs 14/01/11). Male: Female: Injured: Total: Nil known Comment: Male: 0 Female: 0 0 Unknown: 0 Total: Missing: 0 outstanding jobs 37 jobs have been referred to the Ipswich Comment: District since the commencement of the Ipswich DDC. All investigations have been carried out by staff from Ipswich CIB. Nil further reported missing persons (1900hrs 14/01/11)

8. Evacuations

Evacuation Centres Activated:	14
Numbers Registered at	No figures currently available. Red Cross unable to provide exact details.

Centres:			
Numbers Staying in Centres:	Ipswich City Council: 471 (6 locations, 6 now closed) Somerset Council: 277 (8 locations, 4 now closed) Kilcoy centre added Total: 748		
Origin:	As at 1725hrs 14/01/11		
Comment:	Ipswich City council have had a further 4 centres close down since last report		

9. Community Recovery Centres

Locations:	Ipswich Show grounds in coordination with evacuation centre		
Opening hours:	0800 - 1800		
Numbers Utilising	Consistent flow from evacuation centres		
Centre:			
Issues	Nil		

10. Health

Public Health:	Ipswich Hospital currently working with skeleton crew			
ntal Health:	Nil to report	•		

INFRASTRUCTURE

11. Transport

(If roads, airstrips etc closed, include estimated time of opening)

Aviation:	Amberley RAAF Air Base which is currently open and conducting Resupply fligh as determined by SDCC. No impact upon Ipswich DDC. Ipswich helipad is currently being used as refueling location for numerous search and rescues flights.				
Rail:	Ipswich Rail Line closed, buses running instead.				
Road:	 Please refer current list of road closures. The relevant signage has been put in place to advise the travelling public. Advise from QPS crews and Council at 1800 hrs 14/01/11. Closed Brisbane Street @ Marsden Parade 				
	Open				

Version - 1.01a 11/01/2011	
	 Ipswich Mwy open between Cunnigham and Logan both ways (1830 14/01/11) Warrego Hwy open through Minden night and Day (1620hrs 14/01/11) Mt Crosby Rd opened through to Jindalee (1900hrs 14/01/11) Rosewood Marburg Road Ipswich Rosewood Road Ipswich Boonah Road David Trumpy Bridge Warwick Road, Deebing Creek Brisbane Street, West Ipswich (One Mile Bridge) Karrabin Rosewood Road Rosewood Laidley Road
	Council crews continue to inspect and repair the City's road network.
	 SOMERSET REGION Open Gatton-Esk Rd, Lowood-Minden Rd, Fernvale Rd, Glamorgan Vale Rd and Marburg Rd. Brisbane Valley Rd between Esk and Toogoolawah. Roads are in poor condition with large potholes present and some roads
т. Т.	 are reduced to single lane Many smaller roads within the Region are open to local traffic D'Aguilar Highway to/from Kilcoy open to vehicles under 4 tonne (1116hrs 14/01/11)
Marine:	Moggill Ferry reported via Brisbane DDC
Other:	Both Councils reporting numerous large pot-holes on all major roads. Swanbank Power station has 4000L unleaded and 200000L of diesel, Caltex Booval have 1000L unleaded. Both for emergency vehicles only.

12. Structures

.

{

	QFRS Rapid response group are commencing Damage assessments today and will be followed with SES crews doing on-site damage/assistance surveys.				
omes and Streets:	Est. 768 Urban streets impacted as well as Rosewood, Marburg, Thagoona, resulting in approx 10,000 properties affected. Our current estimate is that there is 2400 houses impacted by flood waters.				
Council:	Ipswich City Council offices unaffected. Somerset Council have relocated to Esk. Emergency services are stretched with responding to requests for assistance. Council staff are assisting were possible however, there has been issues getting people to resources and to where they are needed.				
Government Offices:	To be assessed when flood waters recede.				
Schools:	School holidays at present.				
Hospitals:	All hospitals in DDC unaffected.				
Dams:	Wivenhoe and Somerset dams – no reported damage to these dams.				

Version – 1.01a 11/01/2011 Communications						
	A limit of the definition of the second second second					
	t, include estimated time of reconnection)					
Telephone Network:	Telephone communications in Karalee are still under repair.					
	No landlines in Fernvale since lunch Tuesday.					
	Intermittent problems with landlines in Lowood.					
Mobile Telephone	one Mobile phone coverage has seen improvement throughout the Somerset f					
Network:						
Radio (2-way):	QPS radio working o.k.					
Broadcast Radio / TV:	Nil issues.					
Power						
the second se	estimated time of reconnection)					
Mains power:	 Brisbane Valley 2272 homes affected, unknown time of restoration 					
- -	 Ipswich and Surrounds, 8293 affected, unknown time of total 					
l	restoration. (Decrease from approx 18000 in past 24hrs)					
	(Data as of 1829hrs 14/01/11)					
	Energex currently assessing the safety of switching power back on to unaffected					
	areas.					
Auxiliary power:						
Public Transport						
Public Transport	Ipswich rail line closed. Unknown time frame for recommencement. No travel					
Public Transport	Ipswich rail line closed. Unknown time frame for recommencement. No travel between Ipswich to Sherwood.					
Public Transport Water	between Ipswich to Sherwood.					
·	between Ipswich to Sherwood. Nil problems with water supply at Ipswich.					
	between Ipswich to Sherwood.					
·	between Ipswich to Sherwood. Nil problems with water supply at Ipswich.					

CONOMIC

1

14. INDUSTRY

Sector:	Numerous businesses closed due to the flood waters, but accurate figures unavailable at this stage. DEEDI involved in flood response through DDC.			
Sector:				
Finance:				

ENVIRONMENT

15. Environmental Impact

Opportunistic Crime: 14 jobs reported since commencement

1 @ Redbank, 3 @ One Mile, 3 @ Leichhardt, 1 @ Riverview, 2 @ North Booval, 1 @ Barellan

Point, 1 @ Ipswich, 1 @ Redbank Plains, 1 @ Wulkuraka

New offences since last report include Burglary at Wulkuraka, Stealing at North Booval, Burglary at Leichhardt

LOCAL ARRANGEMENTS

TOWN (for Premiers Report)

4	Houses still inundated	Yards still inundated	Houses evacuated	People evacuated	Houses affected	Businesses affected	Towns cut off (isolated)
b. emer rer pswich 9.25m at 1729 hrs	Nil at 0327 hrs (Council Modeling)	300 – 400 at 0327 hrs (Council Estimate)	760 estimated from Council, unable to confirm	890 (as of 1100hrs 14/01/11 ICC)	2400 at peak (Council modeling)	150 plus	Dundas and Wivenhoe Pocket.
Piease add towns as req.					9 21		

PLEASE NOTE: NO NEW INFORMATION FOR ABOVE FIGURES SUPPLIED FROM COUNCIL

* these figures are daily total (not cumulative).

16. Updates to District/Local Contacts

Changes to Contacts:	lpswi	ch Council	has appointed a Local Recov	very Coordinator	
	Defe	T :	0:		
S/C DL WALKER	Date: 14/1/11	Time: 1930	Sign off: Supt G Pitman	Date: 14/1/11	Time: 1930
Signature			Signature		



Situation Report

To:	State Disaster Co-ordination Centre	From:	Ipswich DDC	
CC:				
		5 BO	*	

Date	Time	Sitrep No.	
14/01/11	2200hrs	10	

SITUATION OVERVIEW

Weather

(Local observations)

Forecast for Friday

Mostly fine, just the chance of a brief shower or two. Light to moderate E to SE winds. Max 29

Saturday Mostly fine, possible shower Max 29

Somerset/Wivenhoe Dams

Somerset Dam current level is 102.87 mAHD and falling. Four sluices are open and the dam is currently discharging about 1,300 m3/s.

Wivenhoe Dam current level is 74.08 mAHD and continuing to fall.

The releases from Wivenhoe Dam are currently about 3,500 m3/s and are being managed to achieve a the release the flow of around 3,500 m3/s at Moggill. This release will then be maintained to drain the flood storage ponent by Wednesday.

The combined flood event volume in Somerset and Wivenhoe Dams is estimated to be in excess of 2.6 million megalitres.

2. Damage assessment Overview

(Include brief Summary of effects)

Ipswich City Council:

- Evac centres being monitored for resupply
- Rapid assessment being undertaken by QFRS, SES door knocks also being undertaken.

Somerset Council:

- Fernvale still has some power and it is being reassessed street by street.
- Rapid assessment teams of QFRS and SES also activating.

3. Media Issues

(Include brief details of any media related issues)

- Ipswich DDC advised by SIB of Governor General visitation itinerary for 16/01/11
- Ipswich LDMG have closed 6 Evacuation centres since commencement (1030hrs 14/01/11)
- Ipswich Mwy opened from Cunningham Hwy to Logan Mwy reduced speed (1830hrs 14/01/11)
- Warrego Hwy opened through Minden day and Night reduced speed (1600hrs 14/01/11)
- D'Aguilar Highway to/from Kilcoy open to vehicles under 4 tonne (1116hrs 14/01/11)
- TMR assessing numerous bridges in Kilcoy (Somerset RC area) due to expected under pavement damage;
- Somerset LDMG have closed 4 evacuation centres since commencement (1030hrs 14/01/11)
- Bremer River at Ipswich (as at 2027hrs 14/01/11) 9.05m steady (below bridge);
- Brisbane River at Mt Crosby (as at 2036hrs 14/01/11) 16.89m steady 4.54 above bridge;
- Bundamba Creek at Brisbane Rd (as at 1833hrs 14/01/11) 12.23m steady (below bridge).

REGIONAL REPORTS

Summary Of Past 24 Hours By DDMG / LDMG / Region

(Include brief details of operations; visits, etc)

QPS patrols and staffing levels have been upgraded as a preventative measure to address the possibility of increased levels of opportunistic crime as a result of unoccupied premises. Operations will include 24hr static and mobile patrols of flood affected areas.

Ipswich LDMG

- Contact person changed to Tony TRACE
- Governor Ms Penelope Wensley, visited the LDMG meeting this morning. Deputy Premier and Minister for Health, Paul Lucas visited this afternoons LDMG meeting.

Somerset LDMG

- Town water has been restored and the sewage system is operational in Kilcoy
- Kilcoy evacuation centre has been closed as all persons contained therein have been able to
 - leave, and the same for local motels and Hotels. It can be reopened at short notice

5. Projected Operations For Next 24/48 Hours

jor problems next 24/48 hours. Anticipated resource requirements, including food re-supply)

QPS staffing levels increasing to maintain police presence in flood affected areas whilst maintaining response to calls for service.

Karalee Evacuation centre to be handed from Police control to Red cross at 0900hrs on Saturday 15/1/2011

Somerset LDMG conducting Helicopters flights to access extent of damage.

Ipswich LDMG conducting Rapid Assessments and fly over assessments by QFRS and SES IPSWICH LDMG to continue consolidation of evacuation centres as people returning to homes

FACTS AND STATISTICS

6. Response

SES Tasks:	Received:	Completed:
SES Numbers		

Version - 1.01a 11/01/2011				
Local:	·			
Deployed:	 			
Staff Deployed	 the grant		 	
EMQ:				
QFRS:	 		 	
QAS:	 	-1		
Resources Available:				
Problems Encountered:				
General Comments:				

÷

SOCIAL

7. Population

Deceased:	Male: Female: Total: Comment:	3 0 3 DATE OF EVENT: 11/11/2011 @ 21:24HRS LOCATION: Date of Event: 12/01/2011 @ 2220hrs Location: Unidentified Male (Believed to be (Identification being managed by Toowoomba MIR) Date of Event: 12/01/2011 @ 2301hrs
Injured:	Male: Female: Total: Comment:	Nil further reported deaths (1900hrs 14/01/11).
Missing:	Maie: Female: Unknown: Total: Comment:	0 0 0 0 outstanding jobs 37 jobs have been referred to the Ipswich District since the commencement of the Ipswich DDC. <u>All</u> investigations have been carried out by staff from Ipswich CIB.
		Nil further reported missing persons (1900hrs 14/01/11)

8. Evacuations

Evacuation Centres Activated:	14
Numbers Registered at Centres:	No figures currently available. Red Cross unable to provide exact details.
Numbers Staying in	Ipswich City Council: 471 (6 locations, 6 now closed)

Centres:	Somerset Council: 277 (8 locations, 4 now closed)
	Total: 748
Origin:	As at 1925hrs 14/01/11
Comment:	Move of residents back to Riverview Gardens is complete – Ripley is now closed.
	Resource Distribution Centre operating at the lpswich Show Grounds to re-supply other centres.

9. Community Recovery Centres

Locations:	Ipswich Show grounds in coordination with evacuation centre		
Opening hours:	0800 - 1800		
Numbers Utilising Centre:	Consistent flow from evacuation centres		
Issues	Nil		

10. Health

Public Health:	Ipswich Hospital currently working with skeleton crew			
Mental Health:	Nil to report			
12,				

REFRASTRUCTURE

11. Transport

(If roads, airstrips etc closed, include estimated time of opening)

Aviation:	Amberley RAAF Air Base which is currently open and conducting Resupply flights as determined by SDCC. No impact upon Ipswich DDC. Ipswich helipad is currently being used as refueling location for numerous search and rescues flights.
Rail:	Ipswich Rail Line closed, buses running instead.
Road:	Please refer current list of road closures. The relevant signage has been put in place to advise the travelling public. Advise from QPS crews and Council at 1800 hrs 14/01/11.
۰.	Closed Brisbane Street @ Marsden Parade
	 Brisbane Street – One Mile Bridge King Edward Parade

Version - 1.01a 11/01/2011	
	Ferrett Street @ Gladstone Road
	Queensborough Parade, Karalee
	Albatross Street, Karalee
27 63	Riverside Avenue, Barellan Point
	Marsden Parade, Ipswich
	Lower James Street, Goodna
	Lower William Street, Goodna
<i>2</i>	Woogaroo Street, Goodna Khola Beed, (Brinbane Biver)
	Kholo Road, (Brisbane River)
	Junction Road, Karalee from Lyndon Way to Bendemeer Bromer Berede, Weedend
	Bremer Parade, Woodend Bescherry Parade, Woodend
	Roseberry Parade, Woodend
	Open
	 Ipswich Mwy open between Cunnigham and Logan both ways (1830 14/01/11)
	• Warrego Hwy open through Minden night and Day (1620hrs 14/01/11)
	 Mt Crosby Rd opened through to Jindalee (1900hrs 14/01/11)
	Rosewood Marburg Road
V -7	Ipswich Rosewood Road
	Ipswich Boonah Road
	David Trumpy Bridge
	Warwick Road, Deebing Creek
	Brisbane Street, West Ipswich (One Mile Bridge)
	Karrabin Rosewood Road
	 Rosewood Laidley Road
	Limestone Street – Gordon to East
	Creek Street/Gledson Street @ Bundamba Creek
	 Jacaranda Street at Nathan Street
	 Junction Road, Karalee from Mt Crosby to School
	Old Toowoomba Road at 3 Mile Bridge
	Sydney Street, Brassall
	Thagoona Haigslea Road
	 Mt Crosby Road near the treatment works at Tantivy Hill
	Mt Crosby Road @ Sandy Creek
	 Simmons Road, North Ipswich
	Cypress Street, North Ipswich
	Tantivy Road, North Ipswich
	 Mill Street, Goodna from Bertha Street to Enid Street
	 Albion St & Kingsmill Rd (Hancock Bridge – reduced speed)
×	King Edward Parade
	Rosewood Warrill View Road
11	Hunter Street, Brassall
	 Pine Mountain Road at Bodies store – Mihi Creek
	 Fernvale Road – Ipswich State High School
	 Smith Street, Goodna – Queen, Stuart
	 Smith Street, Goodna – Collingwood Drive East
	Barram Street, Goodna
	 William Street, Goodna
	Council crews continue to inspect and repair the City's road network.
	SOMERSET REGION
	Open
	 Gatton-Esk Rd, Lowood-Minden Rd, Fernvale Rd, Glamorgan Vale Rd
	and Marburg Rd.

Version - 1.01a 11/01	/2011		
	 Brisbane Valley Rd between Esk and Toogoolawah. Roads are in poor condition with large potholes present and some roads are reduced to single lane Many smaller roads within the Region are open to local traffic D'Aguilar Highway to/from Kilcoy open to vehicles under 4 tonne (1116hrs 14/01/11) 		
Marine:	Moggill Ferry reported via Brisbane DDC		
Other:	Both Councils reporting numerous large pot-holes on all major roads.		
	Swanbank Power station has 4000L unleaded and 200000L of diesel, Caltex Booval have 1000L unleaded. Both for emergency vehicles only.		

12. Structures

л:	QFRS expect 80% of city will be inspected by COB 14/01/11. EMQ advises that the expect the SES damage/assistance surveys to be completed by 4pm 15/01/11.
Homes and Streets:	Est. 768 Urban streets impacted as well as Rosewood, Marburg, Thagoona, resulting in approx 10,000 properties affected. Our current estimate is that there is 2400 houses impacted by flood waters.
Council:	Ipswich City Council offices unaffected.
	Somerset Council have relocated to Esk. Emergency services are stretched with responding to requests for assistance. Council staff are assisting were possible however, there has been issues getting people to resources and to where they are needed.
Government Offices:	To be assessed when flood waters recede.
Schools:	School holidays at present.
Hospitals:	All hospitals in DDC unaffected.
Dams:	Wivenhoe and Somerset dams – no reported damage to these dams.

T. Services

Communications	it, include estimated time of reconnection)			
Telephone Network:	Telephone communications in Karalee are still under repair.			
	No landlines in Fernvale since lunch Tuesday. Intermittent problems with landlines in Lowood.			
Mobile Telephone Network:	Mobile phone coverage has seen improvement throughout the Somerset Region			
Radio (2-way):	QPS radio working o.k.			
Broadcast Radio / TV:	Nil issues.			
Power	,,,			
(If power out, include of	estimated time of reconnection)			
Mains power:	 Brisbane Valley 2272 homes affected, unknown time of restoration Ipswich and Surrounds, 8293 affected, unknown time of total restoration. (Decrease from approx 18000 in past 24hrs) 			

Version - 1.01a 11/01/2011	-
	(Data as of 1829hrs 14/01/11)
	Energex currently assessing the safety of switching power back on to unaffected areas.
	Power restored for parts of Karana Downs unknown if and when full recovery (2030hrs 14/01/11 local police relayed info)
	Power still cut north of Toogoolawah, 4 poles need replacing
Auxiliary power:	
Public Transport	
	Ipswich rail line closed. Unknown time frame for recommencement. No travel between Ipswich to Sherwood.
Water	
	Nil problems with water supply at Ipswich. Nil other issues at Somerset Region.
Sewerage	
	Nil problems with sewerage at Ipswich or Somerset.

ECONOMIC

14. INDUSTRY

Sector:	Numerous businesses closed due to the flood waters, but accurate figures unavailable at this stage. DEEDI involved in flood response through DDC.
Sector:	
Finance:	· ·

VIRONMENT

15. Environmental Impact

Opportunistic Crime: 14 jobs reported since commencement

1 @ Redbank, 3 @ One Mile, 3 @ Leichhardt, 1 @ Riverview, 2 @ North Booval, 1 @ Barellan Point, 1 @ Ipswich, 1 @ Redbank Plains, 1 @ Wulkuraka

New offences since last report include Burglary at Wulkuraka, Stealing at North Booval, Burglary at Leichhardt

LOCAL ARRANGEMENTS

TOWN (for Premiers Report)

Version - 1.01a 11/01/2011

	Houses still inundated	Yards still inundated	Houses evacuated	People evacuated	Houses affected	Businesses affected	Towns cut off (isolated)
Bremer River Height Ipswich 9.25m at 1729 hrs	Nil at 0327 hrs (Council Modeling)	300 – 400 at 0327 hrs (Council Estimate)	760 estimated from Council, unable to confirm	890 (as of 1100hrs 14/01/11 ICC)	2400 at peak (Council modeling)	150 plus	Dundas and Wivenhoe Pocket.
Please add towns as req.							

PLEASE NOTE: NO NEW INFORMATION FOR ABOVE FIGURES SUPPLIED FROM COUNCIL

* these figures are daily total (not cumulative).

16. Updates to District/Local Contacts

	inges to Contacts:	Ipswich Council has appointed a Local Recovery Coordinator	
1			

Author:	Date:	Time:	Sign off:	Date:	Time: 1900
A/S/C DL WALKER	14/1/11	1900	Supt G Pitman	14/1/11	
Signature			Signature		




Situation Report

To:	State Disaster Co-ordination Centre	From:	Ipswich DDC
CC:			
4			

Date	Time	Sitrep No.
15/01/11	0600hrs	11

SITUATION OVERVIEW



(Local observations)

Forecast for Saturday

Mostly fine, just the chance of a brief shower or two. Light to moderate E to SE winds. Max 29

2. Damage assessment Overview

(Include brief Summary of effects)

Ipswich City Council:

On-going with rapid assessment to be completed. Various Major roads in need of minor repairs.
 Somerset Council.

Kilcoy – Two bridge (Cedarvale and Beaconsfield) are damaged and impassable.



Media Issues

clude brief details of any media related issues)

- Ipswich Mwy Ipswich to Goodna opened.
- Recovery / Clean up has attracted numerous reporters to the area. Police patrols increased to address any issues. Nil looting / flood related matters reported to 0400 hrs.

REGIONAL REPORTS

4. Summary Of Past 24 Hours By DDMG / LDMG / Region

(Include brief details of operations; visits, etc)

QPS patrols and operational staffing levels have been upgraded as a preventative measure to address the possibility of increased levels of opportunistic crime as a result of unoccupied premises. Operations will include 24hr static and mobile patrols of flood affected areas.

Ipswich LDMG

- Contact person changed to
- LDMG negotiating use of Military members for Clean Up.

Somerset LDMG

- Kilcoy food store was resupplied by road from Woodford. The Hospital and local pharmacy have now re-stocked their medical supplies.
- Wivenhoe Pocket and Dundas continue to be isolated and will be for weeks to follow. Food drops currently being considered for both areas.

5. Projected Operations For Next 24/48 Hours

(Major problems next 24/48 hours. Anticipated resource requirements, including food re-supply)

Increased QPS operational staffing levels utilized to patrol flood affected areas within the Ipswich police District.

Somerset LDMG conducting Helicopters flights to access extent of damage.

Ipswich LDMG conducting Rapid Assessments and fly over assessments by QFRS and SES – Ipswich CBD 80% complete by COB Friday and SES assessments completed by 4.00pm today. Re-supply operations for Wivenhoe and Dundas areas Somerset.



FACTS AND STATISTICS

6. Response

SES Tasks:	Received:	Completed:	
SES Numbers			
Local:			
Deployed:	17.		
Staff Deployed			
EMQ:			
QFRS:			
QAS:			
Resources Available:			
lems Encountered:			
General Comments:			

SOCIAL

7. Population

Deceased:	Male: Female: Total: Comment:	3 0 3 DATE OF EVENT: 11/11/2011 @ 21:24HRS LOCATION: Date of Event: 12/01/2011 @ 2220hrs Location: Unidentified Male (Believed to be (Identification being managed by Toowoomba MIR) Date of Event: 12/01/2011 @ 2301hrs
×.		Date of Event: 12/01/2011 @ 2301hrs Location:

	Nil further reported deaths (0400hrs 15/01/11).				
Injured:	Male: Female: Total: Comment:	Nil known			
Missing:	Male: Female: Unknown: Total: Comment:	0 0 0 0 0 outstanding jobs. 37 jobs have been referred to the Ipswich District since the commencement of the Ipswich DDC. <u>All</u> investigations have been carried out by staff from Ipswich CIB. Nil further reported missing persons (0400hrs 15/01/11)			

8. Evacuations

Evacuation Centres	11
Numbers Registered at Centres:	No figures currently available. Red Cross unable to provide exact details.
Numbers Staying in Centres:	Ipswich City Council: 360 (5 locations, 7 now closed) Somerset Council: 257 (5 locations, 7 now closed) Total: 617
Origin:	As at 0400hrs 15/01/11
Comment:	Resource Distribution Centre operating at the Ipswich Show Grounds to re-supply other centres. Flood victims at Ipswich Show grounds received first financial payment of \$175 per person. Evacuation Centres visited by Deputy Premier Paul Lucas at Ipswich. LDMG Somerset Region attended to by Federal member Shayne Newman and State member Shane WENDT.

9. Community Recovery Centres

Locations:	Ipswich Show grounds in coordination with evacuation centre				
Opening hours:	0800 - 1800				
Numbers Utilising	Consistent flow from evacuation centres				
Centre:					
Issues	Nil				

10. Health

Public Health:	Ipswich Hospital currently working with skeleton crew

Mental Health:	Nil to report	5

INFRASTRUCTURE

11. Transport (If roads, airstrips etc closed, include estimated time of opening)

Aviation:	Nil changes since previous reports
Rail:	Ipswich Rail Line closed, buses running instead.
Road:	 Please refer current list of road closures. The relevant signage has been put in place to advise the travelling public. Ipswich Motorway – Ipswich District now open. Warrego Highway opened at 0351 15/1/2011 between Dinmore and Toowoomba. Brisbane Valley Highway Closed at Fernvale Bridge due to Wivenhoe releases. All local suburban roads open with restricted access to some due to clean up. Mt. Crosby Road Closed. Bertha Street exit Goodna closed West Bound. Savages Crossing, Kolo Bridge, Colleges Crossing all closed due to Wivenhoe Release.
	 SOMERSET REGION Brisbane Valley Highway Fernvale. Diagular Highway Kilcoy and North to Blackbutt closed.
Marine:	
Other:	Major damage on all major roads.

12. Structures

Homes and Streets:	Est. 768 Urban streets impacted as well as Rosewood, Marburg, Thagoona, resulting in approx 10,000 properties affected. Ipswich CC current estimate is that there are 2400 houses impacted by flood waters.
Council:	Ipswich City Council offices unaffected.
•	Somerset Council has relocated to Esk.
Government Offices:	To be assessed when flood waters recede.
Schools:	School holidays at present.
Hospitals:	All hospitals in DDC unaffected.
Dams:	Wivenhoe and Somerset dams – no reported damage to these dams.

Communications	
(If communications ou	t, include estimated time of reconnection)
Telephone Network:	No fresh reports on telephone problems since those previously reported.
Mobile Telephone Network:	Mobile phone coverage has seen improvement throughout the Somerset Region,
Radio (2-way):	QPS radio working o.k.
Broadcast Radio / TV:	Nil issues.
Power	
(If power out, include of	estimated time of reconnection)
Mains power:	 Brisbane Valley 2272 homes affected, unknown time of restoration Ipswich and Surrounds, 8293 affected, unknown time of total restoration. (Decrease from approx 18000 in past 24hrs) Energex currently assessing the safety of switching power back on to affected
Auxiliary power:	areas.
Public Transport	
	Ipswich rail line closed. Unknown time frame for recommencement. No travel between Ipswich to Sherwood.
Water	
5	Nil problems with water supply at Ipswich. Nil other issues at Somerset Region.
Sewerage	·
	Nil problems with sewerage at Ipswich or Somerset.

ECONOMIC 14. INDUSTRY

Sector:	Numerous businesses closed due to the flood waters, but accurate figures unavailable at this stage. DEEDI involved in flood response through DDC.
Sector:	
Finance:	

ENVIRONMENT

15. Environmental Impact

Opportunistic Crime: 15 jobs reported since commencement

1 @ Redbank, 3 @ One Mile, 3 @ Leichhardt, 1 @ Riverview, 2 @ North Booval, 1 @ Barelian Point, 1 @ Ipswich, 1 @ Redbank Plains, 1 @ Wulkuraka 1@ Goodna

LOCAL ARRANGEMENTS

	Houses still inundated	Yards still inundated	Houses evacuated	People evacuated	Houses affected	Businesses affected	Towns cut off (isolated)
	Nil at 0400 hrs (Council Modeling)	Less than 100 at 0400 hrs (Council Estimate)	760 estimated from Council, unable to confirm	890 (as of 1100hrs 14/01/11 ICC)	2400 at peak (Council modeling)	150 plus	Dundas and Wivenhoe Pocket.
towns as req.							

TOWN (for Premiers Report)

PLEASE NOTE: NO NEW INFORMATION FOR ABOVE FIGURES SUPPLIED FROM COUNCIL

* these figures are daily total (not cumulative).

16. Updates to District/Local Contacts

Changes to Contacts: Ipswich Council has appointed a Local Recovery Coordinator

Author:	Date:	Time:	Sign off:	Date:	Time: 0600
Insp D Preston	15/1/11	0600	Supt G Pitman	15/1/11	
Signature			Signature		



Situation Report

To:	State Disaster Co-ordination Centre	From:	Ipswich DDC	
CC:			Ϊ.	

Date	Time	Sitrep No.
15/01/11	1600hrs	12
ί.	SITUATION OVERVIE	:\\/
	SHOATION OVERVIE	
. Weather	*	
(Local observations)		
Bremer River currently at 8.35 me	eters and falling @ 3:26pm (Flood o	lass minor)
Forecast for Saturday		
Mostly fine, just a light shower or two, chiefly during the morning. Light to moderate SE winds, tending E'ly in		
the afternoon. Max 30		
Forecast for Sunday – Friday		
Sunday Fine Max 30.		
Monday Afternoon shower, possible storm	n Max 31	
Tuesday Afternoon showers, possible sto		
Wednesday A few showers, possible store	m Max 30	
Thursday A few showers, possible storm	Max 28	
Friday Mostly fine, possible shower Max 2	8	
Damage assessment Over	view	
(include brief Summary of effects)		
swich City Council:		

• On-going with rapid assessment to be completed. Various Major roads in need of minor repairs. Somerset Council.

• Kilcoy - Two bridges (Cedarvale and Beaconsfield) are damaged and impassable.

3. Media Issues

(

(Include brief details of any media related issues)

•	Ipswich Motorway – Ipswich to Goodna opened.
÷	Recovery / Clean up has attracted numerous reporters to the area.
-	Delice naturals increased to address any issues

Police patrols increased to address any issues.

REGIONAL REPORTS

4. Summary Of Past 24 Hours By DDMG / LDMG / Region

(Include brief details of operations; visits, etc)

QPS patrols and operational staffing levels have been upgraded as a preventative measure to address the possibility of increased levels of opportunistic crime as a result of unoccupied premises.

Operations will include 24hr static and mobile patrols of flood affected areas.

Ipswich LDMG

Contact person changed to Ross DRABBLE.

LDMG negotiating use of Military members for Clean Up. Large number of volunteers.

Somerset LDMG

- Kilcoy food store was resupplied by road from Woodford. The Hospital and local pharmacy have been
 re-stocked with medical supplies.
- Wivenhoe Pocket and Dundas have both been supplied with food. Isolated areas also being supplied when identified and as required.
- Meeting scheduled for 15/1/2011 at 2:30pm

5. Projected Operations For Next 24/48 Hours

" 'ior problems next 24/48 hours. Anticipated resource requirements, including food re-supply)

reased QPS operational staffing levels utilized to patrol flood affected areas within the Ipswich police istrict.

somerset LDMG continue to assess extent of damage.

QFRS expect 80% of city will be inspected by COB today. EMQ advises that the expect the SES damage/assistance surveys to be completed by 4pm tomorrow 16/1/2011.

FACTS AND STATISTICS

6. Response

SES Tasks:	Received:	Completed:	
SES Numbers			
Local:			-
Deployed:		- 199	
ff Deployed		and the second	
EMQ:			
QFRS:			
QAS:			
Resources Available:		a and the second s	
Problems Encountered:	,		
General Comments:			

SOCIAL

7. Population

Deceased:	Male:	3	
	Female:	0	
Total:	Total:	3	
•	Comment:	DATE OF EVENT: 11/11/2011 @ 21:24HRS LOCATION: 1	
		Date of Event: 12/01/2011 @ 2220hrs	

		Location:
		Date of Event: 12/01/2011 @ 2301hrs Location: 1599 Brightview Rd Tarampa Nil further reported deaths (0400hrs 15/01/11).
Injured:	Male: Female: Total: Comment:	Nil known (Department of Health collating)
Missing:	Male: Female: Unknown: Total: Comment:	0 0 0 0 0 outstanding jobs. 36 jobs have been referred to the Ipswich District since the commencement of the Ipswich DDC. <u>All</u> investigations have been carried out by staff from Ipswich CIB. No further missing persons jobs (since 6.00am 15/01/11)

J. Evacuations

Evacuation Centres Activated:	5
Numbers Registered at Centres:	321 (at 4 centres) at 2:30pm
Numbers Staying in	Ipswich ~261 (4 locations)
	Somerset: ~60 (1 location)
Centres:	Total: 321
Origin:	As at 14:30 15/01/11
Jmment:	Resource Distribution Centre operating at the Ipswich Show Grounds to re-supply other centres.
	The centres will operate from 9am to 5pm each day from the show-grounds on Warwick Street and at Bundamba TAFE
	Numbers: 890 evacuated and numbers are reducing as power is returned to unaffected areas.

9. Community Recovery Centres

Locations:	Ipswich Show grounds in coordination with evacuation centre. Further Centre will open at noon today at the Bundamba TAFE in Byrne Street.
Opening hours:	0900 - 1700
Numbers Utilising Centre:	Consistent flow from evacuation centres
Issues	Nil. Fernvale Future Centre has been converted from Evac to recovery centre.

Version - 1:01a 11/01/2011 10. Health

Public Health:	Ipswich Hospital operational.	
Mental Health:	Nil to report	ų

INFRASTRUCTURE

11. Transport (*If roads, airstrips etc closed, include estimated time of opening*)

Aviation:	Nil changes since previous reports		
Rail:	Ipswich Rail Line services are currently terminating at Sherwood. Buses runnin		
Road:	Ipswich Motorway – Ipswich District now open.		
	 IPSWICH REGION – Closed Roads: Brisbane Street @ Marsden Parade Brisbane Street – One Mile Bridge King Edward Parade Queensborough Parade, Karalee Albatross Street, Karalee Riverside Avenue, Barellan Point Marsden Parade, Ipswich Brisbane Terrace is currently closed from Monash Street to Lower James Street. (However the rates of the flow will see the entire length of Brisbane Terrace closed very soon) Lower James Street, Goodna Lower William Street, Goodna Woogaroo Street, Goodna Kholo Road, (Brisbane River) Junction Road, Karalee from Lyndon Way to Bendemeer Bremer Parade, Woodend Roseberry Parade, Woodend Roderick Street (Btwn Roderick East & Ginn Streets – Traffic Management instigated by QPS) 		
	 SOMERSET REGION – Closed Roads: JIMNA - Kilcoy-Murgon Road is closed at Jimna due to a landslip. MOORE - The D'Aguilar Highway is closed at the Blackbutt Range due to a landslide. REDBANK CREEK - Esk Hampton Road is closed due to a roadslip at the top of the range. REDBANK CREEK - Esk-Hampton Road is closed at Redbank Creek crossing number 3 due to extensive bridge and pavement damage. SPLIT YARD CREEK - Wivenhoe-Somerset Road is closed to all traffic at split Yard Creek Warrego Highway - Open with restrictions, please follow detour/directional 		

Version – 1.01a 11/01/2011	 signage Brisbane Valley Highway - Open between the Warrego Highway and Fernvale and again Esk and D'Aguilar Hwy D'Aguilar Hwy - open to one lane for vehicles up to 4.5 tonne at Mary Smokes Creek, Royston. Drive with Caution and expect delays. Lowood-Minden Rd Gatton-Esk Rd Fernvale Rd Glamorgan Vale Rd
Marine:	Marburg Rd. Moggill Ferry out
Other:	Wivenhoe Dam releases will be maintained at 3,500m3/sec and as such levels in the Brisbane River will consistent until next week. Ipswich City Council will be operating two separate assembly points for volunteers at
1	Sports ovals at Dale Road Camira and Briggs Road Churchill. No QPS assistance required.

(2. Structures

Homes and Streets:	Estimate: 768 Urban streets impacted as well as Rosewood, Marburg, Thagoona, resulting in approx 10,000 properties affected.
nomes and offeets.	Ipswich CC current estimate is that there are 7041 houses impacted by flood
	waters. There are no houses in Ipswich currently inundated.
Council:	Ipswich City Council offices unaffected.
	Somerset Council has relocated to Esk.
Government Offices:	To be assessed when flood waters recede.
Schools:	School holidays at present.
Hospitals:	All hospitals in DDC unaffected.
ms:	Wivenhoe and Somerset dams – no reported damage to these dams.

.3. Services

1

Communications	8
(If communications out	t, include estimated time of reconnection)
Telephone Network:	No fresh reports on telephone problems since those previously reported.
Mobile Telephone Network:	Mobile phone coverage has seen improvement throughout the Somerset Region Vodafone & Optus no issues. Telstra reports services impacted in the Brisbane Valley & Lockyer Valley regions, which includes patchy/intermittent coverage in/around Fernvale and Sandy Creek.
Radio (2-way):	QPS radio working okay
Broadcast Radio / TV:	Nil issues.
Power	
(If power out, include e	stimated time of reconnection)
Mains power:	At 4:14pm on 15/1/2011
	Brisbane Valley 1827 homes affected. 1308 restored
	 Ipswich and Surrounds, 5116 affected. 3795 restored
	Energex currently assessing the safety of switching power back on to affected

	areas.	
Auxiliary power:	Main street of Fernvale being powered by generators (including Futures Centre)	
Public Transport		
	Ipswich rail line closed. Unknown time frame for recommencement. No travel between Ipswich to Sherwood.	
Water		
	 Advice from Chief Medical Officer, Queensland to boil water if suspected to be contaminated. Nil problems with water supply at Ipswich. Somerset Esk, Toogoolawah – Yes. Okay. Fernvale – No (temporary supply now depleted). Bottled water supplied to Futures Centre Lowood & Kilcoy – Yes (limited supply) Tarampa, Minden – No. Bottle water supplied to Minden State School Coominya – Tank water supplies A Boil Alert at 11:15 14/01/11 was issued by Council as a precaution for Minden, Fernvale, Lowood, Brightview, Coolana, Helenvale Estate, Tarampa and Vernor 	
Sewerage		
•	Nil problems with sewerage at Ipswich or Somerset. The 2 submersible pumps used at Lowood Water Treatment Plant were destroyed on 11/01/11, with the backup above-ground pump currently under water and not operational	

ECONOMIC

í

14. INDUSTRY

Sector:	Numerous businesses closed due to the flood waters, but accurate figures unavailable at this stage. DEEDI involved in flood response through DDC.
ector:	
inance:	

ENVIRONMENT

15. Environmental Impact

Opportunistic Crime: 17 jobs reported since commencement - 11/1/2011 at 3:00pm

One Mile x4; Redbank x1; Goodna x2; Leichhardt x4; Riverview x1; North Booval x1; Barellan Point x1; Ipswich x1; North Ipswich x1; Wilkuraka x1.

LOCAL ARRANGEMENTS

TOWN (for Premiers Report)

	Houses still inundated	Yards still inundated	Houses evacuated	People evacuated	Houses affected	Businesses affected	Towns cut off (isolated)
	Nil at 0400 hrs (Council Modeling)	Less than 100 at 0400 hrs (Council Estimate)	760 estimated from Council, unable to confirm	890 (as of 1100hrs 14/01/11 ICC)	2400 at peak (Council modeling)	150 plus	Dundas and Wivenhoe Pocket.
Please add towns as req.		× .	-				
						Ipswich CBD 116 Goodna CBD 155	

NR: Not included in these figures - 262 premises (business and residential) in Brisbane Tce odna and 68 premises (business and residential) in Woogaroo St Goodna.

these figures are daily total (not cumulative).

16. Updates to District/Local Contacts

Changes to Contacts: Ipswich Council has appointed a Local Recovery Coordinator

Author:	Date:	Time:	Sign off:	Date:	Time:
A/Insp S Williams	15/1/11	1600	Supt G Pitman	15/1/11	1620
Signature			Signature		





ASSETS & OPERATIONS, METROPOLITAN REGION SITUATION REPORT #14 – Ipswich

As at 4.00pm Saturday 15 January 2011

To: DG, COO, GM(A&O), GM(Emergency Management), GM(Transport Services), GM(Major Infrastructure Projects), GM(Roadtek), ED(Corporate Communications & Media), Metropolitan Regional Leadership Team

SECTION ONE: OVERVIEW		
Incident type:	Flood	
Incident location:	lpswich	
Incident date:	Saturday 15 January 2011	
Incident time:	Saturday 15 January 2011	
Previous report:	12pm Saturday 15 January 2011	

What has changed since previous report?

Warrego Highway

Warrego Highway is open between Dinmore and Toowoomba with reduced speed limits.

The Marburg - Minden Range is limited to one lane in each direction with reduced speed limits. This section of road is open 24 hours a day and will be constantly monitored.

In the instance of changing weather conditions diversion routes are being confirmed around Minden - Marburg range at the Warrego Highway in case of further landslips. If the landslips are minor, stop-go control and escort will be put in place on lanes available on the highway. Should Warrego Highway be totally closed from major landslips, diversions are being confirmed. (*no change since last report*).

Ipswich Motorway

The Ipswich Motorway from Warrego Highway at Dinmore to Granard Road is open with some lane closures and reduced speed limits.

All State controlled roads in Ipswich are open apart from Colleges Crossing which remains closed due to high water levels (no change since last report).

On and off ramps for the Ipswich Motorway:

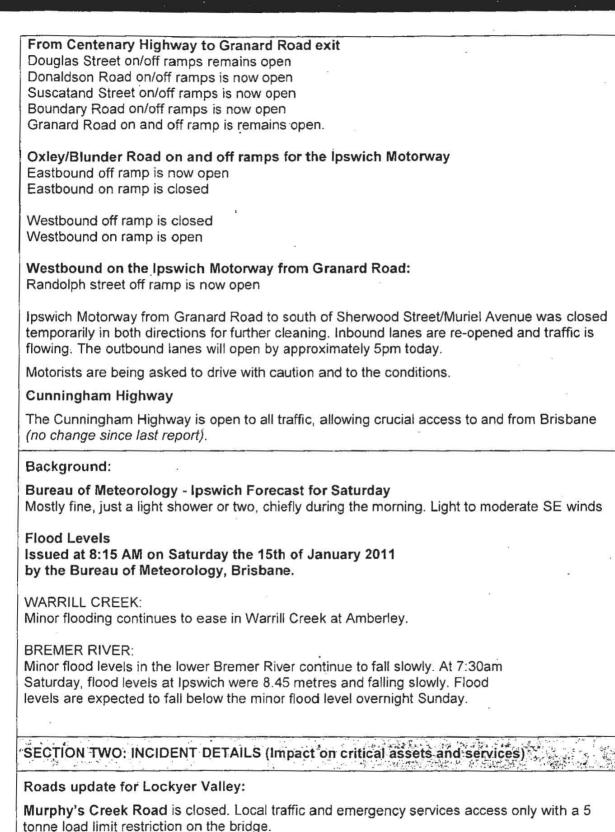
From Dinmore to Centenary Highway:

Mine Street on and off ramp is open Tessman Street off ramp is open Church Street on ramp is open William Street on ramp is open (No change since the last report)



Connecting Queensland www.tmr.qld.gov.au

Transport and Main Roads



Gatton – Helidon Road is closed between Old Toowoomba Road and Flagstone Creek Road.

Connecting Queensland www.tmr.qld.gov.au Mount Sylvia Road is closed.

Gatton - Clifton Road is closed. Local traffic and emergency services access only.

Rosewood - Laidley Road is open

Laidley - Plainlands Road is open

Gatton - Laidley Road is open

Forest Hill – Fernvale Road is closed. Local traffic and emergency services access only. **Mulgowie Road (south of Laidley) –** local traffic and emergency services access only for 29km south of Laidley. Last creek crossing, north of Townson is 4WD access only.

Gatton – Esk Road is fully open operating with normal load limits, prior to the closure, in place. The bridge on Gatton Esk Road at Gatton remains open, with normal load limits in place.

Impact on stakeholders and community:

- Weight load limit restrictions for heavy vehicles are now at normal operating limits prior to the road closure.
- Improved connectivity of the network around the Region.

Traffic Signals/Cameras/Lighting faults:

N/A

What is being done?

- Continuous inspections and assessments of the road infrastructure are being undertaken across the region in priority of safety.
- Relevant signage has been put in place to advise the travelling public.
- Workers are busy assessing and reopening roads (and/or closing additional roads) as quickly as possible.
- The Metropolitan Region, Toowoomba Region, Darling Downs Region and Emergency Services are all working closely together to resource the incidents and assess them as soon as possible.

Estimated time to return to normal operations: Unknown at present. Roads will be reopened as soon as all safety assessment requirements are met.

SECTION THREE: MEDIA

Media issues:

- Media statement for the Metropolitan Region has been issued.

Media advice:

 BMTMC is maintaining direct traffic information to the Australian Traffic Network for broadcast on all Brisbane radio stations.

SECTION FOUR: REPORTING

Reporting cycle:

Situation reports will be issued at approximately 10.00am and 3.00pm daily until further notice.

Next report proposed:

11am Sunday 16 January 2011



ASSETS & OPERATIONS, METROPOLITAN REGION SITUATION REPORT #15 – Brisbane area

As at 4pm Saturday 15 January 2011

To: DG, COO, GM(A&O), GM(Emergency Management), GM(Transport Services), GM(Major Infrastructure Projects), GM(Roadtek), ED(Corporate Communications & Media), Metropolitan Regional Leadership Team

SECTION ONE: OVERVIEW		
Incident type:	Flood	
Incident location:	Brisbane	
Incident date:	Saturday 15 January 2011	
Incident time:	Saturday 15 January 2011	
Previous report:	12pm Saturday 15 January 2011	

What has changed since previous report?

Improved connectivity of the road network with many roads progressively opened to traffic.

Brisbane area:

Centenary Highway: All lanes open in both directions. All on and off ramps open.

Ipswich Motorway: Ipswich Motorway from Granard Road to south of Sherwood Street/Muriel Avenue was closed temporarily in both directions for further cleaning. Inbound lanes are reopened and traffic is flowing. The outbound lanes will open by approximately 5pm today.

On and off ramps for the lpswich Motorway:

From Centenary Highway intersection to Granard Road exit

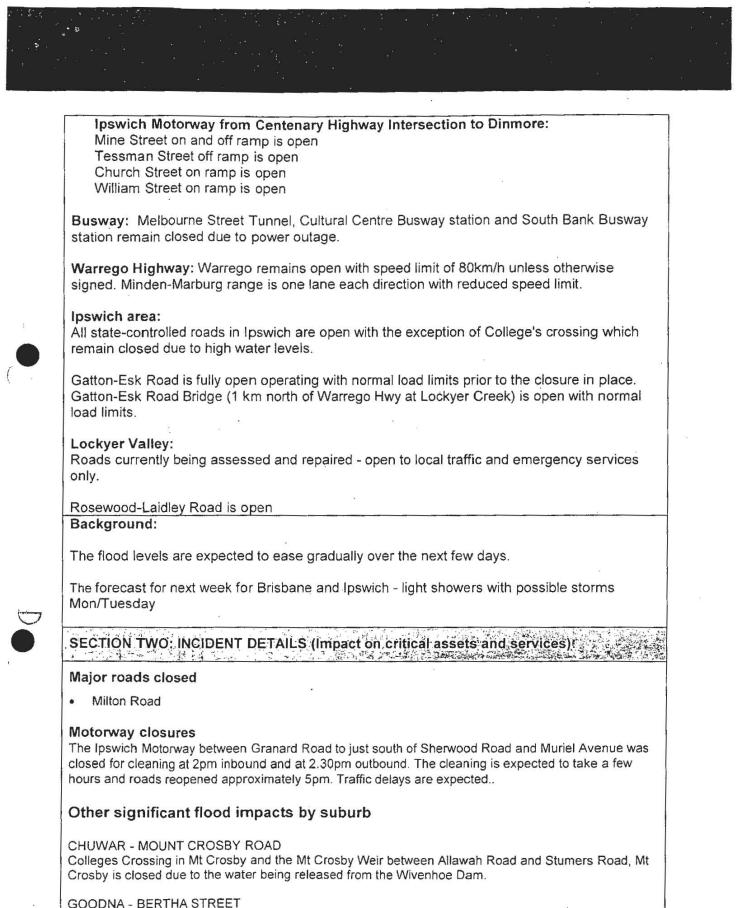
Douglas Street on/off ramps remains open Donaldson Road on/off ramps is now open Suscatand Street on/off ramps is now open Boundary Road on/off ramps is now open Granard Road on and off ramp is remains open.

Oxley/Blunder Road on and off ramps for the Ipswich Motorway Eastbound off ramp is now open Eastbound on ramp is closed

Westbound off ramp is closed Westbound on ramp is open

Westbound on the Ipswich Motorway from Granard Road: Randolph street off ramp is now open

1.20



The Bertha Street exit from the Ipswich Mwy is closed westbound due to flooding. Brisbane Road is

blocked at the Bertha Street exit. Motorists are advised to use another exit.

GRANTHAM - GATTON HELIDON ROAD

The Gatton Helidon Road is closed due to flooding. Motorists are advised to use an alternative route.

LOCKYER - Mt Sylvia Road is closed from the second last floodway due to road damage. Motorists are advised to seek an alternative route.

MOGGILL - MOGGILL FERRY - The Moggill Ferry is out of service.

Impact on stakeholders and community:

- Improved connectivity of the road network with many roads progressively opened to traffic.
- Some road restrictions have caused congestions and delays
- Re-opened roads can still have debris and pot holes so drivers need to take particular care and drive to conditions

Traffic Signals/Cameras/Lighting faults:

N/A

What is being done?

- The Metropolitan Region, Toowoomba Region, Darling Downs Region and Emergency Services are all working closely together to resource the incidents and assess them as soon as possible.
- We are also getting assistance from local government including Redland City Council and Brisbane City Council.

Estimated time to return to normal operations: Unknown at present. Roads will be reopened as soon as all safety assessment requirements are met.

Media issues:

 Asking the public only to travel if necessary and to obey changed conditions and speed limits on re-opened roads, and to drive to the conditions and watch for pot holes and debris on the road.

SECTION THREE: MEDIA

Huge aftermath of flood.

Media advice:

 BMTMC is maintaining direct traffic information to the Australian Traffic Network for broadcast on all Brisbane radio stations.

SECTION FOUR: REPORTING

Next report proposed:

11am Sunday 16 January 2011

1



Situation Report

To:	State Disaster Co-ordination Centre	From:	Ipswich DDC
CC:	, .		

Date	Time	Sitrep No.	
15/01/11	1800hrs	13	

SITUATION OVERVIEW

-Weather

(Local observations)

Bremer River at Ipswich currently at 8.30 meters and steady (16.58 below bridge) MINOR **Brisbane River** at Mt Crosby currently at 16.61 meters and rising (4.26meters above brige) MODERATE All other rivers/creeks are listed as MINOR or BELOW MINOR.

Forecast for Saturday

Mostly fine, just a light shower or two, chiefly during the morning. Light to moderate SE winds, tending E'ly in the afternoon. Max 30 Forecast for Sunday – Friday Sunday Fine Max 30. Monday Afternoon shower, possible storm Max 31 Tuesday Afternoon showers, possible storm Max 32 Wednesday A few showers, possible storm Max 30 Thursday A few showers, possible storm Max 28 Friday Mostly fine, possible shower Max 28

2. Damage assessment Overview

lude brief Summary of effects)

Ipswich City Council:

• On-going with rapid assessment to be completed. Various Major roads in need of minor repairs. Somerset Council.

Kilcoy – Two bridges (Cedarvale and Beaconsfield) are damaged and impassable.

3. Media Issues

(Include brief details of any media related issues)

- Ipswich Motorway Ipswich to Goodna opened.
- Recovery / Clean up has attracted numerous reporters to the area.

Police patrols increased to address any issues.

REGIONAL REPORTS

4. Summary Of Past 24 Hours By DDMG / LDMG / Region

Version – 1.01a 11/01/2011 (Include brief details of operations; visits, etc)

QPS patrols and operational staffing levels have been upgraded as a preventative measure to address the possibility of increased levels of opportunistic crime as a result of unoccupied premises.

Operations will include 24hr static and mobile patrols of flood affected areas.

Ipswich LDMG

- Contact person changed to Ross DRABBLE.
- LDMG negotiating use of Military members for Clean Up. Large number of volunteers.

Somerset LDMG

- Two generators working at Fernvale and some mains power providing supply to about 90 % of Fernvale.
- · Kilcoy, Esk, Lowood water treatment plants are online. Minden needs more work.
- Sewerage Treatment Plant at Lowood currently not operating.

5. Projected Operations For Next 24/48 Hours

vior problems next 24/48 hours. Anticipated resource requirements, including food re-supply)

Increased QPS operational staffing levels utilized to patrol flood affected areas within the Ipswich police District.

Somerset LDMG continue to assess extent of damage.

QFRS expect 80% of city will be inspected by COB today. EMQ advises that they expect the SES damage/assistance surveys to be completed by 4pm tomorrow 16/1/2011.

FACTS AND STATISTICS

6. Response

SES Tasks:	Received:	Completed:	
SES Numbers			
Local:			
Deployed:	,		
f Deployed	- Alt		
EMQ:			
QFRS:			
QAS:			
Resources Available:			
Problems Encountered:			
General Comments:			

SOCIAL

7. Population

Deceased:	Male:	3	
	Female:	0	
	Total:	3	
	Comment:		
	12	DATE OF EVENT: 11/11/2011 @ 21:24HRS	

Version - 1.01a 11/01/2011

Version - 1.01a 11/01/2011		LOCATION: Date of Event: 12/01/2011 @ 2220hrs Location: Date of Event: 12/01/2011 @ 2301hrs
Injured:	Male: Female: Total: Comment:	Location: Nil further reported deaths (0400hrs 15/01/11). Nil known (Department of Health collating)
Missing:	Male: Female: Unknown: Total: Comment:	0 0 0 0 0 outstanding jobs. 36 jobs have been referred to the Ipswich District since the commencement of the Ipswich DDC. <u>All</u> investigations have been carried out by staff from Ipswich CIB. No further missing persons jobs (since 6.00am 15/01/11)

8. Evacuations

Evacuation Centres Activated:	5
Numbers Registered at Centres:	321 (at 5 centres) at 1430hrs
Numbers Staying in	Ipswich ~261 (4 locations)
	Somerset: ~60 (1 location)
Centres:	Total: 321
Q-iqin:	As at 14:30 15/01/11
Comment:	Resource Distribution Centre operating at the Ipswich Show Grounds to re-supply other centres.
	The centres will operate from 9am to 5pm each day from the show-grounds on Warwick Street and at Bundamba TAFE.
	Numbers: 321 currently evacuated and numbers are reducing as power is returned to unaffected areas.

9. Community Recovery Centres

Locations:	Ipswich Show grounds in coordination with evacuation centre. Further Centre will open at noon today at the Bundamba TAFE in Byrne Street.
Opening hours:	0900 - 1700
Numbers Utilising Centre:	Consistent flow from evacuation centres

Version - 1.01a 11/01/2011	
lissues	Nil. Fernvale Future Centre has been converted from Evac to recovery centre.
9	

10. Health

Public Health:	Ipswich Hospital operational.	
Mental Health:	Nil to report	

INFRASTRUCTURE



Transport roads, airstrips etc closed, include estimated time of opening)

Aviation:	Nil changes since previous reports
Rail:	Ipswich Rail Line services are currently terminating at Sherwood. Buses running.
Road:	Ipswich Motorway – Ipswich District now open. IPSWICH REGION – Closed Roads: Brisbane Street @ Marsden Parade Brisbane Street - One Mile Bridge King Edward Parade Queensborough Parade, Karalee Albatross Street, Karalee Riverside Avenue, Barellan Point Marsden Parade, Ipswich Brisbane Terrace is currently closed from Monash Street to Lower James Street. (However the rates of the flow will see the entire length of Brisbane Terrace closed very soon) Lower James Street, Goodna Lower William Street, Goodna Woogaroo Street, Goodna Kholo Road, (Brisbane River) Junction Road, Karalee from Lyndon Way to Bendemeer Bremer Parade, Woodend Roseberry Parade, Woodend Roderick Street (Btwn Roderick East & Ginn Streets – Traffic Management instigated by QPS)
	 SOMERSET REGION – Closed Roads: JIMNA - Kilcoy-Murgon Road is closed at Jimna due to a landslip. MOORE - The D'Aguilar Highway is closed at the Blackbutt Range due to a landslide. REDBANK CREEK - Esk Hampton Road is closed due to a roadslip at the top of the range. REDBANK CREEK - Esk-Hampton Road is closed at Redbank Creek crossing number 3 due to extensive bridge and pavement damage.

Version - 1.01a 11/01/2011	
	 SPLIT YARD CREEK - Wivenhoe-Somerset Road is closed to all traffic at Split Yard Creek Roads Open: Warrego Highway - Open with restrictions, please follow detour/directional signage Brisbane Valley Highway - Open between the Warrego Highway and Fernvale and again Esk and D'Aguilar Hwy D'Aguilar Hwy - open to one lane for vehicles up to 4.5 tonne at Mary Smokes Creek, Royston. Drive with Caution and expect delays. Lowood-Minden Rd Gatton-Esk Rd Fernvale Rd Glamorgan Vale Rd Marburg Rd
Marine:	Moggill Ferry out
Other:	Wivenhoe Dam releases will be maintained at 3,500m3/sec and as such levels in the Brisbane River will consistent until next week.
•	Ipswich City Council will be operating two separate assembly points for volunteers at Sports ovals at Dale Road Camira and Briggs Road Churchill. No QPS assistance required.

12. Structures

Homes and Streets:	Estimate: 768 Urban streets impacted as well as Rosewood, Marburg, Thagoona, resulting in approx 10,000 properties affected.
	Ipswich CC current estimate is that there are 7041 houses impacted by flood waters. There are no houses in Ipswich currently inundated.
Council:	Ipswich City Council offices unaffected. Somerset Council has relocated to Esk.
Government Offices:	To be assessed when flood waters recede.
Schools:	School holidays at present.
Hospitals:	All hospitals in DDC unaffected.
Dams:	Wivenhoe and Somerset dams – no reported damage to these dams.

13. Services

÷

(If communications out Telephone Network:	t, include estimated time of reconnection) No fresh reports on telephone problems since those previously reported.
Mobile Telephone Network:	Mobile phone coverage has seen improvement throughout the Somerset Region Vodafone & Optus no issues. Telstra reports services impacted in the Brisbane Valley & Lockyer Valley regions, which includes patchy/intermittent coverage in/around Fernvale and Sandy Creek.
Radio (2-way):	QPS radio working okay
Broadcast Radio / TV:	Nil issues.
Power	
(If power out, include e	stimated time of reconnection)

Version - 1.01a 11/01/2011	
Mains power:	At 4:14pm on 15/1/2011
	 Brisbane Valley 1827 homes affected. 1308 restored
	 Ipswich and Surrounds, 5116 affected. 3795 restored
	Energex currently assessing the safety of switching power back on to affected
	areas.
Auxiliary power:	 Main street of Fernvale being powered by generators (including Futures Centre)
Public Transport	· · · ·
	Ipswich rail line closed. Unknown time frame for recommencement. No travel between Ipswich to Sherwood.
Water	
	 Advice from Chief Medical Officer, Queensland to boil water if suspected to be contaminated. Nil problems with water supply at Ipswich. Somerset Esk, Toogoolawah – Yes. Okay. Fernvale – No (temporary supply now depleted). Bottled water supplied to Futures Centre Lowood & Kilcoy – Yes (limited supply) Tarampa, Minden – No. Bottle water supplied to Minden State School Coominya – Tank water supplies A Boil Alert at 11:15 14/01/11 was issued by Council as a precaution for Minden, Fernvale, Lowood, Brightview, Coolana, Helenvale Estate, Tarampa and Vernor
Sewerage	
	Nil problems with sewerage at Ipswich or Somerset.
	The 2 submersible pumps used at Lowood Water Treatment Plant were
1	destroyed on 11/01/11, with the backup above-ground pump currently under water and not operational

ECONOMIC

14. INDUSTRY

Jor:	Numerous businesses closed due to the flood waters, but accurate figures unavailable at this stage. DEEDI involved in flood response through DDC.
Sector:	
Finance:	

ENVIRONMENT

15. Environmental Impact

Opportunistic Crime: 17 jobs reported since commencement - 11/1/2011 at 3:00pm

One Mile x 4; Redbank x1; Goodna x2; Leichhardt x4; Riverview x1; North Booval x1; Barellan Point x1; Ipswich x1; North Ipswich x1; Wulkuraka x1.

LOCAL ARRANGEMENTS

TOWN (for Premiers Report)

	Houses still inundated	Yards still inundated	Houses evacuated	People evacuated	Houses affected	Businesses affected	Towns cut off (isolated)
	Nil at 0400 hrs (Council Modeling)	Less than 100 at 0400 hrs (Council Estimate)	760 estimated from Council, unable to confirm	890 (as of 1100hrs 14/01/11 ICC)	2400 at peak (Council modeling)	150 plus	Dundas and Wivenhoe Pocket.
Please add towns as req.							
	125	2				lpswich CBD 116 Goodna CBD 155	

NB: Not included in these figures - 262 premises (business and residential) in Brisbane Tce Goodna and 68 premises (business and residential) in Woogaroo St Goodna.

* these figures are daily total (not cumulative).

16. Updates to District/Local Contacts

Changes to Contacts: Ipswich Council has appointed a Local Recovery Coordinator

Author:	Date:	Time:	Sign off:	Date:	Time: 1620
Inspector PRESTON	15/1/11	1800	Supt G Pitman	15/1/11	
Signature			Signature		



Situation Report

4	To:	State Disaster Co-ordination Centre	From:	Ipswich DDC	
	cc:				

Date	Time	Sitrep No.	
16/01/11	0600hrs	14	

SITUATION OVERVIEW

-Weather

(Local observations)

Bremer River at Ipswich currently at 8.1 meters and falling (16.78 below bridge) MINOR **Brisbane River** at Mt Crosby currently at 16.59 meters and steady(4.28 meters above bridge) MODERATE All other rivers/creeks are listed as MINOR or BELOW MINOR.

Forecast for Sunday

Mostly fine, just the chance of a light shower or two. Light to moderate E to SE winds. Max 30

Monday Afternoon shower, possible storm Max 31 Tuesday Afternoon showers, possible storm Max 32

Wednesday A few showers, possible storm Max 30

Thursday A few showers, possible storm Max 28

Friday Mostly fine, possible shower Max 28

2. Damage assessment Overview

(Include brief Summary of effects)

wich City Council:

As a result of the rapid damage assessment, Ipswich is able to announce the following statistics regarding the damage to businesses in the respective CBD's:

- Ipswich CBD 116
- Goodna CBD 155
- Additional damage assessment in Goodna has produced the following statistics:
- 262 premises (business and residential) in Brisbane Tce Goodna and 68 premises (business and residential) in Woogaroo St Goodna.

Somerset Council

Approx 70 houses flood inundated for the Fernvale area.

3. Media Issues

(Include brief details of any media related issues)

 Ipswich – buses have been organized to run from Redbank Plaza to Brisbane Terrace Goodna for the volunteers assisting in the Goodna area clean-up. This will help to alleviate large

numbers of volunteer's private vehicles being parked in the disaster site at Brisbane Terrace Goodna. Buses will leave on the hour from the Plaza.

 The evacuation centre at Fernvale (Fernvale Futures Centre) has now become the Recovery Centre Fernvale. Approximately 800 persons are visiting daily for food and returning to their homes afterwards. Nil staying at the centre.

REGIONAL REPORTS

4. Summary Of Past 24 Hours By DDMG / LDMG / Region

(Include brief details of operations; visits, etc)

QPS patrols and operational staffing levels have been upgraded as a preventative measure to address the possibility of increased levels of opportunistic crime as a result of unoccupied premises.

Police attended a disturbance at Lowood evacuation centre at 2200 hrs on 15/1/11. Patrols made an unable to locate persons causing disturbance.

Ipswich LDMG

- Contact person changed to
- LDMG negotiating use of Military members for Clean Up. Large number of volunteers.
- The LDCC will not be staffed from 5.00pm until 9.00am.

Somerset LDMG

- Two generators working at Fernvale and some mains power providing supply to about 90 % of Fernvale.
- Resupply of supermarket at Fernvale occurred.
- Helicopter drop of 50 x 7-day food packs to Dundas on 14/01/11
- 500 3-day food packs being delivered to Esk by 3:30pm 15/01/11 for distribution
- Private helicopter hired to provide local drops of medical supplies, food items and fuel on 15/01/11 to isolated properties in Linville, Avoca Vale, Mt Stanley and Moore.
- An Incident Management Team (IMT) has just been established at Esk to support the LDMG with staff from Gold Coast City Council

5. Projected Operations For Next 24/48 Hours

(Major problems next 24/48 hours. Anticipated resource requirements, including food re-supply)

Visit by Governor General of Australia, Ms Quentin BRYCE from 0900hrs to 1700hrs to inspect the flood sted areas of Ipswich and Grantham.

Helicopter delivery of food supplies to the isolated community at Beaconsfield via Kilcoy. Food loaded onto the helicopter and to be delivered in the daylight hours of 16/1/11.

The following three occurrences are detailed for QPS follow-up in the daylight hours of 16/1/11:

- 100 meters downstream from Colleges Crossing a utility vehicle is embedded in the creek bank. SES to provide a boat for Police to inspect the vehicle.
- Opposite Atkinson Drive Karana Downs is what appears to be a vehicle lodged in trees. SES to
 provide a boat for Police to inspect the vehicle.
- Information from the river area behind Boundary Street Moores Pocket, of a smell similar to a
 decomposing human. SES will provide a boat for QPS to investigate the area.

FACTS AND STATISTICS

6. Response

SES Tasks:	Received:	Completed:	
SES Numbers			
Local:			

Version - 1.01a 11/01/2011	
Deployed:	
Staff Deployed	
EMQ:	
QFRS:	
QAS:	
Resources Available:	
Problems Encountered:	
General Comments:	

SOCIAL

7. Population

Deceased:	Male: Female:	3
	Total:	3
.	Comment:	5
	Comment.	DATE OF EVENT: 11/11/2011 @ 21:24HRS
		LOCATION:
		Date of Event: 12/01/2011 @ 2220hrs
		Location:
		Date of Event: 12/01/2011 @ 2301hrs
		Location:
		Nil further reported deaths (0400hrs 16/01/11).
	Male:	Nil known (Department of Health collating)
Injured:	Female:	
	Total:	
	Comment:	•
	Male:	0
	Female:	0
-	Unknown:	0
	Total:	0
Missing:	Comment:	0 outstanding jobs.
		36 jobs have been referred to the Ipswich District since the
		commencement of the Ipswich DDC. All investigations have been
		carried out by staff from Ipswich CIB.
		No further missing persons jobs (since 3.00am 16/01/11)

8. Evacuations

Evacuation Centres Activated:	5
Numbers Registered at Centres:	276 (at 5 centres) at 0300hrs
Numbers Staying in Centres:	Ipswich ~ 227 (4 locations) Somerset: ~ 49 (1 location)

	Total: 276
Origin:	As at 03:00 16/01/11
Comment:	Resource Distribution Centre operating at the Ipswich Show Grounds to re-supply other centres. The centres will operate from 9am to 5pm each day from the show-grounds on Warwick Street and at Bundamba TAFE.
	Numbers: 276 currently evacuated and numbers are reducing as power is returned to unaffected areas.

9. Community Recovery Centres

Locations:	Ipswich Show grounds in coordination with evacuation centre. Further Centre will open at noon today at the Bundamba TAFE in Byrne Street.
Opening hours:	0900 - 1700
Numbers Utilising	Consistent flow from evacuation centres Fernvale – 800 meals per day.
Issues	Nil. Fernvale Future Centre has been converted from Evac to recovery centre.

10. Health

Ipswich Hospital operational.
Nil to report

INFRASTRUCTURE

11. Transport

(If roads, airstrips etc closed, include estimated time of opening)

Aviation:	Nil changes since previous reports	
Rail:	Ipswich Rail Line services are currently terminating at Sherwood. Buses running.	
Road:	Ipswich Motorway – Ipswich District now open.	
	 IPSWICH REGION – Closed Roads: King Edward Parade Marsden Parade, Ipswich Lower James Street, Goodna Lower William Street, Goodna Woogaroo Street, Goodna Kholo Road, (Brisbane River) Junction Road, Karalee from Lyndon Way to Bendemeer 	

<u>Version – 1.01a 11/01/20</u>	 Roderick Street (Btwn Roderick East & Ginn Streets – Traffic Management instigated by QPS)
	SOMERSET REGION – Closed Roads:
	COOMINYA
	 Watson Rd closed at Coominya-Connection Rd
	West Rd near Mahons Rd
	CROSSDALE
	 Tooloorum Rd – Toolurum Bridge closed
	Woodgate Rd
	FERNVALE
	 Brisbane Valley Hwy closed between Fernvale and Esk
	 Wivenhoe-Somerset Road – Titmarsh Bridge, Bryden
	GREGORS CREEK
-	Gregors Creek Rd
_	JIMNA
	 Kilcoy-Murgon Road is closed at Jimna due to a landslip.
	ESK
	 Brisbane Valley Hwy 5k south Esk (Poddy Gully & Geoff Fisher)
	 Esk-Crows Nest Rd - Taylors Bridge & Anduramba
	KILCOY
	 D'Aguilar Hwy – Blackbutt Range
	 Kilcoy-Murgan Rd – Jimna Range closed
	 McCauleys Ln – Dickinson Bridge
	Monsildale Rd
	Neurum Rd
	 Sandy Creek Rd – Hubners Bridge
	Ten Mile Road
	LOWOOD
	Brightview Rd
	 Forest Hill-Fernvale Rd – East Lowood
-	 Patrick Estate Rd – Pointings Bridge
	MINDEN/MARBURG
	 Strassburgs Rd – closed top end
	 Zabels Rd North – bridge damage – possible closure
	MINDEN
	 Zabels Road North (Bridge damage)
	MOORE
	 The D'Aguilar Highway is closed at the Blackbutt Range due to a
	landslide.
	MURRUMBA
	 Esk-Kilcoy Rd – at Murrumba
	REDBANK CREEK
	 Esk Hampton Road is closed due to a roadslip at the top of the range.
	 Esk-Hampton Road is closed at Redbank Creek crossing number 3 due to
	extensive bridge and pavement damage (2.5k's Hampton side of O'Grady
•	Rd)
	SOMERSET
	 Esk-Kilcoy Road – at Shaws Gully (1km north spit) & Myers Gully (near
	Nofz Lane)
	SPLIT YARD CREEK

.

.

	 Wivenhoe-Somerset Road is closed to all traffic at Split Yard Creek TOOGOOLAWAH Ivory Creek Road (approx 6km north)
Marine:	Moggill Ferry out
Other:	Wivenhoe Dam releases will be maintained at 3,500m3/sec and as such levels in the Brisbane River will consistent until next week.
141	Ipswich City Council will be operating two separate assembly points for volunteers at Sports ovals at Dale Road Camira and Briggs Road Churchill. No QPS assistance required.

12. Structures

Homes and Streets:	Estimate: 768 Urban streets impacted as well as Rosewood, Marburg, Thagoona, resulting in approx 10,000 properties affected.	
	Ipswich CC current estimate is that there are 7041 houses impacted by flood waters. There are no houses in Ipswich currently inundated.	
oouncil:	 Moderate flooding through Esk council office with damage to carpets, furniture and other items 	
	 Major damage to the Esk Library and Arts Centre with majority books destroyed. 	
Government Offices:	To be assessed when flood waters recede.	
Schools:	School holidays at present.	
Hospitals:	Esk Hospital is open and has received supplies of essential medical goods	
Dams:	Wivenhoe and Somerset dams – no reported damage to these dams.	

13. Services

Communications	
	include estimated time of reconnection)
Telephone Network:	 Landline services: Most voice services have been were restored by approx 2pm 14/01/11 to Lowood and Fernvale exchanges (a break in the fibre transmission line approx 1.4km from Lowood). Voices services from the Jimna exchange are down (suspected transmission fault, however Telstra not able to reach due to 'Red Zone no-go status') Voice services provided by the Mount Kilcoy exchange may not be available or intermittent due to power supply issues.
Mobile Telephone Network:	 Telstra reports in greater detail current mobile base stations experiencing issues (that may affect surrounding areas): Mt Stradbroke (no service due to power outage) Lowood (no service due to power outage) Ironbark (GSM mobile coverage only) Vodafone reports are no significant site outages however local issues may still be present.
	Optus has no listings of mobile network outages/issues within the Somerset

Version – 1.01a 11/01/2	2011
-------------------------	------

Version - 1.01a 11/01/2011	
	region (as at 11:00 15/01/2011.
Radio (2-way):	QPS radio working okay
Broadcast Radio / TV:	Nil issues.
Power	
	stimated time of reconnection)
Mains power:	 At 4:14pm on 15/1/2011 Brisbane Valley 1827 homes affected. 1308 restored Ipswich and Surrounds, 5116 affected. 3795 restored Energex currently assessing the safety of switching power back on to affected areas.
	 <u>Electrical Infrastructure:</u> Powerlink is onsite at Moore assessing two damaged 275,000 volt transmission towers (one is on a lean, the other is partially twisted). The transmission lines supply suburbs of greater Brisbane (from Tarong Power Stations to the South Pine distributor) and are still operational.
Auxiliary power:	 Main street of Fernvale being powered by generators (including Futures Centre)
Public Transport	Ipswich rail line closed. Unknown time frame for recommencement. No travel
	between Ipswich to Sherwood.
Water	j.
	 Advice from Chief Medical Officer, Queensland to boil water if suspected to be contaminated. Nil problems with water supply at Ipswich. Somerset Town Water Supply: Esk; Toogoolawah – Yes Fernvale – No (temporary supply now depleted). Bottled water supplied by QUU to Futures Centre Lowood & Kilcoy – Yes (limited supply) Tarampa, Minden – No. Bottle water supplied by QUU to Minden State School Coominya – Tank water supplies A Boil Alert at 11:15 14/01/11 was issued by QUU as a precaution for
	Minden, Fernvale, Lowood, Brightview, Coolana, Helenvale Estate, Tarampa and Vernor
Sewerage	
	Nil problems with sewerage at Ipswich or Somerset. The 2 submersible pumps used at Lowood Water Treatment Plant were destroyed on 11/01/11, with the backup above-ground pump currently under water and not operational

ECONOMIC

14. INDUSTRY

Sector:	Numerous businesses closed due to the flood waters, but accurate figures
	unavailable at this stage.
	DEEDI involved in flood response through DDC.

Version - 1.01a 11/01/2011					
Sector:	>				
Finance:		All and a second se	 		

ENVIRONMENT

15. Environmental Impact

Opportunistic Crime: 17 jobs reported since commencement - 11/1/2011 at 3:00pm

One Mile x 4; Redbank x1; Goodna x2; Leichhardt x4; Riverview x1; North Booval x1; Barellan Point x1; Ipswich x1; North Ipswich x1; Wulkuraka x1.

On the evening of 15/1/11 detectives from Ipswich CIB charged a male juvenile with **2 burglary** offences in the flood affected areas of Leichhardt and Wulkaraka.

CAL ARRANGEMENTS

TOWN (for Premiers Report)

	Houses still inundated	Yards still inundated	Houses evacuated	People evacuated	Houses affected	Businesses affected	Towns cut off (isolated)
	Nil at 0400 hrs (Council Modeling)	Less than 100 at 0400 hrs (Council Estimate)	760 estimated from Council, unable to confirm	890 (as of 1100hrs 14/01/11 ICC)	2400 at peak (Council modeling)	150 plus	Dundas and Wivenhoe Pocket.
Please add towns as req.							
Ď				X		Ipswich CBD 116 Goodna CBD 155	

NB: Not included in these figures - 262 premises (business and residential) in Brisbane Tce Goodna and 68 premises (business and residential) in Woogaroo St Goodna.

* these figures are daily total (not cumulative).

16. Updates to District/Local Contacts

Channes to Cantasta	In suich C	Serve all here	mmm sinks d s	Leeel Deserve	- O the - t	
Changes to Contacts:	I IDSWICH U	Jouncil nas	appointed a	l ocal Recove	ry Coordinator	
enterigee te eenteete.			appointed a	E000011100010	y coordinator	

Author:	Date:	Time:	Sign off:	Date:	Time: 0500
Snr Sgt K HODGSON	16/1/11	0500	Supt G Pitman	16/1/11	
Signature			Signature		



Situation Report

To:	State Disaster Co-ordination Centre	From:	Ipswich DDC	
CC:				

Date	Time	Sitrep No.
16/01/11	1100hrs	15

SITUATION OVERVIEW

- Weather

(Local observations)

Bremer River at Ipswich at 9.39am currently at 8.10 meters and rising (16.78 below bridge) MINOR **Brisbane River** at Mt Crosby at 10.36am currently at 16.49 meters and falling (4.14meters above bridge) MODERATE

All other rivers/creeks are listed as MINOR or BELOW MINOR.

Forecast for Sunday Issued at 7.45am EST 16/01/11

Mostly fine, just the chance of a light shower. Max 30

Monday Afternoon shower, possible storm Max 31 Tuesday Afternoon showers, possible storm Max 32 Wednesday Showers, thunderstorm Max 31 Thursday Showers, thunderstorm Max 30 Friday Mostly fine, possible shower Max 29 Saturday Mostly fine, possible shower Max 28

Damage assessment Overview

(Include brief Summary of effects)

Ipswich City Council:

As a result of the rapid damage assessment, Ipswich is able to announce the following statistics regarding the damage to businesses in the respective CBD's:

- Ipswich CBD 116
- Goodna CBD 155

Additional damage assessment in Goodna has produced the following statistics:

 262 premises (business and residential) in Brisbane Tce Goodna and 68 premises (business and residential) in Woogaroo St Goodna.

Somerset Council

- Houses SES are cleaning:
 - Lowood have 29 to clean, completed 6
 - Esk have 35 to clean, completed 20
 - Fernvale have 125 to clean, completed 50

Version – 1.01a 11/01/2011 3. Media Issues

(Include brief details of any media related issues)

Ipswich – buses have been organized to run from Redbank Plaza to Brisbane Terrace Goodna for the
volunteers assisting in the Goodna area clean-up. This will help to alleviate large numbers of
volunteer's private vehicles being parked in the disaster site at Brisbane Terrace Goodna. Buses will
leave on the hour from the Plaza.

Opportunistic Crime: 18 jobs reported since commencement - 11/01/2011 at 3:00pm

One Mile x 4; Redbank x1; Goodna x2; Leichhardt x4; Riverview x2 North Booval x1; Barellan Point x1; Ipswich x1; North Ipswich x1; Wulkuraka x1.

On the evening of 15/01/11 Detectives from Ipswich CIB charged a male juvenile with **2 burglary** offences in the flood affected areas of Leichhardt and Wulkaraka.

QPS patrols and operational staffing levels have been upgraded as a preventative measure to address the possibility of increased levels of opportunistic crime as a result of unoccupied premises.

Visit by Governor General of Australia, Ms Quentin BRYCE from 0900hrs to 1700hrs to inspect the flood affected areas of Ipswich and Grantham.

REGIONAL REPORTS

4. Summary Of Past 24 Hours By DDMG / LDMG / Region

(Include brief details of operations; visits, etc)

QPS patrols and operational staffing levels have been upgraded as a preventative measure to address the possibility of increased levels of opportunistic crime as a result of unoccupied premises.

Ipswich LDMG

- Contact person changed to Ross DRABBLE.
- LDMG negotiating use of Military members for Clean Up. Large number of volunteers.
- The LDCC will not be staffed from 5.00pm until 9.00am.

Somerset LDMG

- Contact person changed to Tony JACOBS
- Two generators working at Fernvale and some mains power providing supply to about 90 % of Fernvale.
 - Food & medical resupplies being performed today to isolated communities including:
 - > by vehicle 25 x 7-day food packs to Scrub Creek and 25 to Ivory Creek
 - by helicopter drops to Glen Halden, Collinton and Mt Stanley (using Linville at at staging point)
 - > by boat East Sommerville Road and England Creek road communities.
- 500 7-day food packs received via SDCC to Esk.
- Previous resupplies on 15/01/11 to isolated communities via flood boat & helipcotoer include Linville, Avoca Vale, Mt Stanley and Moore.

5. Projected Operations For Next 24/48 Hours

(Major problems next 24/48 hours. Anticipated resource requirements, including food re-supply)

Visit by Governor General of Australia, Ms Quentin BRYCE from 0900hrs to 1700hrs to inspect the flood affected areas of Ipswich and Grantham.

Helicopter delivery of food supplies to the isolated community at Beaconsfield via Kilcoy. Food loaded onto the helicopter and to be delivered in the daylight hours of 16/01/11.

The following three occurrences are detailed for QPS follow-up in the daylight hours of 16/01/11:

100 meters downstream from Colleges Crossing a utility vehicle is embedded in the creek bank. SES to provide a boat for Police to inspect the vehicle.

- Opposite Atkinson Drive Karana Downs is what appears to be a vehicle lodged in trees. SES to
 provide a boat for Police to inspect the vehicle.
- Information from the river area behind Boundary Street Moores Pocket, of a smell similar to a
 decomposing human. SES will provide a boat for QPS to investigate the area.

FACTS AND STATISTICS

6. Response

SES Tasks:	Received:	Completed:	
SES Numbers Local:		ж.	
Deployed:			
Staff Deployed			0
EMQ:			
QFRS:			
QAS:			
Resources Available:		, , , , , , , , , , , , , , , , , , , ,	
Problems Encountered:			_
General Comments:			

SOCIAL

7. Population

Deceased:	Maie: Female: Total:	3 0 3
	Comment:	Date of Event: 11/11/2011 @ 21:24hrs Location:
		Date of Event: 12/01/2011 @ 2220hrs Location: I
	*	Date of Event: 12/01/2011 @ 2301hrs Location: 1 Nil further reported deaths (10.45am 16/01/11).
Injured:	Male: Female: Total: Comment:	Nil known (Department of Health collating)
Missing:	Male: Female: Unknown: Total: Comment:	0 0 0 0 outstanding jobs. 37 jobs have been referred to the Ipswich District since the
		commencement of the Ipswich DDC. <u>All</u> investigations have been carried out by staff from Ipswich CIB. No further missing persons jobs (10.45am 16/01/11)

8. Evacuations

Evacuation Centres Activated:	5
Numbers Registered at Centres:	228 (at 5 centres) at 0900hrs
Numbers Staying in Centres:	Ipswich ~ 179 (4 locations) Somerset: ~ 49 (1 location) Total: 228
Origin:	As at 09:00am 16/01/11
Comment:	Resource Distribution Centre operating at the Ipswich Show Grounds to re-supply other centres.
D .	The centres will operate from 9am to 5pm each day from the show-grounds on Warwick Street and at Bundamba TAFE.
	Numbers: 276 currently evacuated and numbers are reducing as power is returned to unaffected areas.

9. Community Recovery Centres

Locations:	Ipswich Show grounds in coordination with evacuation centre. Bundamba TAFE, Fernvale Futures also open.	
Opening hours:	0900 - 1700	
Numbers Utilising	Consistent flow from evacuation centres	
Centre:	Fernvale – 800 meals per day.	
Issues		

10. Health

Somerset pharmacies Fernvale (no short-dated refrigerated medications)	Public Health:
 Nil to report	Mental Health:
Nil to report	Mental Heaith:

INFRASTRUCTURE

11. Transport (If roads, airstrips etc closed, include estimated time of opening)

•

.

Aviation:	Nil changes since previous reports
Rail:	Ipswich Rail Line services are currently terminating at Sherwood. Buses running
Road:	Ipswich Motorway – Ipswich District now open.
	IPSWICH REGION – Closed Roads:
	King Edward Parade
	Marsden Parade, Ipswich
	Lower James Street, Goodna
۰,	Lower William Street, Goodna
	 Woogaroo Street, Goodna
	Kholo Road, (Brisbane River)
	Junction Road, Karalee from Lyndon Way to Bendemeer
	Roderick Street (Btwn Roderick East & Ginn Streets – Traffic
	Management instigated by QPS)
	Chuwar – Mount Crosby Road (Colleges Crossing)
	SOMERSET REGION – Closed Roads:
	COOMINYA
-	 Watson Rd closed at Coominya-Connection Rd
	 West Rd near Mahons Rd
	CROSSDALE
	 Tooloorum Rd – Toolurum Bridge closed
	Woodgate Rd
	FERNVALE
	Brisbane Valley Hwy closed between Fernvale and Esk
	 Wivenhoe-Somerset Road – Titmarsh Bridge, Bryden
	GREGORS CREEK
	Gregors Creek Rd
	JIMNA
	 Kilcoy-Murgon Road is closed at Jimna due to a landslip.
	ESK
	 Brisbane Valley Hwy 5k south Esk (Poddy Gully & Geoff Fisher)
	 Esk-Crows Nest Rd - Taylors Bridge & Anduramba
	KILCOY .
	D'Aguilar Hwy – Blackbutt Range
	 Kilcoy-Murgan Rd – Jimna Range closed
	 McCauleys Ln – Dickinson Bridge
	Monsildale Rd
j i .	Neurum Rd
	 Sandy Creek Rd – Hubners Bridge
	Ten Mile Road
	LOWOOD
	Brightview Rd
	 Forest Hill-Fernvale Rd – East Lowood
	 Patrick Estate Rd – Pointings Bridge
	MINDEN/MARBURG
	 Strassburgs Rd – closed top end
	 Zabels Rd North – bridge damage – possible closure
	MINDEN
	 Zabels Road North (Bridge damage)
	MOORE
	The D'Aguilar Highway is closed at the Blackbutt Range due to a
	landslide.
	MURRUMBA

Version - 1.01a 11/01/2011	
	 Esk-Kilcoy Rd – at Murrumba REDBANK CREEK Esk Hampton Road is closed due to a roadslip at the top of the range. Esk-Hampton Road is closed at Redbank Creek crossing number 3 due to extensive bridge and pavement damage (2.5k's Hampton side of O'Grady Rd) SOMERSET Esk-Kilcoy Road – at Shaws Gully (1km north spit) & Myers Gully (near Nofz Lane) SPLIT YARD CREEK Wivenhoe-Somerset Road is closed to all traffic at Split Yard Creek
Marine:	Ivory Creek Road (approx 6km north)
wanne.	Moggill Ferry out
Other:	Wivenhoe Dam releases will be maintained at 3,500m3/sec and as such levels in the Brisbane River will consistent until next week.
	Ipswich City Council will be operating two separate assembly points for volunteers at Sports ovals at Dale Road Camira and Briggs Road Churchill. No QPS assistance required.

12. Structures

	•
	Estimate: 768 Urban streets impacted as well as Rosewood, Marburg, Thagoona, resulting in approx 10,000 properties affected.
	Ipswich CC current estimate is that there are 7041 houses impacted by flood waters. There are no houses in Ipswich currently inundated.
	 Damage assessment of the Somerset region being undertaken by SES and QFRS/Rural Fire over 8 sections of all properties, with section 8 first priority including:
Homes and Streets:	 97 SES civillian volunteers to Fernvale area (over 100 house) 20 Moreton Bay SES to Fernvale area
	 40 Gold Coast, Scenic Rim and Ipswich SES to Lowood 10 Esk SES with flood boat from Scenic Rim.
	Rural Fire Service has 5 trucks at Fernvale and 12 trucks at Lowood.
	Houses SES are cleaning:
	Lowood have 29 to clean in, completed 6
	Esk have 35 to clean, completed 20
	Fernvale have 125 to clean, completed 50.
	 Extensive damage to number of domestic properties from Minden to Lowood, Patrick Estate, Coominya, Esk, Toogoolawah, Wivenhoe Pocket and Kilcoy. Also damage to house rural properties.
Council:	 Moderate flooding through Esk council office with damage to carpets, furniture and other items
	 Major damage to the Esk Library and Arts Centre with majority books destroyed.
Government Offices:	To be fully assessed when flood waters recede.
Schools:	School holidays at present.
Hospitals:	Ipswich Hospital operational.
	Esk Hospital is open and has received supplies of essential medical goods.

Dams:	Wivenhoe and Somerset dams – no reported damage to these dams. A large section of the car park at Atkinson's Crossing viewing area has been washed away, along with safety barriers, internal roadways, damaged, and the water supply severed.
-------	---

13. Services

Communications	the investor of the stand dimension of the comparation (
(If communications of Telephone Network:	It, include estimated time of reconnection) Landline services:
	 Voice services to Lowood went down again at approx 9pm 15/01/11 – Telstra advised technicians are tasked to be onsite late morning 16/01/11. Voices services from the Jimna exchange are down (suspected transmission fault, however Telstra not able to reach due to 'Red Zone no-go status')
_	 All other exchanges are operational, however some localised faults do exist for outlying areas with damaged infrastructure
	 Mains power has been restored to all exchanges except for Moore and Mt Stanley are running on generators.
* *	 Voice services provided by the Mount Kilcoy exchange may not be available or intermittent due to power supply issues.
Mobile Telephone Network:	 Telstra reports in greater detail current mobile base stations experiencing issues (that may affect surrounding areas): Mt Stradbroke (no service due to power outage) Lowood (no service due to power outage) Ironbark (GSM mobile coverage only)
	 Vodafone reports are no significant site outages however local issues may still be present. Optus has no listings of mobile network outages/issues within the Somerset region.
Radio (2-way):	QPS radio working okay
Broadcast Radio / TV:	Nil issues.
Power power out, include e	estimated time of reconnection)
Mains power:	At 8:15am on 16/01/2011 Energex advise:
	Brisbane Valley 1219 homes affected. 1495 restored
	Ipswich and Surrounds 5528 affected. 4812 restored
×	Somerset Regional Council advise approximately 1500-2000 customers affected.
<u>.</u>	Electrical Infrastructure:
	 Powerlink is onsite at Moore assessing two damaged 275,000 volt
	transmission towers (one is on a lean, the other is partially twisted).
	 The transmission lines supply suburbs of greater Brisbane (from Tarong Power Stations to the South Pine distributor) and are still operational.
	• Energex will have approximately 20 crews engaged in restoration of supply and repairs in the Brisbane Valley area today, and progress is expected on restoration of supply to customers still affected.
u.	 However supply cannot be reconnected to premises which have suffered water damage until the customer's electrical contractor has tested and cleared the premise for re-connection. Fernvale township is approximately 90% restored. This is currently being

Version - 1.01a 11/01/2011	
a 10 e	 achieved through a tie to TRP4 and 2 x 1 MVA Gen Sets now on-line. Main customers such as the Petrol Station, Community Information Centre, Tavern, Bakery and all other local shops are energised. Local estates including Honeywood and an older estate to the Nth East are also connected (Streets include Burns St, Aspera St and Marsilea Rd). Later this afternoon the crew will do a black changeover to switch load being gen-sets to allow supply to be restored via generation to an addition estate called Brookside. Streets include Condamine Dve, Titmarsh circuit and Brentwood crt. In addition, ENERGEX is connecting 2 x 500 kva gensets in parallel to the Woolworths Centre enabling them to operate under full capacity and remove their hire gen set. Only limited small generators are available for distribution to other locations
Public Transport	
	Ipswich rail line closed. Unknown time frame for recommencement. No travel between Ipswich to Sherwood.
ater	
	Advice from Chief Medical Officer, Queensland to boil water if suspected to be contaminated. Nil problems with water supply at Ipswich. Somerset
	 Fernvale – Networked water supply being restored. Kilcoy – Power outage. Low supply. Lowood – Networked water supply being restored. Further repairs will be required. Some ongoing disruption to supply likely. Minden - Supply disrupted. Possible water quality issues.
2 -	 Tarampa - Supply disrupted. Esk/Toogoolawah – Some supply disruptions. Plant operating at limited capacity.
	 Linville – Power restored. Water being supplied to reservoir. A Boil Alert was re- issued 15/01/11 as a precaution for Minden, Fernvale, Lowood, Brightview, Coolana, Helenvale Estate, Tarampa, Vernor and surrounding areas on town supply.
	 Bottled water collection points: Fernvale Futures Complex and Information Centre Minden State School, Somerset Water Infrastructure:
	 The 2 submersible pumps used at Lowood Water Treatment Plant were destroyed on 11/01/11, with the backup above-ground pump currently under water and not operational
a	 Temporary bulk-water pump was brought online at 5am 15/01/11 to supply Lowood WTP, with the plant supplying treated water to the western side from approx 12:00 15/01/11 OULL advised mains supply water to Eerpyale. Lowcod & Minden, were
	 QUU advised mains supply water to Fernvale, Lowood & Minden were being scoured (as at 4:20pm 15/01/11) and would have clean water by the evening of 15/01/11. A 50m section of the water distribution network between Lowood and
	 A som section of the water distribution network between Lowood and Tarampa has been damaged, with no ETR, however as this is a loop main all residences at Tarampa should now have water
Sewerage	Nil problems with cowarage at Inquick
	Nil problems with sewerage at Ipswich. The 2 submersible pumps used at Lowood Water Treatment Plant were destroyed on 11/01/11, with the backup above-ground pump currently under

water and not operational

ECONOMIC

14. INDUSTRY

Sector:	Ipswich – 271 businesses affected. Operating levels unknown.
	Somerset – exact numbers to be sourced.
÷	 Most shops/outlets have limited to no regular delivery of supplies from major distributors (due to closure of distribution warehouses or limited access to heavy vehicles from warehouse to site)
×.	due to the flood waters, but accurate figures unavailable at this stage. DEEDI involved in flood response through DDC.
Sector:	
Finance:	

ENVIRONMENT

15. Environmental Impact

<u>Somerset</u> Extensive damage to the environment has occurred, will not be able to fully assess until the water level subside.

LOCAL ARRANGEMENTS

TOWN (for Premiers Report)

6	Houses still inundated	Yards still inundated	Houses evacuated	People evacuated	Houses affected	Businesses affected	Towns cut off (isolated)
3	Nil at 0400 hrs (Council Modeling)	Less than 100 at 0400 hrs (Council Estimate)	760 estimated from Council, unable to confirm	890 (as of 1100hrs 14/01/11 ICC)	2400 at peak (Council modeling)	150 plus	Dundas and Wivenhoe Pocket.
Please add towns as req.							
2						Ipswich CBD 116 Goodna CBD 155	

NB: Not included in these figures - 262 premises (business and residential) in Brisbane Tce Goodna and 68 premises (business and residential) in Woogaroo St Goodna.

* these figures are daily total (not cumulative).

Version – 1.01a 11/01/2011 16. Updates to District/Local Contacts

Changes to Contacts: Ipswich Council has appointed a Local Recovery Coordinator

Author:	Date:	Time:	Sign off:	Date:	Time:
A/Insp S Williams	16/1/11	1100	Supt G Pitman	16/1/11	1100
Signature			Signature		



Queensland Government Department of Emergency Services Emergency Management Queensland

Situation Report

To:	State Disaster Co-ordination Centre	From:	Ipswich DDC	
CC:				5 A
			1	

Date	Time	Sitrep No.
16/01/11	1600hrs	16

SITUATION OVERVIEW

.. Weather

(Local observations)

Bremer River at Ipswich at 11.25am currently at 8.10 meters and rising (16.78 below bridge) MINOR **Brisbane River** at Mt Crosby at 2.09pm currently at 16.50 meters and rising (4.15meters above bridge) MODERATE

All other rivers/creeks are listed as MINOR or BELOW MINOR.

Forecast for Sunday Issued at 7.45am EST 16/01/11

Mostly fine, just the chance of a light shower. Max 30

Monday Afternoon shower, possible storm Max 31

Tuesday Afternoon showers, possible storm Max 32

Wednesday Showers, thunderstorm Max 31

Thursday Showers, thunderstorm Max 30

Jay Mostly fine, possible shower Max 29

turday Mostly fine, possible shower Max 28

he next routine forecast will be issued at 4:10 pm EST Sunday

2. Damage assessment Overview

(Include brief Summary of effects)

Ipswich City Council:

As a result of the rapid damage assessment, Ipswich is able to announce the following statistics regarding the damage to businesses in the respective CBD's:

Ipswich CBD – 116

Goodna CBD – 155

Additional damage assessment in Goodna has produced the following statistics:

 262 premises (business and residential) in Brisbane Tce Goodna and 68 premises (business and residential) in Woogaroo St Goodna.

Somerset Council

Continue to coordinate cleaning of premises

3. Media Issues

(Include brief details of any media related issues)

Ipswich – buses have been organized to run from Redbank Plaza to Brisbane Terrace Goodna for the
volunteers assisting in the Goodna area clean-up. This will help to alleviate large numbers of
volunteer's private vehicles being parked in the disaster site at Brisbane Terrace Goodna. Buses will
leave on the hour from the Plaza.

Opportunistic Crime: 18 jobs reported since commencement - 11/01/2011 at 3:00pm

One Mile x 4; Redbank x1; Goodna x2; Leichhardt x4; Riverview x2 North Booval x1; Barellan Point x1; Ipswich x1; North Ipswich x1; Wulkuraka x1.

On the evening of 15/01/11 Detectives from Ipswich CIB charged a male juvenile with **2 burglary** offences in the flood affected areas of Leichhardt and Wulkaraka.

QPS patrols and operational staffing levels have been upgraded as a preventative measure to address the possibility of increased levels of opportunistic crime as a result of unoccupied premises.

Governor General of Australia, Ms Quentin BRYCE visited 700hrs to inspect the flood affected areas of 'pswich and Grantham.

REGIONAL REPORTS

4. Summary Of Past 24 Hours By DDMG / LDMG / Region

(Include brief details of operations; visits, etc)

QPS patrols and operational staffing levels have been upgraded as a preventative measure to address the possibility of increased levels of opportunistic crime as a result of unoccupied premises.

Ipswich LDMG

- Contact person changed to Ross DRABBLE.
- LDMG negotiating use of Military members for Clean Up. Large number of volunteers.
- The LDCC will not be staffed from 5.00pm until 9.00am.

Somerset LDMG

- Contact person changed to Tony JACOBS
- One generator working at Fernvale and some mains power providing supply to about 90 % of Fernvale. One generator off-line and may be operational in next few hours.
 - > Food & medical resupplies continue to be supplied to isolated communities.

Projected Operations For Next 24/48 Hours

(Major problems next 24/48 hours. Anticipated resource requirements, including food re-supply)

Fuel to Mt Stanley is being sourced and will be air-lifted. Both Ipswich & Somerset Councils will be moving away from Response towards Recovery.

FACTS AND STATISTICS

6. Response

SES Tasks:	Received:	Completed:	
SES Numbers			
Local:			2
Deployed:		· · · · · · · · · · · · · · · · · · ·	
Staff Deployed		12 ₁₄	
EMQ:	p.e.	• · · · · ·	
QFRS:			

Version - 1.01a 11/01/2011	
QAS:	
Resources Available:	
Problems Encountered:	
General Comments:	

SOCIAL

7. Population

Deceased:	Male: Female: Total: Comment:	3 0 3 Date of Event: 11/11/2011 @ 21:24hrs Location:
		Date of Event: 12/01/2011 @ 2220hrs Location: Date of Event: 12/01/2011 @ 2301hrs Location: Nil further reported deaths (3.45pm 16/01/11).
Injured:	Male: Female: Total: Comment:	Nil known (Department of Health collating)
Missing:	Male: Female: Unknown: Total: Comment:	0 0 0 0 0 0 0 0 0 0 0 0 0 0

8. Evacuations

Evacuation Centres Activated:	5
Numbers Registered at Centres:	258 (at 5 centres) at 1430hrs
Numbers Staying in Centres:	Ipswich ~ 209 (4 locations) Somerset: ~ 49 (1 location) Total: 258
Origin:	As at 2:30pm 16/01/11
Comment:	Resource Distribution Centre operating at the Ipswich Show Grounds to re-supply other centres.

The centres will operate from 9am to 5pm each day from the show-grounds on Warwick Street and at Bundamba TAFE.
 Numbers are reducing as power is returned to unaffected areas.

9. Community Recovery Centres

Locations:	Ipswich Show grounds in coordination with evacuation centre. Bundamba TAFE, Fernvale Futures also open.	
Opening hours:	0900 - 1700	
Numbers Utilising	Consistent flow from evacuation centres	
Centre:	Fernvale – 800 meals per day.	
Issues		



10. Health

Public Health:	Three police officers from Goodna are being treated for floodwater related foot infections and will be absent from work, as a result, for two days. Health advice has been disseminated.
	Somerset pharmacies - Fernvale (no short-dated refrigerated medications).
Mental Health:	Nil to report

INFRASTRUCTURE



1. Transport

(If roads, airstrips etc closed, include estimated time of opening)

Aviation:	Nil changes since previous reports
Rail:	Ipswich Rail Line services are currently terminating at Sherwood. Buses running
Road:	Ipswich Motorway – Ipswich District now open.
	IPSWICH REGION – Closed Roads:
	King Edward Parade
	 Marsden Parade, Ipswich
	 Lower James Street, Goodna
	 Lower William Street, Goodna
	 Woogaroo Street, Goodna
	 Kholo Road, (Brisbane River)
	 Junction Road, Karalee from Lyndon Way to Bendemeer
	 Roderick Street (Btwn Roderick East & Ginn Streets – Traffic
	Management instigated by QPS)
	 Chuwar – Mount Crosby Road (Colleges Crossing)

	SOMERSET REGION - Closed Roads:
	COOMINYA
	Watson Rd closed at Coominya-Connection Rd
	 West Rd near Mahons Rd
	CROSSDALE
	Tooloorum Rd – Toolurum Bridge closed
	Woodgate Rd
a.	FERNVALE
	 Brisbane Valley Hwy closed between Fernvale and Esk
	 Wivenhoe-Somerset Road – Titmarsh Bridge, Bryden
	GREGORS CREEK
	Gregors Creek Rd
	JIMNA
	 Kilcoy-Murgon Road is closed at Jimna due to a landslip.
	ESK
	 Brisbane Valley Hwy 5k south Esk (Poddy Gully & Geoff Fisher)
	 Esk-Crows Nest Rd - Taylors Bridge & Anduramba
	KILCOY
<i>t</i>	D'Aguilar Hwy – Blackbutt Range
	Kilcoy-Murgan Rd – Jimna Range closed
	McCauleys Ln – Dickinson Bridge
	Monsildale Rd
	Neurum Rd Neurum Rd Neurum Rd
	Sandy Creek Rd – Hubners Bridge
	Ten Mile Road LOWOOD
	Brightview Rd
	 Forest Hill-Fernvale Rd – East Lowood
	 Patrick Estate Rd – Pointings Bridge
	MINDEN/MARBURG
	 Strassburgs Rd – closed top end
	 Zabels Rd North – bridge damage – possible closure
.)	MINDEN
	Zabels Road North (Bridge damage)
	MOORE
	 The D'Aguilar Highway is closed at the Blackbutt Range due to a
	landslide.
	MURRUMBA
	 Esk-Kilcoy Rd – at Murrumba
	REDBANK CREEK
	 Esk Hampton Road is closed due to a roadslip at the top of the range.
	 Esk-Hampton Road is closed at Redbank Creek crossing number 3 due to
	extensive bridge and pavement damage (2.5k's Hampton side of O'Grady
	Rd) SOMERSET
	 Esk-Kilcoy Road – at Shaws Gully (1km north spit) & Myers Gully (near
	Nofz Lane)
	SPLIT YARD CREEK
	Wivenhoe-Somerset Road is closed to all traffic at Split Yard Creek
	TOOGOOLAWAH
	Ivory Creek Road (approx 6km north)
Marine:	Moggill Ferry out
Other:	Wivenhoe Dam releases will be maintained and as such levels in the Brisbane
31	River will consistent until next week.

a A

12. Structures

	Estimate: 768 Urban streets impacted as well as Rosewood, Marburg, Thagoona, resulting in approx 10,000 properties affected.
	Ipswich CC current estimate is that there are 7041 houses impacted by flood waters. There are no houses in Ipswich currently inundated.
Homes and Streets:	 Damage assessment of the Somerset region being undertaken by SES and QFRS/Rural Fire over 8 sections of all properties, with section 8 first priority including:
nomes and otreets.	 97 SES civillian volunteers to Fernvale area (over 100 house) 20 Moreton Bay SES to Fernvale area
	 A0 Gold Coast, Scenic Rim and Ipswich SES to Lowood
	10 Esk SES with flood boat from Scenic Rim.
	Rural Fire Service has 5 trucks at Fernvale and 12 trucks at Lowood.
	 Extensive damage to number of domestic & rural properties from Minden to Lowood, Patrick Estate, Coominya, Esk, Toogoolawah, Wivenhoe Pocket and Kilcoy.
Council:	 Moderate flooding through Esk council office with damage to carpets, furniture and other items
· · · · ·	 Major damage to the Esk Library and Arts Centre with majority books destroyed.
Government Offices:	To be fully assessed when flood waters recede.
Schools:	School holidays at present.
Hospitals:	Ipswich Hospital operational. Esk Hospital operational.
	Wivenhoe and Somerset dams - no reported damage to these dams.
Dams:	A large section of the car park at Atkinson's Crossing viewing area has been
	washed away, along with safety barriers, internal roadways, damaged, and the water supply severed.

3. Services

i

5

	It, include estimated time of reconnection)
Telephone Network:	 Landline services: Voice services to Lowood went down again at approx 9pm 15/01/11 – Telstra advised technicians are tasked to be onsite late morning 16/01/11. Voices services from the Jimna exchange are down (suspected transmission fault, however Telstra not able to reach due to 'Red Zone no-go status') All other exchanges are operational, however some localised faults do exist for outlying areas with damaged infrastructure Mains power has been restored to all exchanges except for Moore and Mt Stanley are running on generators. Voice services provided by the Mount Kilcoy exchange may not be
	available or intermittent due to power supply issues.
Mobile Telephone Network:	 Telstra reports in greater detail current mobile base stations experiencing issues (that may affect surrounding areas): Mt Stradbroke (no service due to power outage)

<u>'Version – 1.01a 11/01/2011</u>	
	 Lowood (no service due to power outage) Ironbark (GSM mobile coverage only) Fernvale (problematic) Vodafone reports are no significant site outages however local issues may still be present. Optus has no listings of mobile network outages/issues within the
	Somerset region.
Radio (2-way):	QPS radio working okay
Broadcast Radio / TV:	Nil issues.
Power	
(If power out, include e	stimated time of reconnection)
Mains power:	At 3:57pm on 16/01/2011 Energex advise:
	Brisbane Valley 1046 customers currently affected.
	 Ipswich and Surrounds 2693 customers currently affected.
t	Somerset Regional Council advise approximately 1500-2000 customers affected.
	 <u>Electrical Infrastructure:</u> Powerlink is onsite at Moore assessing two damaged 275,000 volt transmission towers (one is on a lean, the other is partially twisted). The transmission lines supply suburbs of greater Brisbane (from Tarong Power Stations to the South Pine distributor) and are still operational. Energex will have approximately 20 crews engaged in restoration of supply and repairs in the Brisbane Valley area today, and progress is expected on restoration of supply to customers still affected. However supply cannot be reconnected to premises which have suffered water damage until the customer's electrical contractor has tested and cleared the premise for re-connection.
Auxiliary power:	 Fernvale township has decreased from 90% as a result of one generator not currently operational. Second MVA generator working. Main customers such as the Petrol Station, Community Information Centre, Tavern, Bakery and all other local shops are energised. Local estates including Honeywood and an older estate to the Nth East are also connected (Streets include Burns St, Aspera St and Marsilea Rd).
	 Later this afternoon the crew will do a black changeover to switch load being gen-sets to allow supply to be restored via generation to an addition estate called Brookside. Streets include Condamine Dve, Titmarsh circuit and Brentwood crt.
	 In addition, ENERGEX is connecting 2 x 500 kva gensets in parallel to the Woolworths Centre enabling them to operate under full capacity and remove their hire gen set. Only limited small generators are available for distribution to other locations
Public Transport	
	Ipswich rail line closed. Unknown time frame for recommencement. No travel
1. A.C. 1	between Ipswich to Sherwood.
Water	
×	Advice from Chief Medical Officer, Queensland to boil water if suspected to be contaminated. Nil problems with water supply at Ipswich. Somerset
	 Fernvale – Networked water supply being restored.
	 Kilcoy – Power outage. Low supply.

Version - 1.01a 11/01	 Lowood – Networked water supply being restored. Further repairs will be
	required. Some ongoing disruption to supply likely.
	 Minden - Supply disrupted. Possible water quality issues.
	Tarampa - Supply disrupted.
	 Esk/Toogoolawah – Some supply disruptions. Plant operating at limited
	 capacity.
	 Linville – Power restored. Water being supplied to reservoir.
	 A Boil Alert was re- issued 15/01/11 as a precaution for Minden, Fernvale
	Lowood, Brightview, Coolana, Helenvale Estate, Tarampa, Vernor and
	surrounding areas on town supply.
	 Bottled water collection points:
	 Fernvale Futures Complex and Information Centre
	 Minden State School,
	Somerset Water Infrastructure:
e	The 2 submersible pumps used at Lowood Water Treatment Plant were
	destroyed on 11/01/11, with the backup above-ground pump currently
	under water and not operational
	 Temporary bulk-water pump was brought online at 5am 15/01/11 to supp
	Lowood WTP, with the plant supplying treated water to the western side
	from approx 12:00 15/01/11
	 QUU advised mains supply water to Fernvale, Lowood & Minden were
	being scoured (as at 4:20pm 15/01/11) and would have clean water by the
	evening of 15/01/11.
	 A 50m section of the water distribution network between Lowood and
	Tarampa has been damaged, with no ETR, however as this is a loop ma
	all residences at Tarampa should now have water
Sewerage	
	Nil problems with sewerage at Ipswich.
	The 2 submersible pumps used at Lowood Water Treatment Plant were
	destroyed on 11/01/11, with the backup above-ground pump currently under
	water and not operational

FCONOMIC

1

I. INDUSTRY

Sector:	 Ipswich – 271 businesses affected. Operating levels unknown. Somerset – exact numbers to be sourced. Most shops/outlets have limited to no regular delivery of supplies from major distributors (due to closure of distribution warehouses or limited access to heavy vehicles from warehouse to site)
	due to the flood waters, but accurate figures unavailable at this stage. DEEDI involved in flood response through DDC.
Sector:	
Finance:	

ENVIRONMENT

15. Environmental Impact

Somerset

Extensive damage to the environment has occurred, will not be able to fully assess until the water level subside.

LOCAL ARRANGEMENTS

TOWN (for Premiers Report)

Houses still inundated	Yards still inundated	Houses evacuated	People evacuated	Houses	Businesses affected	Towns cut off (isolated)
Nil at 15/01/11 (Council Modeling)	Less than 50 (Council Estimate)	760 estimated from Councils	890 (as of 1100hrs 14/01/11 ICC)	2400 at peak (Council modeling)	300 plus (Ipswich CBD 116 Goodna CBD 155)	0 (as at 16/01/11)

B: Not included in these figures - 262 premises (business and residential) in Brisbane Tce Goodna and 68 premises (business and residential) in Woogaroo St Goodna.

* these figures are daily total (not cumulative).

16. Updates to District/Local Contacts

,

Changes to Contacts:	Ipswich City Council have now established a central email group: RecoveryGroup@ipswich.gld.gov.au.
	Somerset has provided a new email address of:

Author: A/Insp S Williams	Date: 16/1/11	Time: 1600	Sign off: Supt G Pitman	Date: 16/1/11	Time: 1600
gnature			Signature		



Queensland Government Department of Emergency Services Emergency Management Queensland

Situation Report

To:	State Disaster Co-ordination Centre	From:	Ipswich DDC	
CC:			4 ,	

Date	Time	Sitrep No.
16/01/11	1600hrs	16

SITUATION OVERVIEW

. Weather

(Local observations)

Bremer River at Ipswich at 11.25am currently at 8.10 meters and rising (16.78 below bridge) MINOR **Brisbane River** at Mt Crosby at 2.09pm currently at 16.50 meters and rising (4.15meters above bridge) MODERATE

All other rivers/creeks are listed as MINOR or BELOW MINOR.

Forecast for Sunday Issued at 7.45am EST 16/01/11	
Mostly fine, just the chance of a light shower. Max 30	
Monday Afternoon shower, possible storm Max 31	
Tuesday Afternoon showers, possible storm Max 32	
Wednesday Showers, thunderstorm Max 31	
Thursday Showers, thunderstorm Max 30	
day Mostly fine, possible shower Max 29	
maturday Mostly fine, possible shower Max 28	
he next routine forecast will be issued at 4:10 pm EST Sunday	

2. Damage assessment Overview

(Include brief Summary of effects)

Ipswich City Council:

As a result of the rapid damage assessment, Ipswich is able to announce the following statistics regarding the damage to businesses in the respective CBD's:

- Ipswich CBD 116
- Goodna CBD 155

Additional damage assessment in Goodna has produced the following statistics:

 262 premises (business and residential) in Brisbane Tce Goodna and 68 premises (business and residential) in Woogaroo St Goodna.

Somerset Council

Continue to coordinate cleaning of premises

3. Media Issues

(Include brief details of any media related issues)

Ipswich – buses have been organized to run from Redbank Plaza to Brisbane Terrace Goodna for the
volunteers assisting in the Goodna area clean-up. This will help to alleviate large numbers of
volunteer's private vehicles being parked in the disaster site at Brisbane Terrace Goodna. Buses will
leave on the hour from the Plaza.

Opportunistic Crime: 18 jobs reported since commencement - 11/01/2011 at 3:00pm

One Mile x 4; Redbank x1; Goodna x2; Leichhardt x4; Riverview x2 North Booval x1; Barellan Point x1; Ipswich x1; North Ipswich x1; Wulkuraka x1.

On the evening of 15/01/11 Detectives from Ipswich CIB charged a male juvenile with **2 burglary** offences in the flood affected areas of Leichhardt and Wulkaraka.

QPS patrols and operational staffing levels have been upgraded as a preventative measure to address the possibility of increased levels of opportunistic crime as a result of unoccupied premises.

Governor General of Australia, Ms Quentin BRYCE visited 700hrs to inspect the flood affected areas of Ipswich and Grantham.

REGIONAL REPORTS

4. Summary Of Past 24 Hours By DDMG / LDMG / Region

(Include brief details of operations; visits, etc)

QPS patrols and operational staffing levels have been upgraded as a preventative measure to address the possibility of increased levels of opportunistic crime as a result of unoccupied premises.

Ipswich LDMG

- Contact person changed to Ross DRABBLE.
- LDMG negotiating use of Military members for Clean Up. Large number of volunteers.
- The LDCC will not be staffed from 5.00pm until 9.00am.

Somerset LDMG

- Contact person changed to Tony JACOBS
- One generator working at Fernvale and some mains power providing supply to about 90 % of Fernvale. One generator off-line and may be operational in next few hours.
 - Food & medical resupplies continue to be supplied to isolated communities.

Projected Operations For Next 24/48 Hours

(Major problems next 24/48 hours. Anticipated resource requirements, including food re-supply)

Fuel to Mt Stanley is being sourced and will be air-lifted. Both Ipswich & Somerset Councils will be moving away from Response towards Recovery.

FACTS AND STATISTICS

6. Response

SES Tasks:	Received:	Completed:	
SES Numbers			
Local:			
Deployed:			
Staff Deployed		2	11 (1) (1) (1) (1) (1) (1) (1) (1) (1) (
EMQ:			
QFRS:			

Version - 1.01a 11/01/2011	•
QAS:	
Resources Available:	A STATE AND A CHARACTER A
Problems Encountered:	
General Comments:	

SOCIAL

1

7. Population

Deceased:	Male: Female: Total: Comment:	3 0 3 Date of Event: 11/11/2011 @ 21:24hrs
		Location: Date of Event: 12/01/2011 @ 2220hrs Location:
		Date of Event: 12/01/2011 @ 2301hrs Location: Nil further reported deaths (3.45pm 16/01/11).
Injured:	Maie: Female: Total: Comment:	Nil known (Department of Health collating)
Missing:	Male: Female: Unknown: Total: Comment:	0 0 0 0 0 0 outstanding jobs. 37 jobs have been referred to the Ipswich District since the commencement of the Ipswich DDC. <u>All</u> investigations have been carried out by staff from Ipswich CIB.
		No further missing persons jobs (3.45pm 16/01/11)

8. Evacuations

Evacuation Centres Activated:	5
Numbers Registered at Centres:	258 (at 5 centres) at 1430hrs
Numbers Staying in Centres:	Ipswich ~ 209 (4 locations) Somerset: ~ 49 (1 location) Total: 258
Origin:	As at 2:30pm 16/01/11
Comment:	Resource Distribution Centre operating at the Ipswich Show Grounds to re-supply other centres.

÷

The centres will operate from 9am to 5pm each day from the show-grounds on Warwick Street and at Bundamba TAFE.
 Numbers are reducing as power is returned to unaffected areas.

9. Community Recovery Centres

Locations:	Ipswich Show grounds in coordination with evacuation centre. Bundamba TAFE, Fernvale Futures also open.	
Opening hours:	0900 - 1700	
Numbers Utilising	Consistent flow from evacuation centres	
Centre:	Fernvale – 800 meals per day.	i.
Issues		

10. Health

Public Health:	Three police officers from Goodna are being treated for floodwater related foot infections and will be absent from work, as a result, for two days. Health advice has been disseminated.
	 <u>Somerset pharmacies</u> Fernvale (no short-dated refrigerated medications).
Mental Health:	Nil to report

INFRASTRUCTURE



1. Transport

(If roads, airstrips etc closed, include estimated time of opening)

Aviation:	Nil changes since previous reports
Rail:	Ipswich Rail Line services are currently terminating at Sherwood. Buses running.
Road:	Ipswich Motorway – Ipswich District now open.
а. ,	 IPSWICH REGION – Closed Roads: King Edward Parade Marsden Parade, Ipswich Lower James Street, Goodna Lower William Street, Goodna Woogaroo Street, Goodna Kholo Road, (Brisbane River) Junction Road, Karalee from Lyndon Way to Bendemeer Roderick Street (Btwn Roderick East & Ginn Streets – Traffic Management instigated by QPS) Chuwar – Mount Crosby Road (Colleges Crossing)

Other:	Wivenhoe Dam releases will be maintained and as such levels in the Brisbane
Marine:	Moggill Ferry out
	Ivory Creek Road (approx 6km north)
÷1	Wivenhoe-Somerset Road is closed to all traffic at Split Yard Creek TOOGOOLAWAH
•	SPLIT YARD CREEK
127	Nofz Lane)
	 Esk-Kilcoy Road – at Shaws Gully (1km north spit) & Myers Gully (near
*	Rd) SOMERSET
a.	extensive bridge and pavement damage (2.5k's Hampton side of O'Grady
	 Esk-Hampton Road is closed at Redbank Creek crossing number 3 due to
	 Esk Hampton Road is closed due to a roadslip at the top of the range.
	REDBANK CREEK
	Esk-Kilcoy Rd – at Murrumba
	MURRUMBA
*	 The D'Aguilar Highway is closed at the Blackbutt Range due to a landslide.
	MOORE
	Zabels Road North (Bridge damage)
2	MINDEN
	 Zabels Rd North – bridge damage – possible closure
	 Strassburgs Rd – closed top end
	Patrick Estate Rd – Pointings Bridge MINDEN/MARBURG
	Forest Hill-Fernvale Rd – East Lowood
	Brightview Rd
	LOWOOD
	Ten Mile Road
	 Sandy Creek Rd – Hubners Bridge
100	Neurum Rd
	 McCauleys Ln – Dickinson Bridge Monsildale Rd
	Kilcoy-Murgan Rd – Jimna Range closed
	D'Aguilar Hwy – Blackbutt Range
	KILCOY
	 Esk-Crows Nest Rd - Taylors Bridge & Anduramba
	Brisbane Valley Hwy 5k south Esk (Poddy Gully & Geoff Fisher)
	ESK
	 JIMNA Kilcoy-Murgon Road is closed at Jimna due to a landslip.
	Gregors Creek Rd
	GREGORS CREEK
	 Wivenhoe-Somerset Road – Titmarsh Bridge, Bryden
*	 Brisbane Valley Hwy closed between Fernvale and Esk
	FERNVALE
	 Tooloorum Rd – Toolurum Bridge closed Woodgate Rd
	CROSSDALE
	West Rd near Mahons Rd
	 Watson Rd closed at Coominya-Connection Rd
ē.	COOMINYA

12. Structures

	Estimate: 768 Urban streets impacted as well as Rosewood, Marburg, Thagoona, resulting in approx 10,000 properties affected.		
	Ipswich CC current estimate is that there are 7041 houses impacted by flood waters. There are no houses in Ipswich currently inundated.		
Homes and Streets:	 Damage assessment of the Somerset region being undertaken by SES and QFRS/Rural Fire over 8 sections of all properties, with section 8 first priority including: 		
	97 SES civillian volunteers to Fernvale area (over 100 house)		
	20 Moreton Bay SES to Fernvale area		
	 40 Gold Coast, Scenic Rim and Ipswich SES to Lowood 10 Esk SES with flood boat from Scenic Rim. 		
1	 Rural Fire Service has 5 trucks at Fernvale and 12 trucks at 		
	Lowood.		
	 Extensive damage to number of domestic & rural properties from Minden to Lowood, Patrick Estate, Coominya, Esk, Toogoolawah, Wivenhoe Pocket and Kilcoy. 		
Council:	 Moderate flooding through Esk council office with damage to carpets, furniture and other items 		
	 Major damage to the Esk Library and Arts Centre with majority books destroyed. 		
Government Offices:	To be fully assessed when flood waters recede.		
Schools:	School holidays at present.		
Hospitals:	Ipswich Hospital operational.		
	Esk Hospital operational.		
50 E	Wivenhoe and Somerset dams – no reported damage to these dams.		
Dams:	A large section of the car park at Atkinson's Crossing viewing area has been		
	washed away, along with safety barriers, internal roadways, damaged, and the water supply severed.		

3. Services

Communications	
(If communications ou	t, include estimated time of reconnection)
Telephone Network:	 Landline services: Voice services to Lowood went down again at approx 9pm 15/01/11 – Telstra advised technicians are tasked to be onsite late morning 16/01/11. Voices services from the Jimna exchange are down (suspected transmission fault, however Telstra not able to reach due to 'Red Zone no-go status') All other exchanges are operational, however some localised faults do exist for outlying areas with damaged infrastructure Mains power has been restored to all exchanges except for Moore and Mt Stanley are running on generators. Voice services provided by the Mount Kilcoy exchange may not be available or intermittent due to power supply issues.
Mobile Telephone Network:	 Telstra reports in greater detail current mobile base stations experiencing issues (that may affect surrounding areas): Mt Stradbroke (no service due to power outage)

Version - 1.01a 11/01/2011	
	 Lowood (no service due to power outage) Ironbark (GSM mobile coverage only) Fernvale (problematic) Vodafone reports are no significant site outages however local issues may still be present. Optus has no listings of mobile network outages/issues within the Semanat region
Radio (2-way):	QPS radio working okay
Broadcast Radio / TV:	Nil issues.
broadcast readion i v.	Hii 155005.
Power	
(If power out, include e	stimated time of reconnection)
Mains power:	 At 3:57pm on 16/01/2011 Energex advise: Brisbane Valley 1046 customers currently affected. Ipswich and Surrounds 2693 customers currently affected. Somerset Regional Council advise approximately 1500-2000 customers affected.
	 Electrical Infrastructure: Powerlink is onsite at Moore assessing two damaged 275,000 volt transmission towers (one is on a lean, the other is partially twisted). The transmission lines supply suburbs of greater Brisbane (from Tarong Power Stations to the South Pine distributor) and are still operational. Energex will have approximately 20 crews engaged in restoration of supply and repairs in the Brisbane Valley area today, and progress is expected on restoration of supply to customers still affected. However supply cannot be reconnected to premises which have suffered water damage until the customer's electrical contractor has tested and cleared the premise for re-connection.
Auxiliary power:	 Fernvale township has decreased from 90% as a result of one generator not currently operational. Second MVA generator working. Main customers such as the Petrol Station, Community Information Centre, Tavern, Bakery and all other local shops are energised. Local estates including Honeywood and an older estate to the Nth East are also connected (Streets include Burns St, Aspera St and Marsilea Rd). Later this afternoon the crew will do a black changeover to switch load being gen-sets to allow supply to be restored via generation to an addition estate called Brookside. Streets include Condamine Dve, Titmarsh circuit and Brentwood crt.
а Т	 In addition, ENERGEX is connecting 2 x 500 kva gensets in parallel to the Woolworths Centre enabling them to operate under full capacity and remove their hire gen set. Only limited small generators are available for distribution to other locations
Public Transport	
	Ipswich rail line closed. Unknown time frame for recommencement. No travel between Ipswich to Sherwood.
Water	Detween pawien to onerwood,
	Advice from Chief Medical Officer, Queensland to boil water if suspected to be contaminated. Nil problems with water supply at Ipswich. <u>Somerset</u> • Fernvale – Networked water supply being restored. • Kilcoy – Power outage. Low supply.

.

Version - 1.01a 11/01/2011	
Version – 1.01a 11/01/2011	 Lowood – Networked water supply being restored. Further repairs will be required. Some ongoing disruption to supply likely. Minden - Supply disrupted. Possible water quality issues. Tarampa - Supply disrupted. Esk/Toogoolawah – Some supply disruptions. Plant operating at limited capacity. Linville – Power restored. Water being supplied to reservoir. A Boil Alert was re- issued 15/01/11 as a precaution for Minden, Fernvale, Lowood, Brightview, Coolana, Helenvale Estate, Tarampa, Vernor and surrounding areas on town supply. Bottled water collection points: Fernvale Futures Complex and Information Centre Minden State School, Somerset Water Infrastructure: The 2 submersible pumps used at Lowood Water Treatment Plant were destroyed on 11/01/11, with the backup above-ground pump currently under water and not operational Temporary bulk-water pump was brought online at 5am 15/01/11 to supply Lowood WTP, with the plant supplying treated water to the western side from approx 12:00 15/01/11 QUU advised mains supply water to Fernvale, Lowood & Minden were being scoured (as at 4:20pm 15/01/11) and would have clean water by the evening of 15/01/11. A 50m section of the water distribution network between Lowood and Tarampa has been damaged, with no ETR, however as this is a loop main
Sewerage	all residences at Tarampa should now have water
	Nil problems with sewerage at Ipswich.
2.	The 2 submersible pumps used at Lowood Water Treatment Plant were destroyed on 11/01/11, with the backup above-ground pump currently under water and not operational

(

)	 Ipswich – 271 businesses affected. Operating levels unknown. Somerset – exact numbers to be sourced. Most shops/outlets have limited to no regular delivery of supplies from major distributors (due to closure of distribution warehouses or limited access to heavy vehicles from warehouse to site) due to the flood waters, but accurate figures unavailable at this stage. DEEDI involved in flood response through DDC.
Sector:	

ENVIRONMENT

15. Environmental Impact

Somerset

Extensive damage to the environment has occurred, will not be able to fully assess until the water level subside.

LOCAL ARRANGEMENTS

TOWN (for Premiers Report)

	Houses still inundated	Yards still inundated	Houses evacuated	People evacuated	Houses affected	Businesses affected	Towns cut off (isolated)
1	Nil at 15/01/11 (Council Modeling)	Less than 50 (Council Estimate)	760 estimated from Councils	890 (as of 1100hrs 14/01/11 ICC)	2400 at peak (Council modeling)	300 plus (lpswich CBD 116 Goodna CBD 155)	0 (as at 16/01/11)

-B: Not included in these figures - 262 premises (business and residential) in Brisbane Tce Goodna and 68 premises (business and residential) in Woogaroo St Goodna.

* these figures are daily total (not cumulative).

16. Updates to District/Local Contacts

Changes to Contacts:	Ipswich City Council have now established a central email group:
•	RecoveryGroup@ipswich.gld.gov.au.
	Somerset has provided a new email address of:
	Somerset has provided a new email address of:

Author: A/Insp S Williams	Date: 16/1/11	Time: 1600	Sign off: Supt G Pitman	Date: 16/1/11	Time: 1600
gnature		6	Signature		



Situation Report

To:	State Disaster Co-ordination Centre	From:	Ipswich DDC	
CC:				
	· · ·			

Date	Time	Sitrep No.
17/01/11	0500hrs	17

SITUATION OVERVIEW

1. Weather

(Local observations)

Bremer River at Ipswich at 8.30pm currently at 7.95 meters and steady MINOR

Brisbane River at Mt Crosby at 10.30pm currently at 16.49 meters and steady (4.20meters above bridge) MODERATE

All other rivers/creeks are listed as MINOR or BELOW MINOR.

Lockyer Ck at Rifle Range Rd 7.64m falling as at 05:30 AM SUN 16/01/11

Brisbane R at Savages Crossing 14.5m steady as at 05:40 AM SUN 16/01/11

Forecast for Monday (issued at 4.00pm Sunday)

An afternoon shower and possible thunderstorm. Light winds and an afternoon E to NE sea breeze. Min 20 Max 32

Tuesday Afternoon showers, thunderstorm Min 21 Max 32

Wednesday Showers, thunderstorm Min 21 Max 30

__ursday Showers, possible thunderstorm Min 21 Max 30

riday Mostly fine, possible shower Min 20 Max 29

aturday Mostly fine, possible shower Min 19 Max 28

unday Mostly fine, possible shower Min 19 Max 28

2. Damage assessment Overview

(Include brief Summary of effects)

Ipswich City Council:

- The council will provide accurate figures regarding damage assessment during business hours on the 17/1/11.
- QFRS and fly-over damage assessments will be completed on the 17/1/11.
- Commencement of "Impact Assessment" with key agencies in the region.
- Council's ECD representatives are consulting with local businesses to assess impact and assist with initial recovery.

Somerset Council

Continue to coordinate cleaning of premises

3. Media Issues

(Include brief details of any media related issues)

The following data relates to the volunteers and others assisting lpswich with the "Clean-up lpswich" program for Monday the 17 January 2011:

ADF - Total of 220 at Goodna CBD; Karalee and North Booval.

SES - Total 60 (including 30 interstate) at Goodna, Marburg, Rosewood & North Booval.

QFRS -180 staff at North Ipswich/Brassall; Moores Pocket Tivoli; Wulkaraka/Leichhardt; Goodna; Karalee and Bundamba.

Managed volunteers - On Sunday 16/1/11 there were 1100 registered volunteers working at Goodna; Bundamba; Moore's Pocket; Nth Ipswich; East Ipswich and Basin Pocket.

Opportunistic Crime: 24 jobs reported since commencement – 11/01/2011 at 3:00pm

One Mile x 3; Redbank x1; Goodna x2; Leichhardt x4; Riverview x1 North Booval x2; Barellan Point x1; Ipswich x1; North Ipswich x2; Wulkuraka x1; Redbank Plains x1; Woodend x1; Booval x1; Moore's Pocket x1; Scrub Creek x1; Clarendon x1.

On the evening of 16/01/11 Detectives from Ipswich CIB charged a male adult with **2 burglary** offences (plus 5 other non-related property offences) in the flood affected areas of Leichhardt and Wulkaraka – a co-offender to the male juvenile previously charged with the same offences.

Two adults (1 male, 1 female) were charged by Ipswich police with trespass in flood affected area of Churchill on the evening of 16/1/11. No indication that these persons had intent to commit other offences.

REGIONAL REPORTS

4. Summary Of Past 24 Hours By DDMG / LDMG / Region

(Include brief details of operations; visits, etc)

Jvernor General of Australia, Ms Quentin BRYCE visited 700hrs to inspect the flood affected areas of swich and Grantham.

swich LDMG

- Contact person changed to Ross DRABBLE.
- The Local Disaster Coordination Centre will **finish operating** at 5pm on the 16/1/11 and move into the Local Disaster Recovery Centre during business hours on the 17/1/11.
- Next LDMG meeting 9am on the 17/1/11.

Somerset LDMG

- Contact person changed to Tony JACOBS
- England Creek community- resupply by SES to community
- Banks Creek Rd Community- LDMG to investigate whether England Ck community links with Banks Ck, and whether resupply is needed.
- Burtons Bridge community- resupply has been completed.
- Food, fuel & medical resupplies performed today 16/01/11 to isolated communities including: by vehicle –
 - Scrub Creek 25 x 7-day food packs (done)
 - Ivory Creek 25 x 7-day food packs (done)
 - Wivenhoe Pocket & Splityard Creek 49 x 5-day food packs and 15 bags of care packs (this afternoon)
 - Coominya Twin Lakes Rd 10 x 5-day and 3 x 5-day packs to Main Green Swamp Rd (this afternoon)
 - Northbrook Parkway Dundas 6 xd 5-day packs (this afternoon)

by helicopter -

- Mt Stanley 15 x 5-day food packs and 20ltrs ULP (using Linville at at staging point) (done)
- Linville 12 x 5-day food packs and 4 slabs of water (at General Store for distribution) (done)
- Moore/Colinton district (north of D'Aguilar Hwy) 24 x 5-day food packs and 12 slabs of water (done)
- Harlin (eastern side BV Hwy) 12 x 5-day food packs, 4 slabs of water (done)

SES by boat -

- East Summerville Road 4 x 5-day food packs (including medications) (done)
- England Creek Road 25 x 5-day food packs (with baby formula and nappies) (done)

Previous resupplies on 15/01/11 to isolated communities via flood boat & helicopter include Linville, Avoca Vale, Mt Stanley and Moore.

Kilcoy

- Supervised self supply of the isolated areas of Cedarvale and Beaconsfield are underway. Small
 boats are ferrying residents and support services to and from, and a bus is conveying isolated
 persons into the IGA to re-supply. Both of those areas are no longer in need of further assistance,
 and the arrangement will continue until the bridges are repaired, hopefully this week.
- Community services staff visited the isolated communities of Cedarvale and Beaconsfield today and assisted with emergency payment processing.
- A helicopter food and reconnaissance flight was conducted of Kilcoy and Moore today. Food drops
 were conducted at Monsadale, Louisaville, Grays Road and Nth of Linville from Mt Stanley to Linville.

5. Projected Operations For Next 24/48 Hours

(Major problems next 24/48 hours. Anticipated resource requirements, including food re-supply)

Both councils – assessment of houses and business affected by flooding for damage assessment data. Both Ipswich & Somerset Councils will be moving away from Response towards Recovery. Assessment of re-supply to isolated communities and new plans to be instigated following the assessment in

the Somerset Region. Ipswich DDC to assess the continuation of the District Disaster Co-ordination Centre at the Yamanto police complex.

Continuation of the clean-up operations in both council areas.

FACTS AND STATISTICS

<u> </u>		
ES Tasks:	Received:	Completed:
ES Numbers	2	14
Local:		
Deployed:	ang tang tan ang ang ang ang ang ang ang ang ang a	
Staff Deployed		
EMQ:		
QFRS:		
QAS:	5	and the second
Resources Available:		
Problems Encountered:		
General Comments:		

SOCIAL

7. Population

<u>Response</u>

.

	Deceased:	Male: Female: Total: Comment:	3 0 3
			Nil further reported deaths (3.00am 17/01/11).
	Injured:	Male: Female: Total: Comment:	Nil known (Department of Health collating)
(Missing:	Male: Female: Unknown: Total: Comment:	0 0 0 0 0 outstanding jobs. 37 jobs have been referred to the Ipswich District since the commencement of the Ipswich DDC. <u>All</u> investigations have been carried out by staff from Ipswich CIB.
			No further missing persons jobs (3:00am 17/01/11)

8. Evacuations

Evacuation Centres Activated:	5
Numbers Registered at	244 (at 5 centres) at 1430hrs
ambers Staying in Centres:	Ipswich ~ 211 (4 locations) Somerset: ~ 30 (1 location) Total: 244
Origin:	As at 3:00am 17/01/11
Comment:	Close out strategies are being put in place with Centre Managers and Red Cross with a close down planned by Friday 21st January 2011, depending on appropriate housing being sourced.

9. Community Recovery Centres

Locations:	Ipswich Show grounds in coordination with evacuation centre. Bundamba TAFE, Fernvale Futures also open.
Opening hours:	0900 - 1700
Numbers Utilising	Consistent flow from evacuation centres
Centre:	Fernvale – 800 meals per day.

Issues	Ipswich CC has a welfare distribution centre at Camira Community Centre which will be closed by Friday this week and items transferred to Lifeline.

10. Health

Public Health:	Three police officers from Goodna are being treated for floodwater related foot infections and will be absent from work, as a result, for two days. Health advice has been disseminated.				
	Somerset pharmacies - Fernvale (no short-dated refrigerated medications).				
Mental Health:	Nil to report				

NFRASTRUCTURE

11. Transport (If roads, airstrips etc closed, include estimated time of opening)

Aviation:	Nil changes since previous reports
Rail:	Ipswich Rail Line services are currently terminating at Sherwood. Buses running.
Road:	 IPSWICH REGION – Closed Roads: King Edward Parade – may open late today or tomorrow Marsden Parade, Ipswich – may open late today or tomorrow Roderick Street (intersection will remain closed until Traffic light power is restored)
	 Roads closed due to Brisbane River levels: Kholo Road, (Brisbane River) Colleges Crossing Mt. Crosby Weir
	Council crews continue to proactively inspect and repair the City's affected road network, while BAU activity is being undertaken on unaffected areas.
	SOMERSET REGION – Closed Roads: CROSSDALE • Tooloorum Rd – Toolurum Bridge closed • Woodgate Rd
	 FERNVALE Brisbane Valley Hwy, closed north of Fernvale at Fernvale Bridge crossing. Wivenhoe-Somerset Road – Titmarsh Brisge, Bryden.
· · · · ·	 GREGORS CREEK Gregors Creek Rd JIMNA Kilcoy-Murgon Road is closed at Jimna due to a landslip.

Version - 1.01a 11/0	01/2011
	ESK
	 Esk-Crows Nest Rd - Taylors Bridge & Anduramba
	KILCOY
	 D'Aguilar Hwy – Blackbutt Range
	 Kilcoy-Murgon Rd – Jimna Range closed
	 McCauleys Ln – Dickinson Bridge
	Monsildale Rd
	Neurum Rd
	 Sandy Creek Rd – Hubners Bridge
	Ten Mile Road
	LOWOOD
	Brightview Rd
	 Forest Hill-Fernvale Rd – East Lowood
	MINDEN/MARBURG
	 Strassburgs Rd – closed top end
	 Zabels Road North (Bridge damage)
1 [°]	MOORE
	 The D'Aguilar Highway is closed at the Blackbutt Range due to a
/ U	landslide.
1	MURRUMBA .
	 Esk-Kilcoy Rd – at Murrumba
	REDBANK CREEK
1	 Esk Hampton Road is closed due to a roadslip at the top of the range.
	Esk-Hampton Road is closed at Redbank Creek crossing number 3 due to
	extensive bridge and pavement damage (2.5k's Hampton side of O'Grady
	Rd)
	SOMERSET
	 Esk-Kilcoy Road – at Shaws Gully (1km north spit) & Myers Gully (near
	Nofz Lane)
	SPLIT YARD CREEK
	 Wivenhoe-Somerset Road is closed to all traffic at Split Yard Creek
	TOOGOOLAWAH
	 Ivory Creek Road (approx 6km north)
Marine:	Moggill Ferry out
Other:	Wivenhoe Dam releases will be maintained and as such levels in the Brisbane
1	River will consistent until next week.

12. Structures

Vanian

1 04 . 14/04/

	Estimate: 768 Urban streets impacted as well as Rosewood, Marburg, Thagoona, resulting in approx 10,000 properties affected.				
	Ipswich CC current estimate is that there are 7041 houses impacted by flood waters. There are no houses in Ipswich currently inundated.				
Homes and Streets:	 Somerset Damage assessment of the Somerset region being undertaken by SES and QFRS/Rural Fire over 8 sections of all properties, with section 8 first priority including: 97 SES civillian volunteers to Fernvale area (over 100 house) 20 Moreton Bay SES to Fernvale area 40 Gold Coast, Scenic Rim and Ipswich SES to Lowood 10 Esk SES with flood boat from Scenic Rim. 				

Version - 1.01a 11/01/2011	· · · ·			
	 Rural Fire Service has 5 trucks at Fernvale and 12 trucks at Lowood. SES tasked to assist cleaning houses (as at 10:00 16/01/11): Lowood have 29 to clean in, completed 6 Esk have 35 to clean, completed 20 Fernvale have 125 to clean, completed 50. Fernvale - 230 homes flood damaged - 30 left to be cleaned out. Many are not occupiable, needing to be assessed by builders/electricians etc Lowood - 23 flood damaged, including Patrick Estate Clarendon/Tarampa areas- to be assessed in the future. 			
Council:	 Moderate flooding through Esk council office with damage to carpets, furniture and other items Major damage to the Esk Library and Arts Centre with majority books destroyed. 			
Government Offices:	To be fully assessed when flood waters recede.			
Schools:	School holidays at present.			
spitals:	Ipswich Hospital operational. Esk Hospital operational.			
Jams:	Wivenhoe and Somerset dams – no reported damage to these dams. A large section of the car park at Atkinson's Crossing viewing area has been washed away, along with safety barriers, internal roadways, damaged, and the water supply severed.			

13. Services

÷

Communications	
(If communications ou	t, include estimated time of reconnection)
Telephone Network:	 Ipswich Telstra building, safety category has been down graded to Amber Zone, which allows staff to work. Air condition units have been replaced. There has been no disruption. Somerset Lowood: Phone/internet/VOIP services returned to at 1230hrs 16/1/11. Voices services from the Jimna exchange are down (suspected transmission fault, however Telstra not able to reach due to 'Red Zone nogo status') Mains power has been restored to all exchanges except for Moore and Mt Stanley which are running on generators.
Mobile Telephone Network:	 Telstra reports in greater detail current mobile base stations experiencing issues (that may affect surrounding areas): Mt Stradbroke (no service due to power outage) Lowood (no service due to power outage) Ironbark (GSM mobile coverage only) Telstra technicians were escorted by emergency services to the Mt Stradbrooke from 7am this morning for repairs. Vodafone reports are no significant site outages (as at 17:30 14/01/2011) however local issues may still be present. Optus has no listings of mobile network outages/issues within the Somerset region (as at 11:00 15/01/2011) however local issues may still be present.
Radio (2-way):	QPS radio working okay
Broadcast Radio / TV:	Nil issues.

.

Version - 1.01a 11/01/2011

.

ų.

Power	
	le estimated time of reconnection)
Mains power:	At 1:00am on 17/01/2011 Energex advise customers currently affected:
	Brisbane Valley 771.
õ	 Ipswich & Surroundings Areas:- 2584
	Lowood – Mains supplied with no issues to township at present.
	Fernvale – The issue with Fernvale is the MAIN power line from Split yard is dow
	across the river and with the river overflowing Energex have been unable to
	repair. Possibly a week to repair at this stage maybe more.
	Tarampa – POWER ON
	Coominya – POWER ON
	Patrick Estate – NO POWER
	Kilcoy
	 Generator power was activated in Moore township at about 1800hrs,
	bringing power to around 2/3 of the township.
	 Power has been restored across Kilcoy area, with only isolated areas
	without power, and more areas coming online daily. Some areas do not
	have phone, but they seem to have satellite internet and are still
	communicating.
*:	
	Electrical Infrastructure
2	
	 Powerlink is onsite repairing three damaged 275,000 volt transmission
X	towers (2 at Moore, 1 at Mount England-Splityard Creek)
	 The transmission lines supply suburbs of greater Brisbane (from Tarong
	Power Stations to the South Pine distributor) and are still operational.
×	 Approximately 20 ENERGEX crews and contractors are continuing work in
	the area on repairs to the network where access to sites is available.
	 The main 11kV line from Wivenhoe substation to Fernvale has been
	damaged at the river and is currently in accessible for repair work.
~	 However supply cannot be reconnected to premises which have suffered
	water damage until the customer's electrical contractor has tested and
	cleared the premise for re-connection.
	cleared the premise for re-connection.
Auxiliary power:	Fernvale township has - 2 x 11kV trailer generators + 2 smaller generators for
	Woolworths (1 x trailer generator stopped at 2.30am 16/1/11) Aspera St,
	Fernvale. Still awaiting repair as of 2.30pm 16/01/11.
Public Transport	
	Ipswich rail line closed. Unknown time frame for recommencement. No travel
	between ipswich to Sherwood.
Nater	
	Advice from Chief Medical Officer, Queensland to boil water if suspected to be
	contaminated.
¥.	QUU monitoring their assets - no issues at the moment with water supply - visua
	inspections of assets once water recedes.
	Somerset
	 Fernvale – Networked water supply being restored.
	 Kilcoy – Power outage. Low supply.
	 Lowood – Temp Diesel Lowood River Pump Station operating at 140L/s to
	Lowood Res.

Version - 1.01a 11/01/2011	
	 Minden - Supply disrupted. Possible water quality issues.
	 Tarampa - Supply disrupted.
	 Esk/Toogoolawah – Some supply disruptions. Plant operating at limited
	capacity.
	 Linville – Power restored. Water being supplied to reservoir.
	 A Boil Alert was re- issued 15/01/11 as a precaution for Minden, Fernvale, Lowood, Brightview, Coolana, Helenvale Estate, Tarampa, Vernor and
	surrounding areas on town supply.
	Bottled water collection points:
	 Fernvale Futures Complex and Information Centre Minden State School,
	Somerset Water Infrastructure:
	 The 2 submersible pumps used at Lowood Water Treatment Plant were destroyed on 11/01/11, with the backup above-ground pump currently under water and not operational
	 Temporary bulk-water pump was brought online at 5am 15/01/11 to supply Lowood WTP, with the plant supplying treated water to the western side from approx 12:00 15/01/11
	 QUU advised mains supply water to Fernvale, Lowood & Minden were being scoured (as at 4:20pm 15/01/11) and would have clean water by the evening of 15/01/11.
a N	 A 50m section of the water distribution network between Lowood and Tarampa has been damaged, with no ETR, however as this is a loop main
	all residences at Tarampa should now have water
Sewerage	
	Nil problems with sewerage at Ipswich.
16.	The 2 submersible pumps used at Lowood Water Treatment Plant were destroyed on 11/01/11, with the backup above-ground pump currently under
	water and not operational

ECONOMIC

1

ector:	Ipswich - 271 businesses affected. Operating levels unknown.				
	Somerset – exact numbers to be sourced.				
1	 Most shops/outlets have limited to no regular delivery of supplies from major distributors (due to closure of distribution warehouses or limited access to heavy vehicles from warehouse to site) 				
Sector:	Fuel				
	Updated BP fuel supply in Ipswich as at 9.30 am 16/1/11:				
9	Blacksoil				
	Diesel 12,00 litres				
	E10 17,000 litres				
	Ultimate 11,000 litres				
	Silkstone received a delivery last night				
	Diesel 10,550 litres				
	unleaded 25,700 litres				
	Eastern Heights received a delivery this morning and has plenty of fuel				
	Yamanto				
	Diesel 8,000 litres				
	E10 10,000 litres				
	Kilcoy				
	BP service station is at the 3000 litre fuel cap and is now only serving emergency				

ä	for unleaded. One tank is holding 7,000 unleaded but the pump is broken, and they are endeavouring to have it repaired. Both service stations are rationed to \$40 per customer. BP Lowood – 1500ltrs ULP, received delivery Friday 14/01/11
	Shell Esk – 4000ltrs ULP, no diesel, may get delivery next Tuesday 18/01/11 Shell Fernvale - \$30 limit on fuels (except SES & emergency services), expected supply to last until anticipated resupply tomorrow night 17/01/11 Toogoolawah Roadhouse – 5000ltrs Diesel, 9000ltrs ULP, received delivery yesterday 15/01/11
	Somerset Dam Gen Store – 1600lts ULP, 4600ltrs PULP.

VIRONMENT

5. Environmental Impact

lpswich

EHO's are in the field identifying environmental issues as well as assessing inundated businesses. **Somerset**

Extensive damage to the environment has occurred, will not be able to fully assess until the water level subside.

LOCAL ARRANGEMENTS

TOWN (for Premiers Report)

Houses still inundated	Yards still inundated	Houses evacuated	People evacuated	Houses affected	Businesses affected	Towns cut off (isolated)
Nil at 15/01/11 (Council Modeling)	Less than 50 (Council Estimate)	760 estimated from Councils	890 (as of 1100hrs 14/01/11 ICC)	2400 at peak (Council modeling)	300 plus (lpswich CBD 116 Goodna CBD 155)	0 (as at 16/01/11)

NB: Not included in these figures - 262 premises (business and residential) in Brisbane Tce Goodna and 68 premises (business and residential) in Woogaroo St Goodna.

* these figures are daily total (not cumulative).

16. Updates to District/Local Contacts

Changes to Contacts:	Ipswich City Council have now established a central email group: RecoveryGroup@ipswich.gld.gov.au.
	Somerset has provided a new email address of:

.

Author:	Date: Time: Sign off:		Sign off:	Date:	Time:
Snr Sgt K Hodgson	17/1/11	0500	Supt G Pitman	17/1/11	0500
Signature			Signature		

Page 1 of 4

Bignell.NicoleS[MNR]

From:	
Sent:	Sunday, 16 January 2011 4:58 PM

Sent: Sunday, 16 January 2011 4:58 PM To: SDCCINT; Disaster Management[OSC]

Subject: FW: GOLD COAST LMDG SITREP 7 - 16 January 2011 0800 hrs

Operations State Disaster Coordination Centre (SDCC) Phone Email: Fax: (

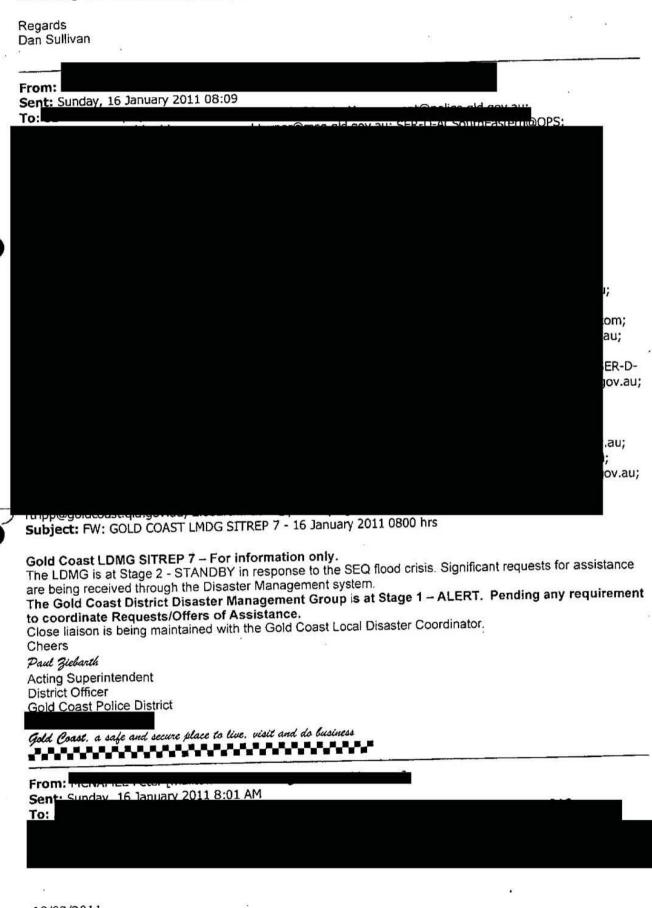
From: Anthony Holm On Behalf Of SDCC Sent: Sunday, 16 January 2011 4:53 PM To: SDCCOPS; SDCCINT Subject: FW: GOLD COAST LMDG SITREP 7 - 16 January 2011 0800 hrs

Rx at SDCC 1652 hrs.


From:	
Sent: Sunday, 16 January 2011 15:42	
Subject: RE: GOLD COAST LMDG SITREP 7 - 16 January 2011 0800 hrs	2

Paul,

The rail information contained int he SITREP is incorrect. Currently Sunday 16th January trains are running to a Xmas Day one hourly timetable. From first train Monday, all services on the Gold Coast Airport corridor will be running to a normal Monday-Friday service.



Page 3 of 4



Subject: SITREP 7 - 16 January 2011 0800 hrs Please find attached SITREP 7, which includes updates for today. If you have any questions, please give me a call. Cheers Peter McNamee

Gold Coast City Council - confidential communication

This email and any files transmitted with it are confidential and are intended solely for the use of the addressee. If you are not the intended recipient be advised that you have received this email in error and that any use, dissemination, forwarding, printing or copying of this email and any file attachments is strictly prohibited. If you have received this email in error, please immediately notify us. You must destroy the original transmission and its contents. Before opening or using attachments, check them for viruses and defects. The contents of this email and its attachments may become scrambled, truncated or altered in transmission. Please notify us of any anomalies. Our liability is limited to resupplying the email and attached files or the cost of having them resupplied.

CONFIDENTIALITY: The information contained in this

electronic mail message and any electronic files attached

to it may be confidential information, and may also be the

subject of legal professional privilege and/or public interest

immunity. If you are not the intended recipient you are

required to delete it. Any use, disclosure or copying of

this message and any attachments is unauthorised. If you

have received this electronic message in error, please

inform the sender or contact s

This footnote also confirms that this email message has

been checked for the presence of computer viruses.

Page 4 of 4

Click here to report this email as spam.

This email (which includes all attachments and linked documents) is intended for and is confidential to the addressee; it may also be subject to legal professional privilege or otherwise protected from disclosure. If the addressee is a government agency in receipt of a Right to Information Act (2009) application in relation to this email, contact must be made with Queensland Rail Ltd ACN 132 181 090 in accordance with the third party consultation process provided for in Part 3, Division 3, Section 37 of that legislation. If you are not the addressee, or if you have received this email in error, you must not use, rely upon, disclose or reproduce it (or any part of it) in any way. Please notify the sender of your receipt of it and delete it in its entirety. Neither Queensland Rail Ltd (or any of its related entities) accepts any liability for computer viruses, data corruption, delay, interference, interception, unauthorised access or amendment of this email. The views expressed in this email, unless clearly stated otherwise, are the views of the sender. They do not necessarily represent the view or policy of Queensland Rail Ltd or any of its related entities.

This correspondence is for the named persons only. It may contain confidential or

All reasonable precautions will be taken to respect the privacy of individuals in



Situation Report

To: St	ate Disaster Co-ordination Co	entre	From:	Ipswich DDC	
CC:		e i			Ť.

Date	Time	Sitrep No.
17/01/11	1200hrs	18

SITUATION OVERVIEW

Weather

(Local observations)

Bremer River at Ipswich at 9.47am 17/1/11 currently at 8.00 meters and rising -16.88 below bridge -MINOR

Brisbane River at Mt Crosby at 11.06am 17/1/11 currently at 16.41 meters and rising (4..06 meters above bridge) MODERATE

All other rivers/creeks are listed as MINOR or BELOW MINOR.

Lockyer Ck at Rifle Range Rd at 8.00am 17/1/11 - 6.85m and falling – BELOW MINOR

Brisbane R at Savages Crossing at 11.05am 17/1/11 – 14.15m and falling – 11.25 above bridge - MINOR

2. Damage assessment Overview

(Include brief Summary of effects)

Ipswich City Council:

- The council will provide accurate figures regarding damage assessment during business hours on the 17/1/11.
- QFRS and fly-over damage assessments will be completed on the 17/1/11.
- Commencement of "Impact Assessment" with key agencies in the region.
- Council's ECD representatives are consulting with local businesses to assess impact and assist with initial recovery.
- Consolidation of evacuation centres continuing

Somerset Council

- Damage assessment of the Somerset region being undertaken by SES and QFRS/Rural Fire over 8 sections of all properties, with section 8 first priority including:
 - 97 SES & civillian volunteers to Fernvale area (over 100 house)

- 20 Moreton Bay SES to Fernvale area
- > 40 Gold Coast, Scenic Rim and Ipswich SES to Lowood
- > 10 Esk SES with flood boat from Scenic Rim.
- > Rural Fire Service has 5 trucks at Fernvale and 12 trucks at Lowood.
- SES tasked to assist cleaning houses (as at 10:00 16/01/11):
 - Lowood have 29 to clean in, completed 6
 - Esk have 35 to clean, completed 20
 - > Fernvale have 125 to clean, completed 50.
- Extensive damage to number of domestic properties from Minden to Lowood, Patrick Estate, Coominya, Esk, Toogoolawah, Wivenhoe Pocket and Kilcoy. Also damage to house rural properties.

3. Media Issues

(Include brief details of any media related issues)

The following data relates to the volunteers and others assisting Ipswich with the "Clean-up Ipswich" program Monday the 17 January 2011:

DF - Total of 220 at Goodna CBD; Karalee and North Booval.

SES - Total 60 (including 30 interstate) at Goodna, Marburg, Rosewood & North Booval.

QFRS -180 staff at North Ipswich/Brassall; Moores Pocket Tivoli; Wulkaraka/Leichhardt; Goodna; Karalee and Bundamba.

Managed volunteers - On Sunday 16/1/11 there were 1100 registered volunteers working at Goodna; Bundamba; Moore's Pocket; Nth Ipswich; East Ipswich and Basin Pocket.

NO FURTHER UPDATES SINCE LAST SITREP _ AS ABOVE

Opportunistic Crime: 24 jobs reported since commencement at 1100hrs 11/01/2011

One Mile x 3; Redbank x1; Goodna x2; Leichhardt x4; Riverview x1 North Booval x2; Barellan Point x1; Ipswich x1; North Ipswich x2; Wulkuraka x1; Redbank Plains x1; Woodend x1; Booval x1; Moore's Pocket x1; Scrub Creek x1; Clarendon x1.

On the evening of 16/01/11 Detectives from Ipswich CIB charged a male adult with **2 burglary** offences (plus 5 other non-related property offences) in the flood affected areas of Leichhardt and Wulkaraka – a co-offender to the male juvenile previously charged with the same offences.

Two adults (1 male, 1 female) were charged by Ipswich police with trespass in flood affected area of Churchill on the evening of 16/1/11. No indication that these persons had intent to commit other offences.

NIL FURTHER OFFENCES OR OFFENDERS SINCE LAST SITREP AS ABOVE

REGIONAL REPORTS

4. Summary Of Past 24 Hours By DDMG / LDMG / Region

(Include brief details of operations; visits, etc)

Governor General of Australia, Ms Quentin BRYCE visited 700hrs to inspect the flood affected areas of Ipswich and Grantham.

Ipswich LDMG

- Contact person changed to Ross DRABBLE.
- The Local Disaster Coordination Centre will finish operating at 5pm on the 16/1/11 and move into the Local Disaster Recovery Centre during business hours on the 17/1/11.
- LDMG meeting 9am on the 17/1/11 nil reports stemming from this office at this time.

Somerset LDMG

- Contact person changed to Tony JACOBS
- England Creek community- resupply by SES to community
- Banks Creek Rd Community- LDMG to investigate whether England Ck community links with Banks Ck, and whether resupply is needed.
- Burtons Bridge community- resupply has been completed.
- Food, fuel & medical resupplies performed today 16/01/11 to isolated communities including:

by vehicle -

- Scrub Creek 25 x 7-day food packs (done)
- Ivory Creek 25 x 7-day food packs (done)
- Wivenhoe Pocket & Splityard Creek 49 x 5-day food packs and 15 bags of care packs (this afternoon)
- Coominya Twin Lakes Rd 10 x 5-day and 3 x 5-day packs to Main Green Swamp Rd (this afternoon)
- Northbrook Parkway Dundas 6 xd 5-day packs (this afternoon)

helicopter -

- Mt Stanley 15 x 5-day food packs and 20ltrs ULP (using Linville at at staging point) (done)
- Linville 12 x 5-day food packs and 4 slabs of water (at General Store for distribution) (done)
- Moore/Colinton district (north of D'Aguilar Hwy) 24 x 5-day food packs and 12 slabs of water (done)
- Harlin (eastern side BV Hwy) 12 x 5-day food packs, 4 slabs of water (done)

SES by boat -

- East Summerville Road 4 x 5-day food packs (including medications) (done)
- England Creek Road 25 x 5-day food packs (with baby formula and nappies) (done)

Previous resupplies on 15/01/11 to isolated communities via flood boat & helicopter include Linville, Avoca Vale, Mt Stanley and Moore.

Kilcoy

- Supervised self supply of the isolated areas of Cedarvale and Beaconsfield are underway. Small boats are ferrying residents and support services to and from, and a bus is conveying isolated persons into the IGA to re-supply. Both of those areas are no longer in need of further assistance, and the arrangement will continue until the bridges are repaired, hopefully this week.
- Community services staff visited the isolated communities of Cedarvale and Beaconsfield today and assisted with emergency payment processing.
- A helicopter food and reconnaissance flight was conducted of Kilcoy and Moore today. Food drops were conducted at Monsadale, Louisaville, Grays Road and Nth of Linville from Mt Stanley to Linville.
 NO FURTHER UPDATES SINCE LAST REPORT

5. Projected Operations For Next 24/48 Hours

(Major problems next 24/48 hours. Anticipated resource requirements, including food re-supply)

Both councils – assessment of houses and business affected by flooding for damage assessment data. Both Ipswich & Somerset Councils will be moving away from Response towards Recovery. Assessment of re-supply to isolated communities and new plans to be instigated following the assessment in the Somerset Region.

Ipswich DDC to assess the continuation of the District Disaster Co-ordination Centre at the Yamanto police complex.

Continuation of the clean-up operations in both council areas.

FACTS AND STATISTICS

6. Response

SOCIAL

Population

Deceased:	Male: Female: Total: Comment:	3 0 3 Date of Event: 11/11/2011 @ 21:24hrs Location: Date of Event: 12/01/2011 @ 2220hrs Location: Date of Event: 12/01/2011 @ 2301hrs Location: Nil further reported deaths (3.00am 17/01/11).
_jured:	Male: Female: Total: Comment:	Nil known (Department of Health collating)
Missing	Male: Female: Unknown: Total: Comment:	0 0 0 0 0 0 0 0 0 0 0 0 0 0

8. Evacuations

Evacuation Centres Activated:	5		
Numbers Registered at Centres:	207 (at 4 centres)	· · · · · · · · · · · · · · · · · · ·	

Numbers Staying in	Ipswich ~ 177 (3 locations)
Centres:	Somerset: ~ 30 (1 location)
Origin:	As at 1100hrs 17/01/11
Comment:	Close out strategies are being put in place with Centre Managers and Red Cross with a close down planned by Friday 21st January 2011, depending on appropriate housing being sourced.

9. Community Recovery Centres

Locations:	Ipswich Show grounds in coordination with evacuation centre. Bundamba TAFE, Fernvale Futures, Karalee State School (6a-10p).
Opening hours:	0900 - 1700
Numbers Utilising	Consistent flow from evacuation centres.
ntre:	Fernvale – 800 meals per day.
	Karalee – 500 houses inundated and are still supplying food and clothing. All
	sleepers have been moved to Ipswich.
Issues	Ipswich CC has a welfare distribution centre at Camira Community Centre which will be closed by Friday this week and items transferred to Lifeline.

10. Health

Public Health:	Three police officers from Goodna are being treated for floodwater related foot infections and will be absent from work, as a result, for two days. Health advice has been disseminated.
	Somerset pharmacies - Fernvale (no short-dated refrigerated medications).
	<u>Mobile Vacination Clinics</u> - Old Health have four mobile vaccination clinics to be deployed. Currently arrangements are being made to have one possibly stationed at Goodna. Further information will be made in next sitrep.
Mental Health:	Nil to report

INFRASTRUCTURE

11. Transport

(If roads, airstrips etc closed, include estimated time of opening)

Aviation:	Nil changes since previous reports
Rail:	On Monday 17 January, train services on the Ipswich/Rosewood line are

Version - 1.01a 11/01/2011	
	operating from Darra or Richlands stations to Brisbane CBD stations.
	Trains will follow a regular Monday timetable between Brisbane CBD stations and Darra.
	For alternative transport services past Darra station:
	A loop shuttle bus service will operate from Ipswich station, stopping all stations (except Goodna)
	15 mins during morning (5am to 9am) and afternoon peaks (4pm to 7pm)
	30 mins at other times.
	A loop shuttle bus service will operate from Rosewood station, stopping all stations between Ipswich and Rosewood
5 5	30 minutes all day
Road:	IPSWICH REGION – Closed Roads:
	• CHUWAR - MOUNT CROSBY ROAD 10:20 AM 17/01/2011
	Colleges Crossing in Mt Crosby is closed due to the high water levels. Allawah Road and Stumers Road is currently blocked from Mt Crosby Road due to surface damage until further notice.
	DINMORE - WARREGO HIGHWAY 10:22 AM 17/01/2011
	The Warrego Highway between Dinmore and Toowoomba has re-opened in both directions with reduced lanes and a 80 km speed limit and the Marburg Minden Range is limited to one lane in each direction with reduced speed limits.
	• KHOLO - KHOLO BRIDGE 10:22 AM 17/01/2011 - The Kholo Bridge has been closed due to a water release from Wivenhoe Dam.
	• The Ipswich Motorway is now open all the way to the Warrego Highway however the Church Street off ramp westbound access to Goodna has been blocked off, local residents and emergency services only. Expect delays.
	•
	SOMERSET REGION – Closed Roads: <u>Road Closures & Restrictions</u> (www.131940.gld.gov.au at 14:00 16/01/2011) • CROSSDALE
	 Tooloorum Rd – Toolurum Bridge closed Woodgate Rd
	 Woodgate Rd FERNVALE
	 Brisbane Valley Hwy closed up to Fernvale Wivenhoe-Somerset Road – Titmarsh Bridge, Bryden
	GREGORS CREEK
	O Gregors Creek Rd JIMNA
	 Kilcoy-Murgon Road is closed at Jimna due to a landslip. ESK
ж. — — — — — — — — — — — — — — — — — — —	 Esk-Crows Nest Rd - Taylors Bridge & Anduramba KILCOY
	 D'Aguilar Hwy – Blackbutt Range

Version - 1.01a 11/0	01/2011	
		 Kilcoy-Murgon Rd – Jimna Range closed
		 McCauleys Ln – Dickinson Bridge
		 Monsildale Rd
		 Neurum Rd
		 Sandy Creek Rd – Hubners Bridge
		o Ten Mile Road
		LOWOOD
		 Brightview Rd
		 Forest Hill-Fernvale Rd – East Lowood
		MINDEN/MARBURG
		 Strassburgs Rd – closed top end
		 Zabels Road North (Bridge damage)
		2 Construction of the second of the secon
		MOORE
		 The D'Aguilar Highway is closed at the Blackbutt Range due to a
		landslide.
		MURRUMBA
		 Esk-Kilcoy Rd – at Murrumba
	· .	REDBANK CREEK
		 Esk Hampton Road is closed due to a roadslip at the top of the
		range.
	1	 Esk-Hampton Road is closed at Redbank Creek crossing number
		3 due to extensive bridge and pavement damage (2.5k's Hampton
		side of O'Grady Rd)
		SOMERSET
		 Esk-Kilcoy Road – at Shaws Gully (1km north spit) & Myers Gully
		(near Nofz Lane)
		SPLIT YARD CREEK
		 Wivenhoe-Somerset Road is closed to all traffic at Split Yard
		Creek
2		TOOGOOLAWAH
	a	 Ivory Creek Road (approx 6km north)
2		
Marine:		Moggill Ferry out
Other:		Wivenhoe Dam releases will be reduced on Wednesday which may enable the
)		bridge on the Brisbane Valley Highway at Fernvale to reopen.
		n an

12. Structures

	Estimate: 768 Urban streets impacted as well as Rosewood, Marburg, Thagoona, resulting in approx 10,000 properties affected.
14	Ipswich CC current estimate is that there are 7041 houses impacted by flood waters. There are no houses in Ipswich currently inundated.
Homes and Streets:	 Somerset Damage assessment of the Somerset region being undertaken by SES and QFRS/Rural Fire over 8 sections of all properties, with section 8 first priority including: 97 SES civillian volunteers to Fernvale area (over 100 house) 20 Moreton Bay SES to Fernvale area 40 Gold Coast, Scenic Rim and Ipswich SES to Lowood 10 Esk SES with flood boat from Scenic Rim. Rural Fire Service has 5 trucks at Fernvale and 12 trucks at Lowood. SES tasked to assist cleaning houses (as at 10:00 16/01/11);

version - 1.01a 11/01/201		
	 Lowood have 29 to clean in, completed 6 Esk have 35 to clean, completed 20 Fernvale have 125 to clean, completed 50. Fernvale - 230 homes flood damaged - 30 left to be cle`aned out. Many are not occupiable, needing to be assessed by builders/electricians etc Lowood - 23 flood damaged, including Patrick Estate Clarendon/Tarampa areas- to be assessed in the future. 	
	NO FURTHER UPDATES SINCE LAST REPORT	
Council:	 Moderate flooding through Esk council office with damage to carpets, furniture and other items Major damage to the Esk Library and Arts Centre with majority books destroyed. NO FURTHER UPDATES SINCE LAST REPORT 	
Courses and Office at		
Government Offices:	To be fully assessed when flood waters recede. NO FURTHER UPDATES SINCE LAST REPORT	
Schools:	School holidays at present.	
Hospitals:	Ipswich Hospital operational. Esk Hospital operational.	
Dams:	Wivenhoe and Somerset dams – no reported damage to these dams. A large section of the car park at Atkinson's Crossing viewing area has been washed away, along with safety barriers, internal roadways, damaged, and the water supply severed. NO FURTHER UPDATES SINCE LAST REPORT	

13. Services

	it, include estimated time of reconnection)
Telephone Network:	Ipswich
	Telstra building, safety category has been down graded to Amber Zone, which allows staff to work. Air condition units have been replaced. There has been no
	disruption.
	Somerset
	Lowood: Phone/internet/VOIP services returned to at 1230hrs 16/1/11.
	 Voices services from the Jimna exchange are down (suspected
(*)	transmission fault, however Telstra not able to reach due to 'Red Zone no go status')
3	 Mains power has been restored to all exchanges except for Moore and Mi
	Stanley which are running on generators.
	NO FURTHER UPDATES SINCE LAST REPORT
Mobile Telephone	Telstra reports in greater detail current mobile base stations experiencing
Network:	issues (that may affect surrounding areas):
	Mt Stradbroke (no service due to power outage)
	Lowood (no service due to power outage)
	Ironbark (GSM mobile coverage only)
	 Telstra technicians were escorted by emergency services to the Mt Stradbrooke from 7am this morning for repairs.
	 Vodafone reports are no significant site outages (as at 17:30 14/01/2011)
	however local issues may still be present.
	 Optus has no listings of mobile network outages/issues within the
	Somerset region (as at 11:00 15/01/2011) however local issues may still b

.

Version - 1.01a 11/01/2011

.

.

. 1

Version - 1.01a 11/01/201	
	present. NO FURTHER UPDATES SINCE LAST REPORT
Radio (2-way):	QPS radio working okay
Broadcast Radio / TV:	Nil issues.
Power	
(If power out, include e	estimated time of reconnection)
Mains power:	At 1:00am on 17/01/2011 Energex advise customers currently affected:
	Brisbane Valley 771.
*	Ipswich & Surroundings Areas:- 2584
	Lowood – Mains supplied with no issues to township at present. Fernvale –The issue with Fernvale is the MAIN power line from Split yard is down across the river and with the river overflowing Energex have been unable to repair. Possibly a week to repair at this stage maybe more. Tarampa – POWER ON Coominya – POWER ON Patrick Estate – NO POWER Kilcoy
	Generator power was activated in Moore township at about 1800hrs, bringing power to around 2/3 of the township.
an e s	 Power has been restored across Kilcoy area, with only isolated areas without power, and more areas coming online daily. Some areas do not have phone, but they seem to have satellite internet and are still communicating.
	Electrical Infrastructure
	 Powerlink is onsite repairing three damaged 275,000 volt transmission towers (2 at Moore, 1 at Mount England-Splityard Creek) The transmission lines supply suburbs of greater Brisbane (from Tarong Power Stations to the South Pine distributor) and are still operational. Approximately 20 ENERGEX crews and contractors are continuing work in the area on repairs to the network where access to sites is available. The main 11kV line from Wivenhoe substation to Fernvale has been damaged at the river and is currently in accessible for repair work. However supply cannot be reconnected to premises which have suffered water damage until the customer's electrical contractor has tested and cleared the premise for re-connection.
· · · · · · · · · · · · · · · · · · ·	NO FURTHER UPDATES SINCE LAST REPORT
Auxiliary power:	Fernvale township has - 2 x 11kV trailer generators + 2 smaller generators for Woolworths (1 x trailer generator stopped at 2.30am 16/1/11) Aspera St, Fernvale, Still awaiting repair as of 2.30pm 16/01/11.
	NO FURTHER UPDATES SINCE LAST REPORT
Public Transport	
	See section 11 for details of Rail Services.
Nater	
	Advice from Chief Medical Officer, Queensland to boil water if suspected to be contaminated. QUU monitoring their assets – no issues at the moment with water supply – visual inspections of assets once water recedes.

N.	
Version - 1.01a 11/01/2011	
2	Somerset
	 Fernvale – Networked water supply being restored.
	 Kilcoy – Power outage. Low supply.
	 Lowood – Temp Diesel Lowood River Pump Station operating at 140L/s to Lowood Res.
	 Minden - Supply disrupted. Possible water quality issues.
1	 Tarampa - Supply disrupted.
	 Esk/Toogoolawah – Some supply disruptions. Plant operating at limited
	capacity.
	 Linville – Power restored. Water being supplied to reservoir.
	 A Boil Alert was re- issued 15/01/11 as a precaution for Minden, Fernvale, Lowood, Brightview, Coolana, Helenvale Estate, Tarampa, Vernor and
	surrounding areas on town supply.
	Bottled water collection points:
	Fernvale Futures Complex and Information Centre Minden State Calculation
	> Minden State School,
	Somerset Water Infrastructure:
	 The 2 submersible pumps used at Lowood Water Treatment Plant were destroyed on 11/01/11, with the backup above-ground pump currently under water and not operational
	 Temporary bulk-water pump was brought online at 5am 15/01/11 to supply Lowood WTP, with the plant supplying treated water to the western side from approx 12:00 15/01/11
	 QUU advised mains supply water to Fernvale, Lowood & Minden were being scoured (as at 4:20pm 15/01/11) and would have clean water by the evening of 15/01/11.
	 A 50m section of the water distribution network between Lowood and Tarampa has been damaged, with no ETR, however as this is a loop main all residences at Tarampa should now have water.
	NO FURTHER UPDATES SINCE LAST REPORT
Sewerage	
	Nil problems with sewerage at Ipswich.
	The 2 submersible pumps used at Lowood Water Treatment Plant were
	destroyed on 11/01/11, with the backup above-ground pump currently under
\square	water and not operational
	NO FURTHER UPDATES SINCE LAST REPORT

ECONOMIC

(

14. INDUSTRY

Sector:	Ipswich – 271 businesses affected. Operating levels unknown. Somerset – exact numbers to be sourced.			
	 Most shops/outlets have limited to no regular delivery of supplies from major distributors (due to closure of distribution warehouses or limited access to heavy vehicles from warehouse to site) NO FURTHER UPDATES SINCE LAST REPORT 			
Sector:	Fuel Updated BP fuel supply in Ipswich as at 9.30 am 16/1/11: Blacksoil			
•3	Diesel 12,00 litres E10 17,000 litres Ultimate 11,000 litres			

Version - 1.01a 11/01/201	1
	Silkstone received a delivery last night
	Diesel 10,550 litres
	unleaded 25,700 litres
20 C	Eastern Heights received a delivery this morning and has plenty of fuel
	Yamanto
	Diesel 8,000 litres
	E10 10,000 litres
	Kilcoy
	BP service station is at the 3000 litre fuel cap and is now only serving emergency vehicles. United is at 9200 litres of premium, and has already hit the cap of 3000 for unleaded. One tank is holding 7,000 unleaded but the pump is broken, and they are endeavouring to have it repaired. Both service stations are rationed to \$40 per customer.
	BP Lowood – 1500ltrs ULP, received delivery Friday 14/01/11 Shell Esk – 4000ltrs ULP, no diesel, may get delivery next Tuesday 18/01/11 Shell Fernvale - \$30 limit on fuels (except SES & emergency services), expected supply to last until anticipated resupply tomorrow night 17/01/11
	Toogoolawah Roadhouse – 5000ltrs Diesel, 9000ltrs ULP, received delivery yesterday 15/01/11
	Somerset Dam Gen Store – 1600lts ULP, 4600ltrs PULP. NO FURTHER UPDATES SINCE LAST REPORT
Finance:	NO FURTHER UPDATES SINCE LAST REPORT

ENVIRONMENT

15. Environmental Impact

<u>Ipswich</u> EHO's are in the field identifying environmental issues as well as assessing inundated businesses. <u>Somerset</u>

Extensive damage to the environment has occurred, will not be able to fully assess until the water level subside.

NO FURTHER UPDATES SINCE LAST REPORT

LOCAL ARRANGEMENTS

TOWN (for Premiers Report)

Houses still inundated	Yards still inundated	Houses evacuated	People evacuated	Houses affected	Businesses affected	Towns cut off (isolated)
Nil at 15/01/11 (Council Modeling)	Less than 50 (Council Estimate)	760 estimated from Councils	890 (as of 1100hrs 14/01/11 ICC)	2400 at peak (Council modeling)	300 plus (lpswich CBD 116 Goodna CBD 155)	0 (as at .16/01/11)

NB: Not included in these figures - 262 premises (business and residential) in Brisbane Tce Goodna and 68 premises (business and residential) in Woogaroo St Goodna.

* these figures are daily total (not cumulative).

÷

16. Updates to District/Local Contacts

Changes to Contacts:	Ipswich City Council have now established a central email group: RecoveryGroup@ipswich.gld.gov.au.
	Somerset has provided a new email address of:

Author:	Date:	Time:	Sign off:	Date:	Time: 1200
Inspector PRESTON	17/1/11	1200	Supt G Pitman	17/1/11	
Signature			Signature		



Situation Report

To:	State Disaster Co-ordination Centre	From:	Ipswich DDC	
CC:				÷

Date	Time	Sitrep No.
17/01/11	1600hrs	19

SITUATION OVERVIEW

Weather

(Local observations)

Bremer River at Ipswich at 3.23pm 17/1/11 currently at 7.95 meters and falling -16.93 below bridge -MINOR

Brisbane River at Mt Crosby at 4.26pam 17/1/11 currently at 16.27 meters and steady (3.92 meters above bridge) MODERATE

Brisbane R at Savages Crossing at 4.28pm 17/1/11 - 13.89m and falling - 10.99 above bridge - MINOR

Forecast for Monday (issued at 4.45am Monday 17/1/11)

Mostly fine. Chance of a shower. Light to moderate NE winds.

Tuesday Showers, thunderstorm. Max 34 Wednesday Showers, thunderstorm Max 30 Thursday Showers, possible thunderstorm Max 28 Friday Fine Max 28 Unday Fine Max 28 Unday Fine Max 28 Onday Fine Max 28

2. Damage assessment Overview

(Include brief Summary of effects)

Ipswich City Council:

 The council will provide accurate figures regarding damage assessment during business hours on the 17/1/11. Ipswich CC advise 7221 buildings, 114 miscellaneous, 501 pools, 4504 sheds affected. QFRS advise approx 1000 houses inundated.

Ipswich City Council	Partially Flooded	Complete Inundation	Total Affected
Housing			
Business			

QFRS Rapid response group sent out crews to assess areas, will have information available to Council.

Somerset Council

- Strike Teams x 3 deployed to Fernvale and Lowood
 - 1 team to Fernvale and 2 teams to Lowood today.
 - > 23 appliances and 68 fire fighters.
 - > 6 x RFS volunteers in Fernvale IMT.
- Information provided by crews to date:
 - Fernvale 200 plus homes clean out/wash out approximately 30 left
 - Esk town 25 clean out/wash out nil left requiring any review
 - > (this includes Francis Terrace)
 - > Esk outskirts 200 plus nil further review advised
 - > Toogoolawah 12 clean out/wash out nil further review advised
 - Lowood 30 clean out/wash out approx 5 remain (Covers Patrick Estate, Prenzlau, Brightview and Mt Tarampa)
- Kilcoy Report from QFRS Kilcoy the entire town and outskirts are OK. Very little flood inundation recorded. 2 x bridges knocked out. Clean out of primary school. Crews drafted water from Old Aged home to prevent water entering. No further requests for assistance have been passed to QFRS in this area. Extensive damage to number of domestic properties from Minden to Lowood, Patrick Estate, Coominya, Esk, Toogoolawah, Wivenhoe Pocket and Kilcoy. Also damage to house rural properties.
- A strike team of 6 persons from DERM will be attending Fervale with 4 light attack appliances and 2 Tractors. They will be utilised for accessing bushland to properties still cut off.
- 2 x strike teams of 5 appliances each. 1 to Fernvale and 1 to Lowood to continue clean out/wash out and community presence.
- 8 x Rural Volunteer brigades have been supplying clean out/wash out in Esk area.
- Wivenhoe Pocket RFB advised 400 persons in the area requesting food drop and water. This has been
 passed to LDMG. It has been advised that the area is accessible and people are able to make access to
 collect supplies. Nil further required QFRS.
- Wivenhoe Pocket RFB advises 50 houses hosed and cleaned nil further requests for assistance received. Nil RDA has been done in the area.
- Coominya RFB advises they have been assisting with 3 x house wash outs today and they will continue tomorrow. They are working closely with Lowood QFRS crews.
- Biarra RFB advises nil RDA carried out in their area. Infrastructure damage only. They have concern for 2 properties – 1890 Esk Crowsnest Rd and 1780 Crowsnest Rd. These owners are elderly with a disabled person at one of the properties. This was handed to LDMG at 1725 16.1.11.
- Inspected 226 Patrick Estates Rd following report from Ipswich DDC that an Army helicopter came across persons in need of assistance. Lowood QFRS strike teams in area attended to review and confirm nil issues on site.

3. Media Issues

(Include brief details of any media related issues)

The following data relates to the volunteers and others assisting Ipswich with the "Clean-up Ipswich" program for Monday the 17 January 2011:

ADF – Total of 220 at Goodna CBD; Karalee and North Booval.

SES - Total 60 (including 30 interstate) at Goodna, Marburg, Rosewood & North Booval.

QFRS -180 staff at North Ipswich/Brassall; Moores Pocket Tivoli; Wulkaraka/Leichhardt; Goodna; Karalee and Bundamba.

Managed volunteers - On Sunday 16/1/11 there were 1100 registered volunteers working at Goodna; Bundamba; Moore's Pocket; Nth Ipswich; East Ipswich and Basin Pocket.

Ipswich CC advise 750 volunteers 17/01/11.

Opportunistic Crime: 24 jobs reported since commencement at 1100hrs 11/01/2011

One Mile x 3; Redbank x1; Goodna x2; Leichhardt x4; Riverview x1 North Booval x2; Barellan Point x1; Ipswich x1; North Ipswich x2; Wulkuraka x1; Redbank Plains x1; Woodend x1; Booval x1; Moore's Pocket x1; Scrub Creek x1; Clarendon x1.

On the evening of 16/01/11 Detectives from Ipswich CIB charged a male adult with **2 burglary** offences (plus 5 other non-related property offences) in the flood affected areas of Leichhardt and Wulkaraka – a co-offender to the male juvenile previously charged with the same offences.

Two adults (1 male, 1 female) were charged by Ipswich police with trespass in flood affected area of Churchill on the evening of 16/1/11. No indication that these persons had intent to commit other offences.

REGIONAL REPORTS

Summary Of Past 24 Hours By DDMG / LDMG / Region

unclude brief details of operations; visits, etc)

IPSWICH

- Governor General of Australia, Ms Quentin BRYCE visited 0700hrs to inspect the flood affected areas of Ipswich and Grantham.
- Monitoring of Evacuation Centre's and daily resupply of required resources continuing as well as handling/ identifying issues with evacuation centre's.
- Rapid Assessment being undertaken by QFRS.
- Ipswich Event map has been completed and as is available showing the event's impact as ay 13 January 2010.
- DDCC activated
- LDMG at Stand Up status
- Initial Aerial Mapping of Ipswich has been undertaken and is available at nearmap.com.
- Evacuation centres have been visited by Federal and State representatives over the last couple of days.

MERSET

- Somerset LDMG continue to monitor and respond to issues as they occur, whilst planning for upcoming operations
- The LDMG is continuing to plan for the recovery phase, with restoration already underway to critical infrastructure were access can be gained.
- Resupply of outlying and isolated properties is ongoing. The Somerset SES have been
 responding to requests for assistance from residence.

5. Projected Operations For Next 24/48 Hours

(Major problems next 24/48 hours. Anticipated resource requirements, including food re-supply)

SOMERSET

- Rapid damage assessments, road checks and cleaning being performed by QFRS & SES
- Public health issues regarding town sewerage being discharged into the Brisbane River until the STP's are brough back online at Fernvale, Esk and Lowood
- Food resupply, staffing/organisation, welfare management and security at the Esk and Lowood Evacuation centres being addressed via RFA's to the DDC
- RFA to the DDC for 600 man hours of work required to check all bridges, culverts, slope stability, pavement issues and all shire roads.
- LDC and the IMT will continue with the prioritising and coordination of areas and residence in

relation to resupply

· Continue planning and execution of recovery operations.

IPSWICH

- · QFRS Rapid Assessment and Fly Over assessment to be finalised
- Consolidation of Evacuation Centres continuing to occur
- · Commenceent of Impact Assessment with key agencies in the region
- Clean Up Ipswich program well underway with resources from Council, EMQ, ADF and volunteers.
- EHO's are in the field identifying environmental issues as well as assessing inundated businesses.
- Vector control and septic tank programs commencing.

Rotary Wing Services may still be required within the Somerset LDMG area to assist with the extraction of isolated persons from areas surrounding Wivonhoe and Somerset.

FACTS AND STATISTICS

6. Response

SES Tasks:	Received:	Completed:
SES Numbers		
Local:		
Deployed:	, · · · ·	
Staff Deployed	100 2000 U 1000	
EMQ:	28	
QFRS:		an a standard a stand and a stand a stand and a stand a
QAS:		
Resources Available:		
Problems Encountered:		
General Comments:		

SOCIAL

7. Population

Deceased:	Male:	3	
	Female:	0	
	Total:	3	
	Comment:		
		Date of Event: 11/11/2011 @ 21:24hrs	
		Location:	22
		Date of Event: 12/01/2011 @ 2220hrs	
		Location:	

		Date of Event: 12/01/2011 @ 2301hrs Location: Nil further reported deaths (3.00am 17/01/11).
Injured:	Male: Female: Total: Comment:	Nil known (Department of Health collating)
Missing:	Male: Female: Unknown: Total: Comment:	0 0 0 0 0 outstanding jobs. 37 jobs have been referred to the Ipswich District since the commencement of the Ipswich DDC. <u>All</u> investigations have been carried out by staff from Ipswich CIB. No further missing persons jobs (3:00am 17/01/11)

Evacuations

Evacuation Centres Activated:	4
Numbers Registered at Centres:	206 (at 4 centres)
	Ipswich ~ 176 (3 locations)
Numbers Staying in Centres:	Ipswich Show Grounds – 46 Karalee – Day Site only Shiloh Church Goodna – Day Site only Riverview Neighborhood House (15 sleeping & feeding approximately 400 lunch & 150 dinner)
-7	Somerset: ~ 30 (1 location)
Ĭ	Lowood SHS
Origin:	As at 1500hrs 17/01/11
Comment:	Close out strategies are being put in place with Centre Managers and Red Cross with a close down planned by Friday 21st January 2011, depending on appropriate housing being sourced (Management & Security of site being considered) Ipswich also have a welfare distribution centre at Camira Community Centre which will be closed by Friday

9. Community Recovery Centres

Locations:	Ipswich Show grounds in coordination with evacuation centre. Bundamba TAFE, Fernvale Futures, Karalee State School (6a-10p).	
Opening hours:	0900 - 1700	
Numbers Utilising	Consistent flow from evacuation centres.	
Centre:	Fernvale – 800 meals per day.	*

	Karalee – 500 houses inundated and are still supplying food and clothing. All
	sleepers have been moved to Ipswich.
Issues	Ipswich CC has a welfare distribution centre at Camira Community Centre which will be closed by Friday this week and items transferred to Lifeline.

10. Health

.

Public Health:	Three police officers from Goodna are being treated for floodwater related foot infections and will be absent from work, as a result, for two days. Health advice has been disseminated.
	Somerset pharmacies - Fernvale (no short-dated refrigerated medications).
	Mobile Vaccination Clinics - Qld Health have four mobile vaccination clinics to be deployed. Currently arrangements are being made to have one possibly stationed at Goodna. Further information will be made in next sitrep.
Mental Health:	Nil to report

INFRASTRUCTURE

11. Transport *(If roads, airstrips etc closed, include estimated time of opening)*

Aviation:	Nil changes since previous reports
Rail:	Ipswich Rail Line is closed, due to Goodna Station repairs and location boxes restorations, buses will continue to run between Rosewood and Darra
	Train services on the Ipswich/Rosewood line are operating from Darra or Richlands stations to Brisbane CBD stations.
	Trains will follow a regular Monday timetable between Brisbane CBD stations and Darra.
	For alternative transport services past Darra station:
	A loop shuttle bus service will operate from Ipswich station, stopping all stations (except Goodna)
	15 mins during morning (5am to 9am) and afternoon peaks (4pm to 7pm)
	30 mins at other times.
	A loop shuttle bus service will operate from Rosewood station, stopping all stations between Ipswich and Rosewood
	30 minutes all day
Road:	IPSWICH REGION – Closed Roads:

Version - 1.01a 11/01/2011	
Land and y that it is a more standing of the s	• CHUWAR - MOUNT CROSBY ROAD 10:20 AM 17/01/2011
	Colleges Crossing in Mt Crosby is closed due to the high water levels. Allawah Road and Stumers Road is currently blocked from Mt Crosby Road due to surface damage until further notice.
	DINMORE - WARREGO HIGHWAY 10:22 AM 17/01/2011
	The Warrego Highway between Dinmore and Toowoomba has re-opened in both directions with reduced lanes and a 80 km speed limit and the Marburg Minden Range is limited to one lane in each direction with reduced speed limits.
4 	KHOLO - KHOLO BRIDGE 10:22 AM 17/01/2011 - The Kholo Bridge has been closed due to a water release from Wivenhoe Dam.
	Mt Crosby Weir
	• The Ipswich Motorway is now open all the way to the Warrego Highway however the Church Street off ramp westbound access to Goodna has been blocked off, local residents and emergency services only. Expect delays.
	King Edward Parade – may open late Thursday
, · · ·	Marsden Parade, Ipswich – May open late Thursday
	Road Closures & Restrictions (131940.gld.gov.au & SRC as at 08:30 17/01/2011)
	CROSSDALE O Tooloorum Rd – Toolurum Bridge closed O Woodgate Rd
D	 FERNVALE Brisbane Valley Hwy closed between Wivenhoe-Somerset & south of the Brisbane River bridge Wivenhoe-Somerset Road – Titmarsh Bridge, Bryden
	GREGORS CREEK o Gregors Creek Rd at Alf. Williams bridge: (5k from BV Hwy)
	JIMNA o Kilcoy-Murgon Road is closed at Jimna due to a landslip.
	ESK Esk-Crows Nest Rd - Taylors Bridge & Anduramba
	KILCOY O D'Aguilar Hwy – Blackbutt Range section (extensive damaged, closed until further notice) O McCauleys Ln – Jenkinsons Bridge
	 Monsildale Rd Neurum Rd – from Westvale Rd to quarry Sandy Creek Rd – Hubners Bridge
	 Ten Mile Road LOWOOD Brightview Rd Forest Hill-Fernvale Rd – East of Lowood
	MINDEN/MARBURG o Strasburgs Rd – closed at top end

Version - 1.01a 11/01/2011 Zabels Road North (bridge damaged near Rienke Rd) **MURRUMBA** . Esk-Kilcoy Rd – at Murrumba **REDBANK CREEK** Esk Hampton Road is closed due to a roadslip at the top of the range. Esk-Hampton Road is closed at Redbank Creek crossing number 0 3 due to extensive bridge and pavement damage (2.5k's Hampton side of O'Grady Rd) beyond Esk Forrest Road SOMERSET . o Esk-Kilcoy Road - at Shaws Gully (1km north spit) & Miers Gully (near Nofz Lane) closed from spit to Brockhurst: SPLIT YARD CREEK . o Wivenhoe-Somerset Road at Split Yard Creek TOOGOOLAWAH . o lvory Creek Road (approx 6km north) Marine: Moggill Ferry out Wivenhoe Dam releases will be reduced on Wednesday which may enable the Other: bridge on the Brisbane Valley Highway at Fernvale to reopen.

12. Structures

mes and Streets:	 Estimate: 766 Urban streets impacted as well as Rosewood, Marburg, Thagoona, resulting in approx 10,000 properties affected. Ipswich CC current estimate is that there are 7221 houses impacted by flood waters. There are no houses in Ipswich currently inundated. QFRS have advised 1,000 houses had water in livable areas. Somerset Damage assessment of the Somerset region being undertaken by SES and QFRS/Rural Fire over 8 sections of all properties, with section 8 first priority including: 97 SES civillian volunteers to Fernvale area (over 100 house) 20 Moreton Bay SES to Fernvale area 40 Gold Coast, Scenic Rim and Ipswich SES to Lowood 10 Esk SES with flood boat from Scenic Rim. Rural Fire Service has 5 trucks at Fernvale and 12 trucks at Lowood. SES tasked to assist cleaning houses (as at 10:00 16/01/11): > Lowood have 29 to clean in, completed 6 > Esk have 35 to clean, completed 50. Fernvale have 125 to clean, completed 50. Fernvale - 230 homes flood damaged - 30 left to be cleaned out. Many are not occupiable, needing to be assessed by builders/electricians etc Lowood - 23 flood damaged, including Patrick Estate Clarendon/Tarampa areas— to be assessed in the future.
Council:	 Moderate flooding through Esk council office with damage to carpets, furniture and other items Major damage to the Esk Library and Arts Centre with majority books destroyed.
Government Offices:	To be fully assessed when flood waters recede.
Schools:	School holidays at present.

Hospitals:	Ipswich Hospital operational.
	Esk Hospital operational. Wivenhoe and Somerset dams – no reported damage to these dams.
	A large section of the car park at Atkinson's Crossing viewing area has been washed away, along with safety barriers, internal roadways, damaged, and the water supply severed.
Dams:	The combined flood event volume in Somerset and Wivenhoe Dams is estimated to be in excess of 2.6 million megalitres. 6:00 am Somerset 100.8% 6:00 am Wivenhoe 123.8%
	SEQ Water is planning to initiate a closing sequence this afternoon, with final closure Wednesday morning.

13. Services

Télephone Network:	 Ipswich Telstra building, safety category has been down graded to Amber Zone, which allows staff to work. Air condition units have been replaced. There has been not disruption. Somerset Lowood: Phone/internet/VOIP services returned to at 1230hrs 16/1/11. Voices services from the Jimna exchange are down (suspected)
	 transmission fault, however Telstra not able to reach due to 'Red Zone no go status') Mains power has been restored to all exchanges except for Moore and Mi Stanley and Minden which are running on generators. Voice services to Lowood & Minden were restored approx 1pm 16/01/17 (Lowood's primary fibre optic transmission link is broken approx 1.5k south, and the backup link via the Minden exchange failed when the exchange battery backup was depleted as mains power still is not available. Telstra technicians installed backup generator to restore services to both Minden & Lowood)
Mobile Telephone Network:	 Telstra reports in greater detail current mobile base stations experiencing issues (that may affect surrounding areas): Mt Stradbroke (no service due to power outage) Lowood (no service due to power outage) Ironbark (GSM mobile coverage only) Telstra technicians were escorted by emergency services to the Mt Stradbrooke from 7am this morning for repairs. Vodafone reports are no significant site outages (as at 17:30 14/01/2011) however local issues may still be present. Optus has no listings of mobile network outages/issues within the Somerse region (as at 11:00 15/01/2011) however local issues may still be present. Vodafone reports are no significant site outages (as at 17:30 14/01/2011 - vodafone reports are no significant site outages (as at 17:30 14/01/2011 - vodafone.com.au) however local issues may still be present.
Radio (2-way):	QPS radio working okay

,

 At 1:00am on 17/01/2011 Energex advise customers currently affected: Brisbane Valley 800. Ipswich & Surroundings Areas:- 3236 Ipswich CC advise approx 1900 customers affected in Ipswich & Surroundings Areas. Lowood – Mains supplied with no issues to township at present. Fernvale – The issue with Fernvale is the MAIN power line from Split yard is dow across the river and with the river overflowing Energex have been unable to repair. Possibly a week to repair at this stage maybe more. Tarampa – POWER ON Coominya – POWER ON Patrick Estate – NO POWER Kilcoy Generator power was activated in Moore township at about 1800hrs, bringing power to around 2/3 of the township. Power has been restored across Kilcoy area, with only isolated areas without power, and more areas coming online daily. Some areas do not have phone, but they seem to have satellite internet and are still communicating.
 Ipswich & Surroundings Areas:- 3236 Ipswich CC advise approx 1900 customers affected in Ipswich & Surroundings Areas. Lowood – Mains supplied with no issues to township at present. Fernvale –The issue with Fernvale is the MAIN power line from Split yard is dow across the river and with the river overflowing Energex have been unable to repair. Possibly a week to repair at this stage maybe more. Tarampa – POWER ON Coominya – POWER ON Patrick Estate – NO POWER Kilcoy Generator power was activated in Moore township at about 1800hrs, bringing power to around 2/3 of the township. Power has been restored across Kilcoy area, with only isolated areas without power, and more areas coming online daily. Some areas do not have phone, but they seem to have satellite internet and are still
 Ipswich CC advise approx 1900 customers affected in Ipswich & Surroundings Areas. Lowood – Mains supplied with no issues to township at present. Fernvale –The issue with Fernvale is the MAIN power line from Split yard is dow across the river and with the river overflowing Energex have been unable to repair. Possibly a week to repair at this stage maybe more. Tarampa – POWER ON Coominya – POWER ON Patrick Estate – NO POWER Kilcoy Generator power was activated in Moore township at about 1800hrs, bringing power to around 2/3 of the township. Power has been restored across Kilcoy area, with only isolated areas without power, and more areas coming online daily. Some areas do not have phone, but they seem to have satellite internet and are still
 Areas. Lowood – Mains supplied with no issues to township at present. Fernvale –The issue with Fernvale is the MAIN power line from Split yard is dow across the river and with the river overflowing Energex have been unable to repair. Possibly a week to repair at this stage maybe more. Tarampa – POWER ON Coominya – POWER ON Patrick Estate – NO POWER Kilcoy Generator power was activated in Moore township at about 1800hrs, bringing power to around 2/3 of the township. Power has been restored across Kilcoy area, with only isolated areas without power, and more areas coming online daily. Some areas do not have phone, but they seem to have satellite internet and are still
 Fernvale –The issue with Fernvale is the MAIN power line from Split yard is down across the river and with the river overflowing Energex have been unable to repair. Possibly a week to repair at this stage maybe more. Tarampa – POWER ON Coominya – POWER ON Patrick Estate – NO POWER Kilcoy Generator power was activated in Moore township at about 1800hrs, bringing power to around 2/3 of the township. Power has been restored across Kilcoy area, with only isolated areas without power, and more areas coming online daily. Some areas do not have phone, but they seem to have satellite internet and are still
 Patrick Estate - NO POWER Kilcoy Generator power was activated in Moore township at about 1800hrs, bringing power to around 2/3 of the township. Power has been restored across Kilcoy area, with only isolated areas without power, and more areas coming online daily. Some areas do not have phone, but they seem to have satellite internet and are still
 Generator power was activated in Moore township at about 1800hrs, bringing power to around 2/3 of the township. Power has been restored across Kilcoy area, with only isolated areas without power, and more areas coming online daily. Some areas do not have phone, but they seem to have satellite internet and are still
 Power has been restored across Kilcoy area, with only isolated areas without power, and more areas coming online daily. Some areas do not have phone, but they seem to have satellite internet and are still
Electrical Infrastructure
 Powerlink is onsite repairing three damaged 275,000 volt transmission towers (2 at Moore, 1 at Mount England-Splityard Creek). Moore is currently supported by 1x 300KVA generator; Fernvale currently supported 2x 200KVA generators; and, Linville currently supported by 2x 100KVA
 generators. The transmission lines supply suburbs of greater Brisbane (from Tarong Power Stations to the South Pine distributor) and are still operational. Approximately 20 ENERGEX crews and contractors are continuing work the area on repairs to the network where access to sites is available. The main 11kV line from Wivenhoe substation to Fernvale has been damaged at the river and is currently in accessible for repair work. However supply cannot be reconnected to premises which have suffered water damage until the customer's electrical contractor has tested and cleared the premise for re-connection.
Energex currently assessing the safety of switching power back on to unaffected areas. Issues raised around timing of power return to unaffecte areas. 140 Crews currently in the Western region.
Customers currently affected in Ipswich & Surroundings Areas is approximately 1,900
Priority for Polar Ice Factory at Lobb Street, Churchill to get power.
Fernvale township has - 2 x 11kV trailer generators + 2 smaller generators for
Woolworths (1 x trailer generator stopped at 2.30am 16/1/11) Aspera St, Fernvale. Still awaiting repair as of 2.30pm 16/01/11.

.

.

.

1

Public Transport	
	See section 11 for details of Rail Services.
Water	
	 Advice from Chief Medical Officer, Queensland to boil water if suspected to be contaminated. QUU monitoring their assets – no issues at the moment with water supply – visual inspections of assets once water recedes. Somerset Fernvale – Networked water supply being restored. Kilcoy – Power outage. Low supply. Lowood – Temp Diesel Lowood River Pump Station operating at 140L/s to Lowood Res. Minden - Supply disrupted. Possible water quality issues. Tarampa - Supply disrupted. Esk/Toogoolawah – Some supply disruptions. Plant operating at limited capacity. Linville – Power restored. Water being supplied to reservoir. A Boil Alert was re- issued 15/01/11 as a precaution for Minden, Fernvale, Lowood, Brightview, Coolana, Helenvale Estate, Tarampa, Vernor and surrounding areas on town supply. Bottled water collection points: > Fernvale Futures Complex and Information Centre > Minden State School, Somerset Water Infrastructure: The 2 submersible pumps used at Lowood Water Treatment Plant were destroyed on 11/01/11, with the backup above-ground pump currently under water and not operational Temporary bulk-water pump was brought online at 5am 15/01/11 to supply Lowood WTP, with the plant supplying treated water to the western side from approx 12:00 15/01/11 QUU advised mains supply water to Fernvale, Lowood & Minden were being scoured (as at 4:20pm 15/01/11) and would have clean water by the evening of 15/01/11. A 50m section of the water distribution network between Lowood and Tarampa has been damaged, with no ETR, however as this is a loop main all residences at Tarampa should now have water.
Sewerage	Nil problems with sewerage at Inswich
	Nil problems with sewerage at Ipswich. The 2 submersible pumps used at Lowood Water Treatment Plant were destroyed on 11/01/11, with the backup above-ground pump currently under water and not operational

ECONOMIC

14. INDUSTRY